

Next Major Public Water Supply Source for Perth (post 1992)

Environmental Review and Management Programme Stage 1: Evaluation of Alternatives

Supporting Document

Flora and Vegetation of Four Alternative Water Resource Development Sites in the Northern Jarrah Forest, Western Australia

> Havel Land Consultants April 1987

ISBN 0 7309 1732 0

THE LIBRARY DEPARTMENT OF CONSERVATION & LAND MANAGEMENT WESTERN AUSTRALIA



WATER RESOURCES DIRECTORATE Water Resources Planning Branch

Next Major Public Water Supply Source for Perth (post 1992)

Environmental Review and Management Programme Stage 1: Evaluation of Alternatives

Supporting Document

Flora and Vegetation of Four Alternative Water Resource Development Sites in the Northern Jarrah Forest, Western Australia

Published by the

Water Authority of Western Australia John Tonkin Water Centre 629 Newcastle Street Leederville WA 6007

Telephone: (09) 420 2420

ISBN for complete set of 7 volumes 0 7309 1724 X ISBN for this volume 0 7309 1732 0

April 1987

002803

FLORA AND VEGETATION OF FOUR ALTERNATIVE WATER RESOURCE DEVELOPMENT SITES IN THE NORTHERN JARRAH FOREST, WESTERN AUSTRALIA

This report is published by the Water Authority of Western Australia as a technical supporting document to the Environmental Review and Management Programme, Stage 1 report titled 'Next Major Public Water Supply Source for Perth (post 1992)'.

٩.

The document published within these covers is a copy of the Consultant's report to the Water Authority. As such, the Consultant is responsible for the accuracy of the information and statements contained in the report which constitutes specialist technical advice to the Authority.

The Water Authority acknowledges the work of the Consultants for the efficient manner in which they undertook their investigations and provided their advice to the Authority.

Prepared By: Havel Land Consultants Prepared For: Water Authority of Western Australia

April, 1987

TABLE OF CONTENTS

	Page	
1. SUMMARY	1	
2. LIST OF PARTICIPANTS	2	
3. OBJECTIVES	3	
4. INTRODUCTION	4	
4.1 Previous Botanical Stud	ies 5	
4.2 Resources	7	
4.3 Selection of Approach	8	
5. METHODS	10	
5.1 Field Studies	10	
5.1.1 Reconnaissance	10	
5.1.2 Aerial Photo Inter	rpretations 10	
5.1.3 Transects and Site	Recordings 12	
5.2 Plant Identifications	15	
5.3 Data Preparation and An	nalysis 15	
5.3.1 Preliminary Proces	ssing of Survey Data 15	
5.3.2 Analysis of Vegeta	ation 16	
5.3.2.1. Detailed Ana	lysis of Rocky Sites 16	
5.3.2.2. Broad Analys	is of the Entire	
Data Base	18	
5.4 Assessment of Impacts	21	
6. RESULTS	21	
6.1 Landforms and Soils	21	
6.2 Flora	25	
6.3 Rare and Restricted F1	ora 25	
6.4 Site-vegetation Types	36	
6.5 Vegetation Complexes	43	
6.6 Assessment of Impact of	on Vegetation Complexes 44	
6.6.1 Absolute Impact	44	
6.6.2 Representation of	F Vegetation	
Complexes in Ex	kisting Reserves 45	
6.6.3 Relative Impact	47	
6.7 Assessment of Impact of	on Site-vegetation	
Types	47	
6.8 Assessment of Impact	on Individual Species 52	

TABLE 6. RESULTS (Continued) 6.9 Condition of Plant Commun 6.10 Off-site Impacts of Dam (6.11 Effects of Periodic Inunc 6.12 Effects of Recreational U 7. MUNDARING 7.1 Site-vegetation Types 7.2 Assessment of Impact on t 7.3 Assessment of Impact on Restricted Species 8. CANNING 8.1 Site-vegetation Types 8.2 Assessment of Impact on t 8.3 Assessment of Impact on I Restricted Species 9. SOUTH CANNING 9.1 Site-vegetation Types 9.2 Assessment of Impact on t 9.3 Assessment of Impact on I **Restricted Species** 10. NORTH DANDALUP 10.1 Site-vegetation Types 10.2 Assessment of Impact on t 10.3 Assessment of Impact on I Restricted Species

and the second	
OF CONTENTS (Continued)	
	Page
nities	52
Construction	54
dation Use	55
	57
	57
the Site-vegetation Types Individual Rare and	59
and a state of the	61
	63
	63
the Site-vegetation Types Individual Rare and	64
	65
	67
	67
the Site-vegetation Types Individual Rare and	69
	71
	73
	73
the Site-vegetation Types Individual Rare and	74
	76

TABLE OF CONTENTS (Continued)

Page

83

84

11. CO	MPARISON OF CATCHMENTS	77
11.1	Review of Key Factors	77
11.2	Impact at the Level of Geomorphological Units	
11.2	and Minor Features	77
11.3	Impact at the Level of Vegetation Complexes	78
	Impact at the Level of Site-vegetation Types	78
11.4	Impact on the Flora in General	79
11.5 11.6	Impact on Individual Rare or Restricted Species	79
11.7	Quality of Vegetation Likely to be Affected by Inundation	80
11.8	Impact on Land Set Aside for Conservation	80
11.0	Simplified Tabular Summary of Impact Assessment	80
12. F	URTHER WORK REQUIRED	82
13. A	CKNOWLEDGEMENTS	83
14. R	EFERENCES	84

-		-		-
	а	к	E - 1	-
	~	υ	_	L

TABLES:

- 1:
- 2:
- Rare and Restricted Species 3:
- 4: of Botanical Survey.
- Survey.

- 7:
- Types at Mundaring.
- Types at Canning.
- Types at South Canning.
- Types at North Dandalup.
- their Impact on Landscape and Vegetation.

OF CONTENTS (Continued)

Relationships between Topography and Soils in Component Parts of Broad-Scale Map Units of the Darling Plateau.

Summary of Species deleted from Rare and Restricted List.

Summary of Geographical Distribution Changes Noted as a Result

5: Summary of Rare and Restricted Species Recorded in Botanical

6 a: Impact Assessment of Proposed Dams on Vegetation Complexes. 6 b: Coverage of Vegetation Complexes within Reserves.

Assessment of representation of Site-Vegetation Types

8: Summary of Effect of Progressive Inundation on Site-vegetation

9: Summary of Effect of Progressive Inundation on Site-vegetation

10: Summary of Effect of Progressive Inundation on Site-vegetation

11: Summary of Effect of Progressive Inundation on Site-vegetation

12: Ranking of the Four Options with Respect to the Severity of

TABLE OF CONTENTS (Continued)

FIGURES:

- Alternatives for the next major water supply source for Perth. 1.
- Location of transects at Mundaring. 2.
- Location of transects at Canning. 3.
- Location of transects at South Canning. 4.
- Location of transects at North Dandalup. 5.
- Sequence of soils on the Myara, Dwellingup and Pindalup units. 6.
- Sequence of soils on the Dwellingup, Yarragil and Murray 7. units.
- Impact in terms of area inundated. 8.
- Conflict with existing reserves. 9.
- Impact in terms of vegetation complexes inundated. 10.
- Impact in terms of vegetation types. 11.
- Impact in terms of number of species affected. 12.

APPENDICES:

- W.A.
- B: Evaluation of Rare Species.
- C: Features of the Data Base.
- D: Types and their Derivatives.
- E:
- F: Example of Output From Programme OMNIS and Reverse
 - Abundance of Species.

 - Geographical and Ecological Data.
 - of Site-vegetation Types.
- G: Example of Output from Programme EXCEL Inundation.

TABLE OF CONTENTS (Continued)

A1: Flora List - Flora and Vegetation of Four Alternative Water Resources Development Sites in the Northern Jarrah Forest of

Integration of the Geographical, Engineering and Ecological

Summary of Indicator Species and Associated Species in R & G

Summary of Impacts at the Level of Site-vegetation Types.

F1: Cross Referencing of Survey Location to Computer Sequence

F2: Species Rate Summary Report, Used to Establish Rarity or

F3: Species Occurrences Report, Used to Locate Rare Species and Define their Ecological Affinities.

F4: Species Flooding Impact Report, Used to Define the Impact of Inundation on Individual Species.

F5: Location Group Report, Used to Cross Reference

F6: Location Class Species Report, Used to Broaden Definition

Used to Refine Ecological Relationships and Impact of

SUMMARY

1.

The following options are based primarily on the occurrence of rare and restricted species and the representation of complexes and site-vegetation types in reserves:

The Canning option is considered least desirable as it involves a severe impact on a gazetted rare species with a limited range of occurrence, as well as intrusion into an Aclass reserve for conservation. In addition it severly affects several other restricted species with preference for low lying sites.

On a qualitative basis. the Mundaring option is considered to be the second least desirable option, as it would adversely affect a poorly represented vegetation complex and several unusual variants of site-vegetation types which are inadequately represented elsewhere. In addition it would adversely affect several restricted species which it shares with the regions to the north-west and north-east, where there is a high proportion of alienated land.

On the same basis, the South Canning option is considered to be the third least desirable option. The bulk of the vegetation complexes and site-vegetation types present in it are adequately to amply represented in adjacent reserves. However, it does have a strong adverse impact on one restricted species (<u>Hibbertia nymphaea</u>) that would be near total and another species (<u>Tetratheca nuda</u>) would be strongly affected by inundation to optimum and maximum levels.

However, if the total number of plant species, the range of vegetation complexes and the total area affected are considered, then the order of priorities for South Canning and Mundaring would be altered.

The North Dandalup option is considered to have the least adverse effect from the conservation aspect, as distinct from the forestry viewpoint. The dominant vegetation complex and its component site-vegetation types are now amply represented in the Lane-Poole Reserve to the south as well as the Serpentine Reserve and the Monadnock Reserve to the north. The secondary vegetation complex (Helena M/H) and the component site-vegetation types (R,G) are well represented in the existing system of reserves. Only one restricted species has been found to be strongly affected by the proposed inundation, the remaining ones being predominantly upland species. The intrusion into the C-class reserve with vesting for dual purpose would be best resolved by excising the small segment likely to be affected by the proposed dam, and by giving the bulk of the reserve more appropriate status and vesting (A-class reserve for conservation of flora and fauna).

Therefore in summary, the preferred option appears to be North Dandalup.

2. LIST OF PARTICIPANTS

The Flora and Vegetation Studies, described in this document were coordinated by Mr I.R. Pound, Principal Project Consultant for the Western Australian Water Authority.

Leader of the Studies : Mr J.J. Havel - M.Sc., Dip.For., Dip.Ed. Havel Land Consultants

Soil Scientist: Mr W.M. McArthur, M.Sc.

Botanists : Dr E.M. Mattiske - B.Sc. (Hons.) Ph.D. Mrs B.L. Koch - B.Sc. (Hons.) Miss C.D.M. Keating - B.Sc.

System Analyst: Mr D.A. Devereux - B.Sc. Hons. (Comp. Sc.)

Data Analysts: Mr P.D. Havel, B.Sc., M.App.Sc., Dip.Ed., Grad.Dip.Appl.Sc. Mr J.T. Droge, Assoc.Dip.Agr., Dip.Teaching.

Other participants are listed in the Acknowledgements section of this report.

The objectives of the study were defined by the Water Authority of Western Australia as follows:

- sites, including:
 - vegetation.
 - the broader objective.
 - existing knowledge.
- environmental considerations.
 - location.

 - operational project.
 - be chosen for development.
- those impacts.

As a result of the interaction between the various participants in the study the specifications were subsequently modified to consider not just one level of inundation for each dam proposal, but several. The chief effect of this modification has been the need for a greater degree of vertical control in the studies.

A. To describe the flora and vegetation of the four project

a) Collation of existing information on the flora and

b) Assessment of additional information required to achieve

c) Desk, field and laboratory investigations to supplemnent

B. To prepare the botanical data summaries and report as a basis for assisting in the multi-objective analysis of the alternative water supply sources, to choose the option which best balances the technical, economic, social and

a) Evaluate absolute and relative importance of each source

b) Predict impacts (positive and negative) of development of each alternative, including loss of rare or endangered species or poorly represented communities.

c) Suggest ways of mitigating impacts in the design and construction phase by appropriate management of the

d) Identify further work required on each source should it

C. To prepare a report documenting the choice of the source proposed for development, detailing the flora and vegetation values of each of the alternative locations, the impacts which would most likely result from the development of each source, their significance and an indication of management options for

4. INTRODUCTION

On current estimates the growth in demand for water from the public supply system in the Perth-Mandurah region is anticipated to exceed existing and planned supply capacities in the early 1990's. As a consequence the Water Authority of Western Australia has been addressing conservation measures of current supplies and reviewing possible new major water supply sources. Among these is the proposed expansion to the Gnangara Groundwater Scheme. Detailed planning is well underway for this supply. An ERMP (Dames and Moore, 1986) for that Scheme has been prepared for the Water Authority and has been submitted to the E.P.A. which released the document for public comment during its evaluation of the project.

4.

A review by the Water Authority of the water supply situation has identified the need to consider a hills reservoir as the most appropriate next major source of water for the Perth-Mandurah region. The alternatives suggested were the construction of new dams at South Canning or North Dandalup, or raising the dam walls and thereby raising the capacity of Mundaring or Canning Dams. Whilst other technical and economic considerations are underway, the Water Authority believes it appropriate to evaluate the alternatives in the broader perspective of environmental costs and benefits. The following report forms part of the environmental study and assesses the flora and vegetation of the four potential project sites.

These four project sites are located within the region known as the Northern Jarrah Forest (Figure 1.) There is a significant variation of landscapes, topography, soils and climatic conditions between the four project sites. This range in conditions was recognized by the early settlers and by the naturalists. Many of the gravelly or rocky soils which dominate the study areas were considered unsuitable for cultivation. This combined with early recognition of the timber values, has resulted in relatively little clearing in the catchments under consideration. In fact, only small pockets have been cleared in the past for agricultural and silvicultural purposes (e.g. pine plantations in the Mundaring catchment).

In recent decades, as the population of Perth has increased, there have been growing demands placed on the resources within the Northern Jarrah Forest (Havel, 1975c). These have led to a greater awareness of the natural resources and the need to manage the native species.

4.1 Previous Botanical Studies

Diels (1906) carried out the first major study that related to the Northern Jarrah Forest, although others have attempted broad-scale assessments of the flora (see review by Gentilli, 1979). One of the achievements of Diels included the subdivision of the State into three botanical provinces based on the seasonality of rainfall (Beard, 1979). The four project sites are located within the Darling District of the Southwestern Province.

In addition to this broad-scale work, Diels (1906) was also one of the first who attempted to establish relationships between the plant distributions and the underlying environmental conditions. For example he related the distribution of Jarrah to the 750 mm isohyet and the Sheoak (<u>Allocasuarina fraseriana</u>) to the sandy soils on the Darling Plateau. Further observations were made on the distribution patterns of the smaller perennials. As a plant geographer Diels was also interested in endemism, although he identified only a few endemics amongst the 815 plant species which he recorded in the Jarrah forest.

Williams in 1932 and 1945 carried out intensive studies near Darlington and Beraking. These were located within the more dissected section of the Darling Plateau. Williams had considerable success in relating the vegetation to underlying environmental conditions. For example, for the western section of the Northern Jarrah Forest he expanded on the relationships between particular species and soil types, indicating that <u>Eucalyptus</u> <u>marginata</u> (Jarrah) occurred on the laterites and <u>Eucalyptus wandoo</u> (Wandoo) favoured soils derived from dolerite dykes.

Gardner (1942), Gentilli (1947) and Lange (1960) expanded on the earlier work, by correlating plant distributions to underlying conditions and in particular climatic variations in the region.

The next major contribution was that of Speck (1952, 1958), who defined a series of formations, alliances and associations for the vegetation in the region. One of the aspects highlighted by his studies was the continuum concept, where species and groups of species have dissimilar distribution patterns, with vegetation in the field being mixtures of varying proportions of continuity and discontinuity. This multi-dimensional nature of the vegetation led to some confusion when vegetation mapping was attempted.

Havel (1975a,b) was the first to carry out detailed quantitative ecological studies within the Northern Jarrah Forest. Havel included site characteristics in his determination of groupings or site-vegetation types. Findings indicated a close relationship between plant species groupings and site conditions. Havel's classification and subdivision of the vegetation in the Northern Jarrah Forest has been tested in a variety of studies, both on a detailed local scale (e.g. the hygiene mapping currently underway in the Department of Conservation and Land Management) and on a broad-scale through the System 6 or Darling System mapping (Heddle et al., 1980a). This latter work incorporated the site-vegetation types of Havel (1975 a,b) into the definition of a series of vegetation complexes. The mapping of the Darling System was carried out as part of a data gathering exercise to review the adequacy of conservation reserves throughout the area.

There is evidence to suggest that the vegetation is dynamic, and over longer periods the floristic composition of the forests has been variable (Churchill, 1961; Churchill, 1968). Further, recent drought years appear to have affected some native communities (e.g. the apparent drought deaths on the shallower soils near granite outcrops). Other influences such as fire and diseases are also recognized as major determinants of the species distributions in different areas of the Northern Jarrah Forest (Shea, 1975; Havel, 1979). Therefore in any review of the native plant communities it is important to recognize that these influences may affect the floristic and structural composition of the communities under investigation.

Although these studies have highlighted some of the regional trends and plant distribution patterns it is only in a few specific areas that detailed investigations have been carried out on the flora and more specifically the rare, restricted or endemic species in the Northern Jarrah Forest. The recent review of the Perth flora has assisted in bridging this gap on the known flora of the western section of the Darling Plateau (Marchant et al., 1987). In addition, many of the specific environmental studies undertaken for proposed projects or developments have highlighted distributions of rare and restricted species. Such studies have assisted in assessing the reviews on rare and restricted species published by Rye and Hopper (1981), Patrick and Hopper (1982), Rye (1982), Barrett (1982), Gillen (1982) and Anon (1985). The recent paper by Heddle and Marchant (1983) summarized some of the specific information available on the rare and restricted species on the

shallow soils associated with the Darling Scarp, although many are also known to extend onto similar soils on the Helena and Murray landforms.

4.2 Resources

In planning the investigations, the primary consideration was the availability of relevant existing information.

There is only one source of information that covers all four proposals, namely the Atlas of Natural Resources Darling System Western Australia (Department of Conservation and Environment, 1980), which in addition to verbal description provides 1:250,000 scale maps of

- a) Geology and Mineral Resources
- b) Landforms and Soils
- c) Vegetation
- d) Land Use

Of particular relevance are b) and c), the authors of which (McArthur, Mattiske (nee Heddle) and Havel) are participating in current investigations. The vegetation has also been mapped in greater detail for several smaller areas within the Canning and South Canning proposals by Havel (1975b), based on a system of vegetation classification developed for the Northern Jarrah Region (Havel 1975a). The Atlas of Natural Resources formed the basis of the major efforts to put conservation and land use in the region on a factual and logical basis. The first of these, the System 6 Study, was organized by the Environmental Protection Authority to develop a system of parks and nature reserves (Environmental Protection Authority, 1983). The second, carried out by the Darling Range Study Group (1982), was commissioned by the State Government of Western Australia to assist in the resolution of land use conflicts in the region. Although the investigations continued subsequently, these have as yet not been published, and the two earlier major studies, together with the Atlas of Natural Resources and Havel's (1975a,b) publications remain the main source of information for the region.

The implication of this for the evaluation of the four alternative water supply sources is that the overall assessment of the impact, in both relative and absolute terms, can only be carried out at the

scale of 1:250,000. To achieve greater detail, new and more detailed studies would be required other than for those portions of the Canning catchment mapped by Havel. Havel's studies also established that, except for extreme sites, such as rock outcrops and treeless swamps, aerial photo interpretation of floristic types is only feasible where a dense network of ground surveys is available. This is because the canopy of the forest is relatively uniform and does not provide a ready basis for the mapping of great floristic variety in the shrub storey, which reflects more accurately the variation in site conditions.

The earlier studies of Havel have also shown that locally the strongest, the most consistent and most predictable source of variation in vegetation is topography, so that in the investigation of individual dam sites the sampling system should be designed across the contours. For comparison between dam sites, and to a lesser degree within the more extensive dam sites, climatic variation must also be reflected in the sampling design. Finally, the geomorphologic work of Churchward and McArthur (1980) has demonstrated that within any river system there is a predictable pattern of valley shapes determined by distance from the Darling Scarp, so that any sampling system must take these into account.

4.3 Selection of Approach

In light of the available information for the region, it was proposed to the Water Authority of Western Australia that the main thrust of the investigation would be across-the-valley survey transects, spaced along the valleys so as to sample maximum climatic and geomorphological variation, and supplemented by photointerpretation.

The observations along the transect were to be spaced 50m apart, this spacing chosen being considered appropriate to the relatively steep nature of river valleys and the denser vegetation. Havel (1975b) found observations 100m apart appropriate to the uplands, where the rate of change is relatively slow, but not to the valleys, where it is rapid.

In the initial stages, an attempt was made to supplement the surveys along the transects with quadrats. The latter would have made possible a better quantitative assessment of individual species, but this was abandoned when it was realized that this method was too slow, given the magnitude of the task and imminent end of the flowering season. Furthermore, the guadrats failed to pick up the less common species, and were thus unsuitable for the detection of the rare and endangered species.

each proposed dam site.

In the initial proposal to the Water Authority of Western Australia, a three stage sampling proposal was outlined, whereby the first stage would sample only the extremes and the middle of each dam site. These would subsequently be supplemented by additional transects providing increasingly closer coverage as time and finance permitted.

It was necessary to carry out all stages virtually concurrently because:

- field studies;
- areas were out of the question.

The effect of these changes has been that on one hand, a better coverage of rare species was obtained at the optimum time, but on the other hand, a massive load of identifications and verifications was generated which delayed the commencement of data analysis. A larger and broader, though by no means excessive data base has resulted.

Ultimately, 66 transects were surveyed, consisting of 520 observation locations. These were distributed between the damsites as follows:

Mundaring	-	21
Canning	-	17
South Canning	-	18
North Dandalup	12	10

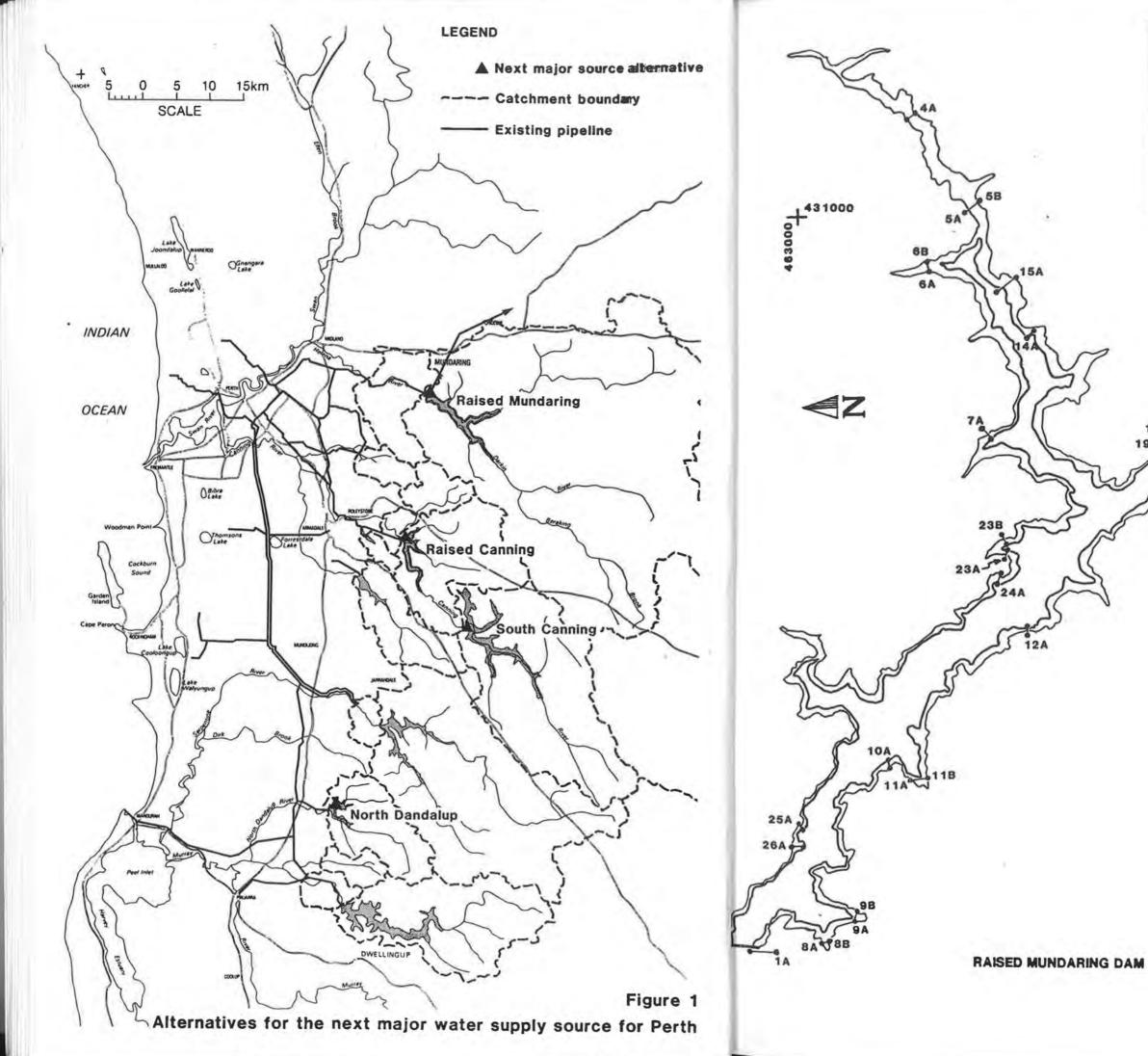
The location of transects within the dam sites is shown in Figures 2 to 5. The information recorded at each observation location is described in section 5.1.3 and illustrated in Appendix G.

The decision to use across the valley transects was subsequently vindicated by the need to consider several levels of inundation for

a) The limited flowering season dictated early completion of the

b) Access limitations such as forest guarantine regulations, and the need to use boats, meant that repeated entries into some

> transects, 116 observation locations. transects. 78 observation locations 8 transects, 242 observation locations.) transects, 84 locations.



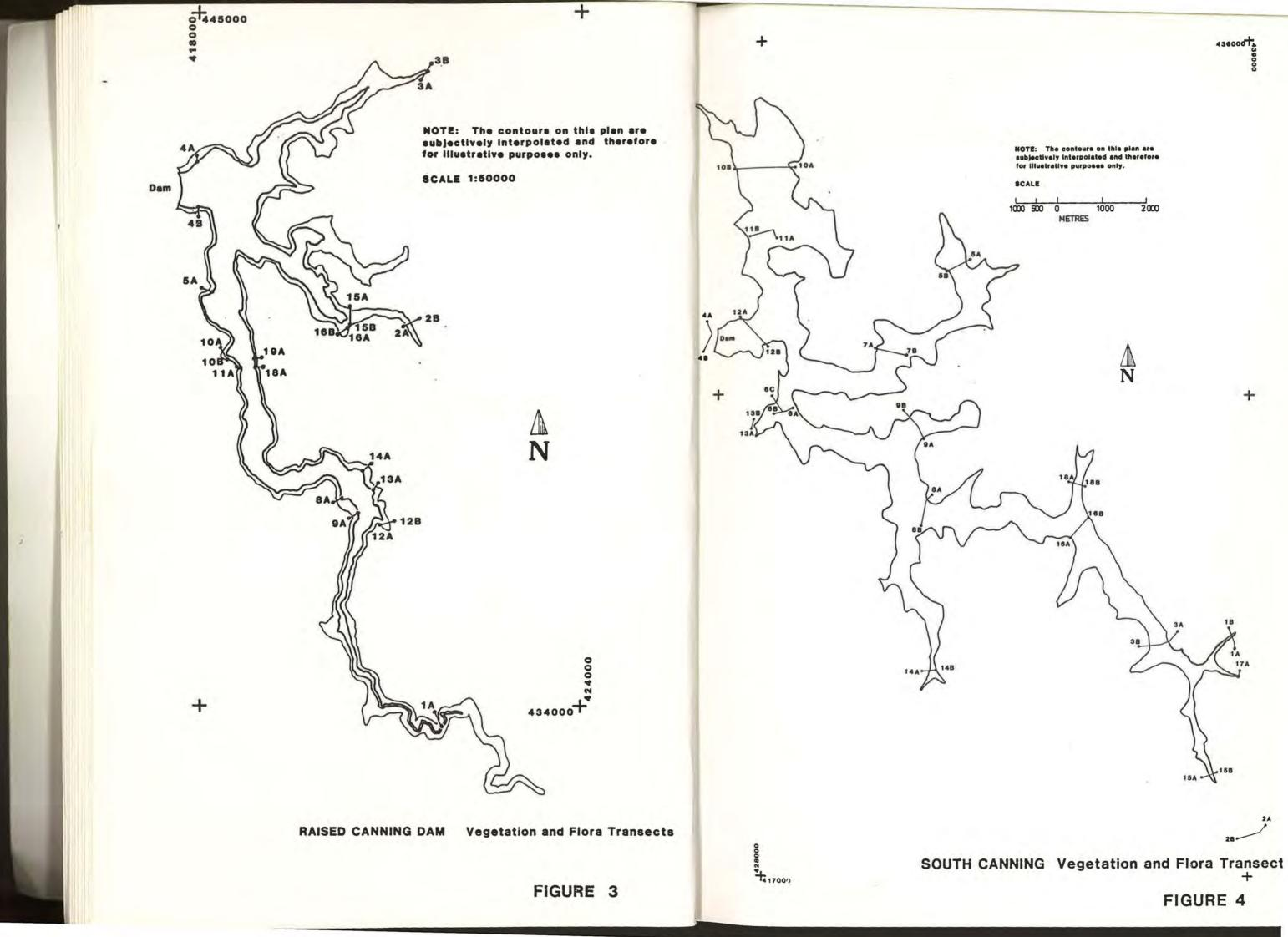
> NOTE: The contours on this plan are subjectively interpolated and therefore for illustrative purposes only

Transect numbers 20,21 & 22 were aliocted but not used SCALE: 1:50000

422000

Vegetation and Flora Transects

FIGURE 2



- METHODS 5.
- 5.1 Field Studies
 - 5.1.1 Reconnaissance

A broad-scale reconnaissance of the four project sites was carried out in conjunction with other members of the biological study group. These initial inspections were followed by discussions between the various groups involved in the biological studies.

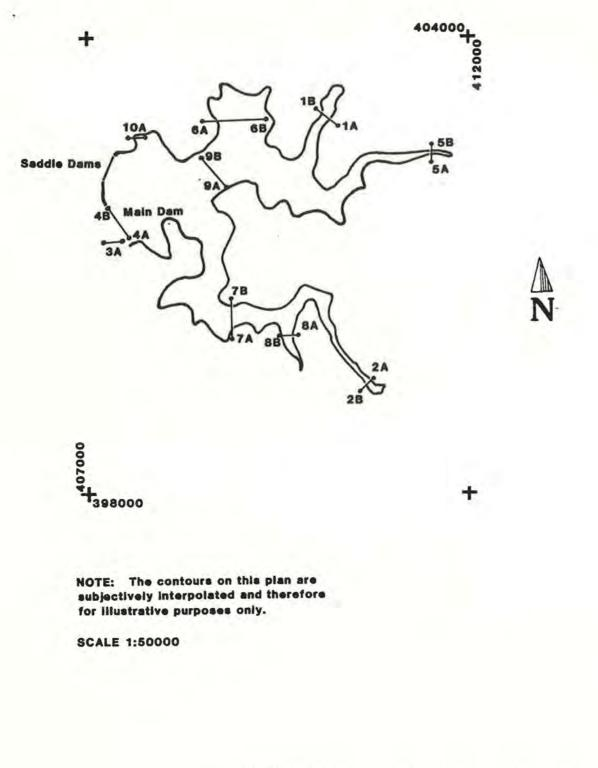
5.1.2 Aerial Photo Interpretations

Aerial photo interpretation was based on recent (9.2.1986) colour photographs of the region, at the scale of 1:20,000. At this scale, crowns of the individual isolated large trees can be seen, but smaller trees and shrubs cannot. It is also impossible to identify individual tree species as all the dominants are Eucalypts with crowns of similar colour and form. It is, however possible to assess the height and density of the tree stratum, and classify it into broad classes.

It is an excellent scale for the mapping of landforms as it is possible to observe steepness and configuration of the landscape component without losing the overall context within the landscape.

However, as with the vegetation, there are limits to the detail that can be mapped. Whilst it is possible to map rock outcrops, chiefly by reference to the reduced height and density of the cover, it is difficult to identify the composition of the outcrop, except perhaps on the margins of dams, where dolerite dykes are identifiable by the strongly coloured red earths derived from them.

Two different approaches were used in the mapping of the four alternatives. The raising of existing dams, where the area affected is generally a narrow ribbon on the periphery of the dam, has been mapped largely from the ecological viewpoint, as the affected area belongs largely to one geomorphological unit (>98%).



NORTH DANDALUP DAM

Vegetation and Flora Transects

FIGURE 5

The categories used were:

- a) Vegetation of the stream-lines and flood-plains (A, C).
- b) Vegetation of the river terraces, valley floors and mild lower slopes (B, D, E, J, Q, W and Y).
- c) Vegetation of the steeper but not rocky mid and upper slopes and uplands (H, L, M, O, R, S, T, U and Z).
- Vegetation of steep, rocky slopes (G, R).

In the case of Mundaring, a further category covering the exotic pine plantations was included. The mapping was largely restricted to the area of likely impact.

The areas likely to be affected by the building of completely new dams (South Canning, North Dandalup) were mapped from a geomorphological viewpoint. In this case the categories used were the primary geomorphological categories:

- Dwellingup uplands (D). a)
- b) Shallow valley divides within the uplands (S).
- c) Yarragil broad, shallow valleys with streams and swamps in western zone (Yg), sometimes dry (Yg-Dry).
- d) Pindalup broad, shallow valleys and swamps in the eastern zone (Pn), sometimes dry (Pn-Dry).
- e) Valley floors of the deeply dissected Murray-type valleys (Myf).
- Non-rocky slopes of the Murray-type valleys (Mys). f)
- Steep rocky slopes, mainly in the Murray-type valleys g) (R).
- h) Low, mildly sloping lateritic remnants within major valleys (DW).
- Short, gentle slopes of the Myara-type valleys (Mas).
- j) Narrow zone of low relief and swampy terraces in Myaratype valleys (Maf).
- k) Steep, rocky terrain of the Darling Scarp (DS).
- Steep rocky slopes of the Helena Valley (H)(R). 1)

Several of the above categories occupied only a minute proportion of the total area mapped, and are not referred to subsequently. The Myara valley type could not be used in regional evaluation, as this is a new type not covered by the System 6 studies (Environmental Protection Authority, 1983) and subsequent quantitative analyses of the adequacy of representation in reserves.

5.1.3 Transects and Site Recordings

Botanical Parameters

Plant community studies were based primarily on the abundance rating of tree and understorey species. Data for trees were recorded in circular sites within 25m radius of the observation point, while all other species were recorded in circular sites within 20m radius of the observation point.

All field observations, other than plant identifications, were coded in the field. For plants, only the rating was coded in the field, so that identification and verification could be completed before coding of the species identity.

The following range of botanical data was collected for each site or observation point:

TREES

- a) Height
 - Medium (15-30m)
 - Low (Less than 15m)
 - Absent
- b) Density

•

÷.,

- Dense
- Medium
- Low
- Absent
- c) to total destruction)
 - Healthy
 - Mildly disturbed
 - Strongly disturbed
 - Completely destroyed

Tall (Greater than 30m)

Condition (Scale of 1 to 4, from no apparent disturbance

TREES (Cont.)

d) Cause of Disturbance

- Dieback (caused by Phytophthora cinnamomi)
- Clearing (for roads, dams or exotic plantations) .
- Logging .
- Flooding
- Wildfires .
- Drought
- Time Since Disturbance e)
 - Stumps decayed .
 - Stumps solid, no bark .
 - Stumps solid, with bark .
 - Stumps absent .

Composition f)

Ranking of trees was based on the previous system of Havel (1975a) on an area of 25 metre radius from the observation point, as follows:

- 0 Absent
- 1 One or two trees
- 2 Three to five trees
- 3 Greater than five trees, but less than a third of the total
- 4 Greater than a third of the trees, but less than half of the total
- 5 Greater than half of the total

UNDERGROWTH SPECIES

Ranking of undergrowth species was based on the previous system of Havel (1975a) on an area of 20 metres radius from the observation points, as follows:

- 0 Absent
- 1 Very rare seen only after careful search
- 2 Present, observable, but in small numbers only
- 3 Common locally, but not uniformly over the whole area
- 4 Common over the whole area
- 5 Completely dominating undergrowth

Physical Parameters

The following range of physical parameter were recorded for each observation point and summarized on field sheets.

TOPOGRAPHY

a) Position .

- Streambank
- Valley Floor
- Lower Slope
 - Mid-slope
- Upper Slope
- Crest

Slope b)

- .
- Moderate (5-8°) ω.
 - Steep (9-14⁰)

ROCK OUTCROPS

- Composition a)
 - Laterite
 - Granite
 - Dolerite
 - Absent

Extent b)

- Massive 4
- Frequent
- Rare
- Absent

SOILS

Colour a)

- Black 2
- Grey
- Yellow
- Brown
- Red

13.

Level or Mild (Less than or equal to 4°) Very Steep (Greater than or equal to 15°) SOILS (cont.)

- b) Texture
 - Clay
 - Clay-loam
 - Loam
 - Sandy-loam
 - Sand
 - Gravel

5.2 Plant Identifications

All botanical specimens collected during the survey were identified in the Western Australian Herbarium by reference to the Flora of the Perth Region (Marchant et al., 1987), Key to the Western Australian Wildflowers (Blackall and Grieve, 1974,1980,1981,1982) and the Census of the Vascular Plants of Western Australia (Green, 1985). All identifications were checked against the herbarium collection. For taxa currently under review the advice of specialist taxonomists was sought. Voucher specimens will be incorporated into the herbarium collection. The total taxonomic information, including the family numerical code as used in the herbarium and the species numerical code used in the analysis of the data, has been incorporated into a computer-based species register. For collections made in the course of surveys there is also reference to locations along the transect at which it was first found, as well as a reference to the herbarium collection.

5.3 Data Preparation and Analysis

5.3.1 Preliminary Processing of Survey Data

On completion of the survey, all transects were plotted on 1:25,000 contour maps produced by the former Forests Department, and made available by the mapping branch of the Department of Conservation and Land Management. As the compass and abney surveys have limitations as to the vertical accuracy, particularly in steep densely covered valleys, the contour maps were taken as the final authority where discrepancies occurred. The choice of maps was determined by their availability at the time of survey, and by tying of the transects to road junctions and reference trees, only available on Forests Department maps.

The transect profiles were then completed on fine (1mm) meshed graph paper on the scales of 1:5,000 horizontally and 1:1,000 vertically. The valley profiles are thus exaggerated vertically, facilitating the assessment of the impact of inundation.

Each observation location along the transect was given a unique sequence number to facilitate the tying together of all the sources of information in subsequent analysis. The sequence numbers were allocated in blocks per damsite, allowing for some expansion for data base, and early separation of the four dam sites.

5.3.2 Analysis of Vegetation

There were two main lines of investigation

(ii) For the data set as a whole, including types R & G.

5.3.2.1 Detailed Analysis of Rocky Sites

For the subdivision of the R and G types, the aim was to review the classification of Havel (1975a,b) and provide additional indicators of the various shallow soils and rock outcrop areas within the Northern Jarrah Forest. This was considered necessary as Havel (1975 a,b) only defined these types in broader terms, with a limited range of species (72-130), most of which do not occur on the outcrops. More recent studies by Heddle for Worsley Alumina Pty. Ltd. (Worsley Alumina Pty. Ltd., 1985) indicated the range of communities which may occur on shallow soils and outcrops.

The data collected on these rocky sites was extracted for the four project sites and reanalysed using the Minimum Spanning Tree (M.S.T.) programme EM420, which is based on the published work of Rohlf (1973). The techniques associated with the delineation of clusters or groups of entities with similar composition have been reviewed by other workers (Sneath and

15.

(i) For site-vegetation types R and G, considered to be inadequately defined by earlier studies. These are characteristic of rocky outcrops and are quite extensive, and floristically the richest in the four alternative areas considered for dam construction.

Sokal, 1973; Anderberg, 1973). The distance measure used in the O-mode analyses (to create a matrix of similarity coefficients between samples or plots) was one minus cosine theta (1-cosine θ). The results were summarized in the form of Minimum Spanning Trees and Single Linkage Dendrograms. Such an approach was adopted by Heddle in earlier studies carried out at Boddington for Worsley Alumina Pty. Ltd. (Worsley Alumina Pty. Ltd., 1985).

The data matrices for the various proposed alternative project sites differed significantly. This related to the variations in structural and floristic composition of the communities, thereby reflecting the differences in underlying topography soils and climate at the four project sites. Therefore the R and G types were initially reviewed for each area as follows:

a) Each Project Area - All R and G Sites x all plant species. - 71 sites x 252 plant species Mundaring Canning - 34 sites x 194 plant species South Canning - 29 sites x 173 plant species North Dandalup - 34 sites x 179 plant species.

b) Each Project Area - All R and G sites x all species which were present in more than 5% of the sites for each project area. - 71 sites x 177 plant species Mundaring

Canning	-	34	sites	x	161	plant	species
South Canning	-	29	sites	x	144	plant	species
North Dandalup	-	34	sites	x	150	plant	species.

c) Each Project Area - All R and G sites x all species which were present in more than 5% of all sites for the project areas. This excluded species which might only have occurred at one project area. - 71 sites x 119 plant species Mundaring

- 34 sites x 109 plant species Canning South Canning - 29 sites x 99 plant species North Dandalup - 34 sites x 103 plant species.

These results were then reviewed and summarized by site. The large geographical variation between the four project areas was reflected in the decrease of species in the last series of analyses. The final series of runs then extracted these

groupings and compared findings between the four areas. These will be discussed in greater detail in the following sections.

5.3.2.2 Broad Analysis of the Entire Data Base

For the data base as a whole, the aim was basically the survey of the area, classification of the observations in terms of existing ecological classifications, and the correlation of all observations, whether of individual species or of whole plant communities, to the proposed engineering works so that their impact could be assessed. The following steps were taken.

- herbarium studies.
- (Appendix F1.).

(a) Establishment of a register of all species, giving their scientific, common names (if available) and field descriptions, the family to which they belonged, their code for computer analysis, the collector, the collection number, and the location where the species was collected (Appendix A.). This was based on the adaptation of the programme OMNIS, and could be retrieved on either scientific name, species code or family code. The species register was built up as identification of the specimens in the herbarium proceeded. The first eighteen code numbers were allotted to trees known to occur in the four survey areas, and a further 73 numbers to species identified by Havel and Heddle in their earlier studies as reliable indicators of site conditions. The remaining 400 code numbers were allocated in course of the

(b) Establishment of a register of observations, giving the code number and location in terms of damsite, transect, transect segment and location along the transect, again using a modification of programme OMNIS. Information could be retrieved either on code or on location

(c) The two registers were then used to build up an integrated geographic, taxonomic and ecological data base, again using the programme OMNIS, in which each occurrence of a given species could be retrieved in terms of the location, and each location could be described in terms of the species occurring on it (Appendix F3.). A separate data base was built for each of the four

alternative dam sites. By further cross referencing of stored data it is also possible to determine the physical environment for each location and natural and man-made events such as wildfires or logging, which were likely to have influenced the occurrence of the various species at that location. For rapid evaluation of the rarity or frequency of all the species, provision is made for the summary of observations in terms of the number of times within each damsite that the species was observed.

For the less common species (that is those observed less than 10 times per damsite) provision was made for the ennumeration of all locations in which each was found.

- (d) As the next step, each location was provisionally classified in terms of Havel's (1975a,b) classification, using not only the original 21 site-vegetation types, but also an additional type defined subsequently by Mattiske & Associates, (1983) and all the relevant combinations of these, eg. AC. As Havel's classification is really an economic subdivision of a multi-dimensional continuum, such combinations are quite appropriate where finer ecological definition is needed.
- (e) This provisional allocation made it possible to describe each primary or derived (combination) type found in a damsite, by summing up observations for all locations falling into the same type, using yet another modification of the OMNIS programme (Appendix F6.). Each type is described in terms of the component species, giving the number of locations in which that species has occurred. As the description comprises all species and not merely the indicators, much broader description of the type is possible. Some recombination of the less common types became necessary at this stage.
- (f) By using the valley profiles, each location was also related to the various engineering options such as the raising of an existing dam wall, or the building of a new dam, to various levels (App. C). This has made it possible to define the impact of the various options in terms of the site-vegetation types inundated by them (Appendix F4.). Yet another modification of OMNIS provided for the summation of the impact over all the

locations affected by a particular engineering option in terms of the individual species.

- which are of greatest concern.

(g) Although the comparison of the various outputs of the OMNIS programme makes possible some assessment of the ecological patterns, eg. by comparing the number of times that a species occurs in a given site-vegetation type with the total number of occurrences of that species in the data base as a whole, it is essentially a broadscale summation approach. To obtain a finer definition of the ecological patterns, the OMNIS data base programme was combined with a modified EXCEL spreadsheet programme (Appendix G.). This combination is capable of refining the ecological gradients observed along a transect by combining previous studies with the new data sets, and expanding the known ecological relationships by inclusion of the new and rarer species. The process is similar to the European Zurich-Montpellier system for the study of plant communities, as used locally by Bridgewater (1981). This makes it possible to assess the vulnerability of a rare species to inundation, not merely directly through its location on the survey transects, but also indirectly through its association with site-vegetation types subject to inundation. It provides linkage between the detailed observations along a limited number of transects and the broadscale coverage of the area in-between transects by photo interpretation, which in itself is incapable of providing information on individual species.

In this stage of data analysis, which is much more labour intensive and time consuming than that based on OMNIS alone, the indicator species with known ecological behaviour are used as condensation nuclei around which the less common and less known species are aggregated. The result is a set of ecological groupings of varying amplitudes, from groups with narrower amplitudes than Havel's indicators, to species of very broad amplitudes. It is the species which have narrow amplitudes and are limited in their occurrence to those types, and those positions of the landscape most affected by inundation,

5.4 Assessment of Impacts

By the use of the reports produced by the OMNIS programme it is possible to examine the impact of the various levels of inundation on the individual plant species and on site vegetation-types. This can be further refined by using the tables produced by the EXCEL programme. It is, however possible that a particular species has not been recorded on any of the survey transects, or during the initial reconnaissance, even though it does occur within the survey area. In such a case no refinement of analysis would help. Given the extent of the field work the probability of this occurring is not great, though it cannot be dismissed entirely.

The comparison of impact at the broader level of vegetation complexes was achieved by computer-based overlay of the maps of the proposed dams and the maps of vegetation complexes of Heddle et al. (1980a), at the full supply level of inundation only. (Table 6a).

6. **RESULTS**

6.1 Landforms and Soils

In the western part of the Darling Plateau, including areas affected by the four different dam options, it has been shown (Havel, 1975a,b; Heddle et al., 1980a) that native vegetation is closely related to soils, topography and hydrology. It is therefore relevant to consider the pattern of soils as a framework for vegetation studies.

Since the project involves inundation, attention has been focussed on the valleys and, as shown by mapping in the Darling System (Churchward and McArthur, 1980), these have an orderly change in form with distance downstream. The valleys in the head waters are broad and shallow and become more deeply entrenched westward and are deepest where they pass through the Darling Scarp onto the coastal plain. Each unit has characteristic soils which vary in response to slope, relief and lithology. Figure 6 and 7 shows generalised sequences of soils based on detailed studies in the Wungong Brook catchment (Churchward and Batini, 1975). Similar soil-topographic relationships have been shown for the Murray River catchment (McArthur et al., 1977). Y duplex soils & sands, orange earlins

Thr. Tine gravel

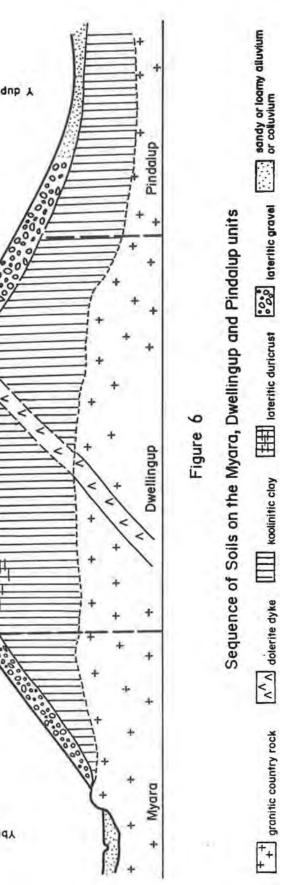
Ybr. s-gravel over duricrust

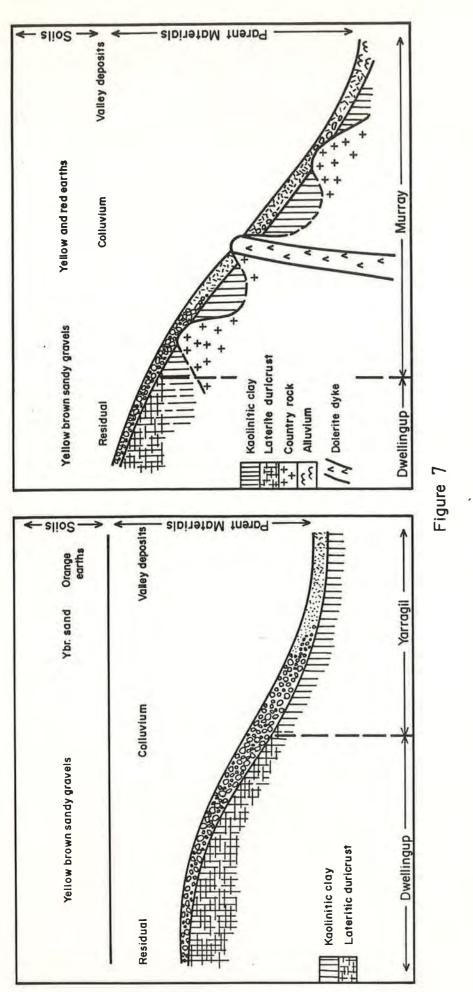
APL' 2-BLONG

Ybr. gr. sand over duricrust

Ybr. s-gravel over granite

Ybr. sand & sandy loam





Sequence of Soils on the Dwellingup and Murray units

Sequence of Soils on the Dwellingup and Yarragil units

From these studies it is evident that the soil changes with relative elevation above the valley floor and, since vegetation and soils are related, different communities will be sequentially affected depending on depth of inundation. Therefore, the valleys have been sub-divided into component parts; these are shown in Table 1 together with details of soils. The Murray and Myara Valley types are the main ones involved and, while Table 1 gives general characteristics, each of the valleys considered for water storage has variations and these are discussed in more detail below.

The Mundaring Dam Extension occupies Murray type valleys but differs in having much more rock outcrop and generally lower relief and more gentle slopes than the Canning. The Helena River valley tends to be very open with much rock outcrop; soils are mainly shallow yellow earths. The valley floor is generally narrow but occasionally widens where remnants of a high terrace are preserved. The Darkin and Little Darkin River valleys tend to have steeper slopes, probably because the valleys pass between high hills; in some instances the valleys are asymmetric. There is a small but significant valley floor consisting of terraces and some rock. In Mann's Gully the slopes are very steep and the stream is cut into rock with no development of terraces; there are some areas of yellow earths on the slopes.

The Canning Dam Extension involves Murray type valleys but with the different tributaries having different characteristics.

The East Canning River valley has very extensive rock outcrop just above the present full supply level but, upstream rock decreases and the slopes are generally smooth indicating deep red or yellow earths. The South Canning River valley slopes are mainly occupied by deep red or yellow earths with only sporadic rock outcrops; occasionally a laterite spur extends downslope. The valley floor is mainly narrow but sometimes broadens where there is a remnant of a former high terrace.

The other valleys of the two tributaries, Death Adder Creek and Poison Gully, are very rocky but generally are broad with gently sloping irregular flanks; soils on the slopes are mainly shallow red or yellow earths.

ARTS	
W TOPOGRAPHY AND SOILS IN COMPONENT PARTS	U .
ILS IN	PLATEA
AND SO	DARLING
FOPOGRAPHY	IS OF THE I
BETWEEN	E MAP UNIT
RELATIONSHIPS BETWEEN	OF BROAD-SCALE MAP UNITS OF THE DARLING PLATEAU.
: RELJ	OF
FABLE 1	
TAL	

	OF BROAD-	OF BROAD-SCALE MAP UNITS OF THE DARLING PLATEAU.	EAU.
Broad-scale Units	Landform	Component parts	Soils
Dwellingup (D) Undulating Lateritic) Undulating Lateritic Upland	(i) Broad smooth crests(i) Broad shallow depressions	Sandy gravels; some block laterite Deep, sandy gravels
Yarragil (Yg)	Broad, swampy minor valleys	<pre>(i) Smooth gentle slopes (ii) Flat swampy floor</pre>	Sandy gravel; some block laterite Orange silty loam over bag iron ore
Pindalup (Pn)	Broad, flat minor valleys.	(i) Smooth gentle slopes(ii) Flat valley floor	Sandy gravels;some block laterite & rock Yellow duplex soils, sands, & orange earths
Murray (My)	Deeply incised major valleys	(i) Steep irregular flanks(ii) Rock outcrop(iii) Upper terrace (discontinuous)(iv) Lower terrace with channel	 (i) Steep irregular flanks Red or yellow earths, same gravel & stones (ii) Rock outcrop Bare rock or shallow gritty soils over rock (iii) Upper terrace (discontinuous) Gravelly earth, yellow duplex soils & sands (iv) Lower terrace with channel Sand or sandy loam
Myara (Ma)	Steeply profiled major valleys	 (i) Steep irregular flanks of lower reaches (ii) Rock outcrop (iii) Gently sloping smooth flanks of upper reaches (iv) Narrow swampy terrace with channel 	Red or yellow earths; some gravel & stone Bare rock or shallow gritty soils on rock Gravelly sand; some block laterite Brown sand or sandy loam
Helena (H)	Very deeply incisec major valleys	Very deeply incised (i) Steep irregular flanks major valleys (ii) Rock outcrop	Red or yellow earths; some gravel and stone Bare rock or shallow gritty soils on rock

The <u>South Canning Dam</u> option occupies much of the upper reaches of the Canning River system. For this reason the area of maximum inundation is very broad. The total fall of the stream is only about 40 m over a direct distance of about 20 km; most of this fall is accounted for in the lower reaches of the inundated area, with about 60 m relief, steep rocky slopes, and shallow stony red or yellow earths.

From just above the confluence of the Canning River and Four-Ways Creek, the valley broadens and relief decreases. In particular the valley floor unit, including the upper and lower terraces, increases in width and, in the event of inundation, this entire landscape would be lost. With distance upstream from the confluence the character of the valley continues to change, becoming broader and shallower. The red or yellow earths and rock outcrops are less common and lateritic soils extend down the gentle slopes almost to the valley floor. This gradually gives way to the Yarragil and Pindalup valley types in the upper-most parts of the area of inundation.

The <u>North Dandalup River</u> valley has been classed as a Myara type, which is defined as a very steeply profiled system. It is a relatively small system and changes quickly from Yarragil type valleys to a deeply entrenched rocky gorge (Helena type) where it passes through the scarp. The area of inundation extends only about 6 km from the dam wall and, over this distance, the valley bottom falls at about 1:100.

Although the two main branches of the system are different in form, the rate of fall is fairly constant in both. The main (southern) branch is mainly steep-sided, with much rock outcrop, but with extensive areas of red or yellow earth which grade up-slope into lateritic soils of the Dwellingup unit. The valley has a narrow floor consisting of the lower colluvial slopes, a narrow sandy loam terrace with an incised channel, and some rock outcrop. Thus, apart from its steep profile, it resembles the Murray valley type and has been so-named on the map. This distinguishes it from the northern branch, Cronin Brook, which has been designated the Myara type. Cronin Brook has similar relief and gradient but is very broad with the area of inundation being more than twice the width of that in the main branch. The valley has a narrow swampy terrace. flanked on either side by a narrow zone of red or yellow earths and some rock outcrop, grading into gravelly sands and duricrust on the gentle slopes.

23.

Much of the valley of the North Dandalup system is mantled by ancient alluvial material, probably similar to that described by Churchward and Bettenay (1973) in the Harvey River valley. It consists of a clay matrix with many cobbles and boulders in various stages of weathering. The sediment apparently pre-dates laterite formation since it makes up the mottled and pallid zones below duricrust and gravels. It is well shown in the saddle dam area, but also evident on some lower flanks where the clay matrix apparently causes impeded drainage with resultant characteristic vegetation. The occasional water-worn pebble on this soil surface indicates that this sediment is widespread in the catchment.

6.2 Flora

A total of 70 families and 466 vascular plant species were recorded in the study area (see Appendix A). In addition, 8 Bryophytes belonging to 6 families were also recorded. Dominant families were Proteaceae (53 species), Papilionaceae (43 species), Myrtaceae (34 species), Cyperaceae (27 species), Liliaceae (27 species), Mimosaceae (21 species) and Stylidiaceae (21 species).

A total of eight introduced species were recorded, although collections were not made of all introduced species. general introduced species were restricted to the more disturbed sites near roads, tracks and pine plantations.

6.3 Rare and Restricted Flora

Any review of the rare and restricted flora of a particular area is limited by the adequacy of previous studies and coverage in Irrespective of the recognized sampling of the study area. paucity of information on distribution details and population records for rare and restricted flora at the project sites it is possible to highlight several species that require assessment (Appendix F2.).

Prior to summarizing the findings, it should be noted that species which are gazetted rare under Section 23F of the Wildlife Conservation Act, 1950-1979, cannot be removed without the consent of the Minister administering that Act.

25.

A list of rare or restricted species expected in the study area was compiled from the following publications:

> Rye and Hopper, 1981 Patrick and Hopper, 1982 Rye, 1982 Barrett, 1982 Gillen, 1982 Anon, 1985

Reference was not made to Leigh et. al (1981) or Marchant and Keighery (1979), as following discussions with Dr S. Hopper (Department of Conservation and Land Management) and a review of the Herbarium records, the information in these articles was considered to be out of date.

The compiled list was then revised after checking existing herbarium records at the Western Australian Herbarium and consultation with Herbarium staff. Selected species were removed from the list due to taxonomic reclassifications. The species removed from the list of rare and restricted are summarized in Table 2.

Table 2: Summary of Species deleted from Rare and Restricted List

Species

Comments Adenanthos cygnorum ssp. chamaephyton Not Poorly Collected Boronia defoliata Not Restricted Comesperma virgatum Not Restricted Danthonia pilosa Not Poorly Collected Dodonaea ericoides Not Restricted because of (syn. D. cryptandroides) reclassification Hibbertia rhadinopoda Not Restricted Lomandra hermaphrodita Not Restricted Pericalymma ellipticum Not Restricted because of (syn. Leptospermum reclassification ellipticum) Pimelea sylvestris Not Restricted because of (syn. P. graciliflora) reclassification Wahlenbergia multicaulis Not Poorly Collected because of reclassification (syn. W. simplicicaulis)

Results for the rare and restricted species for the four alternative project sites are summarized in Appendix B and Table 3.

Acacia barbinervis :

This species was recorded 8 times in the botanical survey, but no change to its geographical range was observed.

Aotus cordifolia :

This species was recorded once at Canning, although its known geographical range is greater. The lack of occurrence in the botanical survey suggests that this species may be relatively uncommon.

Billardiera drummondiana var. collina :

This species was recorded twice at Mundaring. No change in its geographical range was recorded.

Boronia crenulata var. gracilis :

This species was recorded twice at North Dandalup, which is within its known geographical range.

Calothamnus rupestris :

This species was recorded nine times at Canning, which is within its known geographical range.

Conospermum huegelii :

This species was recorded twice at Mundaring, which is within its known geographical range.

Conostylis setosa :

This species was recorded 44 times within all project sites with the exception of Canning. This study has extended its range, but not changed its restricted category of 100-160km. This study has also shown that it is a common species within its range.

Dryandra praemorsa :

This species was recorded 10 times throughout all project sites. No change to its geographical range was observed.

Eucalyptus laeliae :

This species was recorded 11 times, within the Canning and North Dandalup project sites, which is within its known geographical range.

RESTRICTED SPECIES on Appendix F3.) RARE AND (Based e,

TABLE

study. this during s recorded c Range - The KEY + : species Geographical R

the longest of points o figures end The approximate known range. the The named places indicate distance across the specie

two in the next netres kilom 'n species' distance columns

give this

from one locality only

x : known only fro Conservation status

gazetted as rare species •• .. 50

conservation reserve. പ uo occurs

a conservation reserve occur on not

catchments occurrences - : species does not Representation within c "4" : number of site oc number of •• ••

recorded

not

Species	Geographical Range	Geogr Ra <100km	Geographical Range <100km 100-160km	Conserv -ation Status	Catchments M C SC ND	Catchments C SC NI	ND
Acacia anomala	Chittering Valley - Bickley			6		-	1
Acacia aphylla	Helena Valley - Spencers Brook			Ч			
+ Acacia barbinervis	Bullsbrook - Coolup		120	ပ	-	9	-
Acacia horridula	Helena Valley - Serpentine	60		ı		<i>i</i>	
Acacia subflexuosa	Jarrahdale- W of Cuballing		105	ı			
Anthocercis gracilis	Mundaring	×		ŀ			
+ Aotus cordifolia	Gidgegannup - Dwellingup		105	ı	1	1	1
Astroloma foliosum	Carmel	×		1			

28.

	Geographical Range	<l< th=""><th>Geographical Range <100km 100-160km</th><th>-ation Status</th><th>Catc M C</th><th>Catchments C SC N</th><th>ND</th></l<>	Geographical Range <100km 100-160km	-ation Status	Catc M C	Catchments C SC N	ND
Baumea arthrophylla Chi Beaufortia purpurea Kal + Billardiera drummondiana Kal var. collina	Chidlow - Bayswater Kalamunda - Toodyay Kalamunda - Mundaring	45 30 10		100	2		1 .
Billardiera parviflora Ser var. guttata + Boronia crenulata Mun var. gracilis	Serpentine Mundaring - Banksiadale	x 85		ပပ	1		2
tenuis Hel	Helena Valley-Oakley Dam above Pinjarra	20		-9			
 Calothamnus rupestris Red Centrolepis inconspicua Arma Conospermum huegelii Mogu Conostylis setosa Bind Craspedia pleiocephala Woon 	Red Hill - Boyagin Rock Armadale - SE of Pingelly Mogumber - Serpentine Falls Bindoon - Jarrahdale Wooroloo - Guildford	35	105 140 155 105	00101	1 1 0 1 2 10	20	21 -
Darwinia pimelioides Red Diplolaena andrewsii Hele Drakaea elastica Lesn + Dryandra praemorsa Clac + Eucalyptus laeliae Hele	Red Hill Helena Valley Lesmurdie - Mahogany Creek Clackline - Dwellingup Helena Valley - Harvey	10 × 20	120 135	<mark>с с</mark> т т т	с I 1 Ц	ı ما	10

X

SPE	
<u>P</u>	
0	
₩.	
C)	
RESTRICTED	
Щ	
2	
AND	
RARE	
	4
	3
	1
m	1
	1
IABLE	A the second sec
	1
	-
	1

		Geogra	Geographical	Conserv				
Species	Geographical Range	<pre>Ka <100km</pre>	Range <100km 100-160km	-ation Status	MCa	Catchments 1 C SC N	sc	S
Gastrolobium acutum Helena	Helena Valley - Armadale	30				1	1	1
+ Gastrolobium epacridoides	Moore River - Helena Valley		105	ı	H			1
Gastrolobium tricuspidatum	Boddington - Cannington		145	ပ				
+ Grevillea drummondii	Bolgart - Shannon River		>160	6-	1	ı	ī	I
var. pimelioides					13	ı	ı	1
Hakea crassinervia	Bickley – York	65		ı				
Hakea cristata	Helena Valley - Wooroloo	30		ı				
Hakea myrtoides	Helena Valley	5		•				
Halgania corymbosa	Gidgegannup - Gosnells	35						
Haloragis tenuifolia	Midland - Wooroloo	35		ł				
Hibbertia lasiopus	New Norcia – Kalamunda		115	•				
+ Hibbertia nymphaea	Helena River - Serpentine River	50			I	1	∞	4
+ Hibbertia pilosa	Dwellingup; Margaret River		155	ı	17	ŝ	54	13
Jacksonia gracilis	Perth - E of Mandurah	70		ł				
+ Lasiopetalum bracteatum	Helena Valley	10		- <mark>-</mark> -	ı	4	,	
Lasiopetalum cardiophyllum	Boddington	40		ı				
+ Lasiopetalum glabratum	Mt. Cooke - York	80		ı	ı		11	,
Lasiopetalum membranaceum	Dwellingup - Capel		115	ပ				
Lepyrodia heleocharoides	Helena Valley	×		ı				
+ Lepyrodia sp. A.	W of Beverley - Harvey area		120	ı	ı	-		1

29.

30.

Undråya acuffolia Helena Valley - Popanyfuning 15 - 1 - Immundra spartex Ammadale X 15 - 1 - Parsonsia displanophicha Rogumber - Helena Valley 105 - 1 - - Parsonsia displanophicha Rogumber - Helena Valley 105 - 1 - - Parsonsia displanophicha Ref Hill - Gosnells X X - - - Parsonsia displanoticha Ref Hill - Gosnells X - - - - - Petrophile biloba Erfolic Enfolice Enfolice Enfolice Enfolice - 1 - - Stand Petrophile Biloban Fine - - - 1 - - Stand Fertuption Helena Valley - Leanundie 20 10 -	operies	Geographical Range	Geographical Range <100km 100-160km	Conserv -ation Status	Catchments M C SC N	nts ND	
Microcorys longifolia Mogumber - Helena Valley 105 - 1		alley -		1 0			
Parsonsia diaphanophleba Colup x - <td< td=""><td></td><td>- Helena</td><td>105</td><td>ı</td><td>1</td><td></td></td<>		- Helena	105	ı	1		
Patersonia babianoides Carmel x - - 1 - - Petrophile biloba Red Hill - Gosnells 30 - <	Parsonsia diaphanophleba	Coolup	×	j.			
Petrophile biloba Red Hill - Gosnells 30 - - Pithocarpa achilleoides E of Mannamal - Wooroloo 55 - - Restio stenostachus Gingin - Canning River 90 130 - - Senecio gilbertii Bindoon - York 90 130 - - - Senecio jeucoglossus Perth - Harvey 25 0 - - - Synaphea primata Millendon - Gosnells 10 13 - - - Synaphea primata Millendon - Kalamurda 25 6C 1 - 3 Synaphea primata Millendon - Kalamurda 60 - - - - Synaphea primata Millendon - Kalamurda 60 - - - 3 Templetonia drumondii Bindoon - Work 70 C 1 - 3 Tetratheca similis E of Bindoon - Work 70 C 1 - 3 Tetratheca similis E of Bindoon - Work 70 C 1 - 3 Tetratheca similis E of Bindoon - Work 105 - - - - Tetratheca similis E of Bindoon - Work 70<	Patersonia babianoides		×ç	1	ı		
Restio stenostachyus Gingin - Caming River 80		sne -	30 75	1 1	I		
Senecio gilbertii Bindoon - York 90 - - - - Senecio leucoglossus Perth - Harvey 130 - - - Stylidium rigidifolium Helena Valley - Lesmurdie 10 - - - Synaphea acutiloba Helena Valley - Cannington 25 - - - Synaphea pinnata Millendon - Gosnells 35 6C 1 - Templetonia drummondi Bindoon - Kalamunda 60 - - - Terratheca nulda Wooroloo - Canning River 45 - - - Tetratheca similis E of Bindoon - W of Brookton 105 - - - Tetratheca similis E of Bindoon - W of Brookton 105 - - - Tetratheca similis E of Bindoon - W of Brookton 105 - - - Tetratheca similis E of Bindoon - W of Brookton 105 - - - Tetratheca similis E of Bindoon - W of Brookton 105 - - - Tetratheca similis E of Bindoon - W of Brookton 105 - - - Pacters E of Bindoon - W of Brookton 105 - -	Restio stenostachyus	- Canning	80				
serecto Faccofissus Perth - Harvey Serecto Faccofissus Perth - Harvey Synaphea acutiloba Helena Valley - Lesmurdie 10	iittadlin oicean		06	1			
Stylidium rigidifolium Helena Valley - Lesmurdie 10 25 - 25 5 5 5 5 5 5 5 5 5 5 5 5 5 5 5 5		: 1		ı		4	
Synaphea acutiloba Helena Valley - Cannington 25 - Synaphea pinnata Millendon - Gosnells 35 60 Templetonia drummondii Bindoon - Kalamunda 60 - Terratheca nuda Mooroloo - Canning River 45 C 1 - Tetratheca pilifera Helena Valley - York 70 C 1 - 3 Tetratheca similis E of Bindoon - W of Brookton 105 - - - - 3 Tetratheca similis E of Bindoon - W of Brookton 105 - - - - 3 Tetratheca similis E of Bindoon - W of Brookton 105 - - - - 3 Tetratheca similis E of Bindoon - W of Brookton 105 - - - - 3 Tetratheca similis E of Bindoon - W of Brookton 105 - - - - 3 Tetratheca similis E of Bindoon Metera And RESTRICTED SPECIES - - - - - - 3 Thomasia glutinosa Clackline 60 - - - - - - - - - - - - -		Valley -	10	ı			
Synaphea pinnata Millendon - Gosnells 35 60 Templetonia drummondii Bindoon - Kalamunda 60 - 7 7 1 - 3 Terratheca nuda Wooroloo - Canning River 70 0 0 0 0 0 0 0 0 0 0 0 0 0 0 0 0 0 0	Synaphea acutiloba	Valley -	25	1			
Templetonia drummondii Bindoon - Kalamunda 60 - - 1 - 3 Tetratheca nuda Wooroloo - Caming River 70 C 1 - 3 Tetratheca pilifera Helena Valley - York 70 C 1 - 3 Tetratheca similis E of Bindoon - W of Brookton 105 - - - Tetratheca similis E of Bindoon - W of Brookton 105 - - Tetratheca similis E of Bindoon - W of Brookton 105 - - Tetratheca similis E of Bindoon - W of Brookton 105 - - Tetratheca similis E of Bindoon - W of Brookton 105 - - Tetratheca similis E of Bindoon - W of Brookton 105 - - Table 3. MAR AND RESIRTCTED SPECIES - - - - Trymalium angustifolum Geographical Range Clockm 100-160km Status - - - Trymalium angustifolum Morea - Helena Valley 70 C C - Verticordia fimbrilepis E of Caming River × - - Mahlenbergia stricta Mt. Cooke area X - - <td></td> <td>1</td> <td>35</td> <td>ec</td> <td></td> <td></td>		1	35	ec			
Tetratheca nuda Wooroloo - Caming River 45 C 1 - 3 Tetratheca similis E of Bindoon - W of Brookton 70 C C 1 - 3 Tetratheca similis E of Bindoon - W of Brookton 105 - - Tetratheca similis E of Bindoon - W of Brookton 105 - - Tetratheca similis E of Bindoon - W of Brookton 105 - - Tetratheca similis E of Bindoon - W of Brookton 105 - - - Tetratheca similis E of Bindoon - W of Brookton 105 - - - Tetratheca similis E of Bindoon - W of Brookton 105 - - - Decies Geographical Range Range -<	Tomnlotonia drummondii	I	60	ı			
Tetratheca pilifera Helena Valley - York 70 C C Tetratheca similis E of Bindoon - W of Brookton 105 -		ł	45	ပ	•	۰ ۳	
theca similis E of Bindoon - W of Brookton 105 -	Tetratheca	Vall	70	U			
TABLE 3. RARE AND RESTRICTED SPECIES TABLE 3. RARE AND RESTRICTED SPECIES TABLE 3. RARE AND RESTRICTED SPECIES Geographical Geographical Geographical Range Geographical Range Geographical Range Geographical Range Geographical Range Canceria Clackline - Gosnells 70 C a glutinosa Clackline - Gosnells 70 C Itum angustifolium Muchea - Helena Valley 45 - Altimota X 70 C Clackline - Gosnells 70 C Altimota X 70 C Altimota X 70 C Coldia fimbrilepis E of Canning River X - Colspan= 2 Clackline - Gosnells <th colsp<="" td=""><td></td><td>indoon - W of</td><td>105</td><td>1</td><td></td><td></td></th>	<td></td> <td>indoon - W of</td> <td>105</td> <td>1</td> <td></td> <td></td>		indoon - W of	105	1		
sia glutinosa Clackline - Gosnells Geographical Conserv sia glutinosa Clackline - Gosnells <100km 100-160km Catchment sia glutinosa Clackline - Gosnells 70 C C notus fastigiatus Kalamunda 70 C C C lium angustifolium Muchea - Helena Valley 45 - - - cordia fimbrilepis E of Canning River X - - - - mbergia stricta Mt. Cooke area X - - - - -		DADE					
Geographical Range Geographical Conservance Geographical Range -ation Geographical Range -ation Sia glutinosa Clackline - Gosnells notus fastigiatus Clackline - Gosnells notus fastigiatus Kalamunda lium angustifolium Muchea - Helena Valley Muchea - Helena Valley 45 cordia fimbrilepis E of Canning River nbergia stricta Mt. Cooke area Chittering - Serpentine 105		3. RARE					
Clackline - Gosnells 70 Kalamunda × Muchea - Helena Valley 45 E of Canning River × Mt. Cooke area × 105 Chittering - Serpentine 105	Species		a r		Catchme M C SC	nts ND	
pis E of Canning River × × Mt. Cooke area × 105 Chittering - Serpentine 105	Thomasia glutinosa Thysanotus fastigiatus Trymalium angustifolium	u di di	70 × 45	υUI			
Mt. Cooke area Chittering - Serpentine	Verticordia fimbrilepis	E of Canning River	×	ı.			
Chittering - Serpentine	Wahlenbergia stricta	ke	×	•			
	Vanthocia cn		105	U			

2

31.

Xanthosia sp. (aff. fruticulosa)

4

Gastrolobium epacridoides :

This species was recorded once at Mundaring, near a transect. This represents an extension of its known range, but does not change its restricted category of 100-160km. . This also suggests that it is relatively uncommon.

Grevillea drummondii var. pimelioides :

There are two varieties, but only one is considered rare, with the variety collected in this botanical survey (var. <u>pimelioides</u>) not being considered rare. However, as the species as a whole appears on the gazetted rare list, and hence is covered by legislation, it is still recognized as rare.

This species was recorded 13 times, although only within the Mundaring project site. This number of occurrences would suggest that this variety is not rare, but may have a restricted distribution.

Hibbertia nymphaea :

This species occurred eight times at South Canning, which is within its known geographical range.

Hibbertia pilosa :

This species was recorded 87 times, and occurred in all project sites. This species is currently undergoing taxonomic revision, so it is difficult to comment on its geographical range. The entity currently called <u>Hibbertia</u> <u>pilosa</u> now has a range of >160 km because of recordings made during this botanical survey.

Lasiopetalum bracteatum :

This species was recorded four times at Canning. This represents a geographical extension of this rare species, but does not change its restricted category of <100 km.

Lasiopetalum glabratum :

This species occurred 11 times within the South Canning site. No change to its geographical range occurred as a result of this survey.

Lepyrodia sp. (A) :

This species was only recorded once in this study, at Canning. Although this species has a geographical range of 100-160 km it appears to be relatively uncommon.

Microcorys longifolia :

This species occurred once in the botanical survey, at Mundaring. The current study has extended its range, but not changed its restricted category of 100-160 km.

Petrophile biloba :

This species was recorded once at Mundaring. Observations appear to indicate that it is relatively uncommon within its restricted range of < 100 km.

Senecio leucoglossus :

This species occurred four times in the botanical survey at North Dandalup, which is within its known geographical range. This species resembles an introduced species, so that its status may relate to inadequate collections.

Tetratheca nuda :

This species occurred four times within the Mundaring and South Canning project sites. No change to its geographical range was observed as a result of this survey.

As a result of the botanical survey the geographical distribution of a range of species has been extended (Table 4).

Table 4: Summary of Geographical Distribution Changes Noted as a Result of Botanical Survey

Species	Conservation Status	Comments
Boronia defoliata	-	Extension in range
Conostylis setosa	Restricted	Extension in range
Dodonaea coccinea	-	May have been planted
Gastrolobium epacridoides	Restricted	Extension in range
Hibbertia pilosa	Restricted	Extension in range
Hypocalymma cordifolium	-	Extension in range
Lasiopetalum bracteatum	Gazetted Rare	Extension in range
Microcorys longifolia	Restricted	Extension in range
Platysace tenuissima	-	Extension in range
	-	

A review of Western Australian Herbarium records and literature indicated that a total of 66 rare or restricted species could be expected in the region. A review of the results indicated 20 of these were recorded and observed during the botanical survey (Table 5). The differences in expected and observed is predictable as not all of the landscape and resulting plant communities were sampled (as they are not all likely to be influenced by the proposed projects), while others would not be expected to occur in the project site areas (e.g. the species which are known to be restricted to the Darling Scarp).

Table 5: Summary of Rare and Restricted Species Recorded in Botanical Survey

2 Gazetted Rare Species were recorded:

Grevillea drummondii (see comments above regarding varieties) Lasiopetalum bracteatum _____

6 Geographically Restricted Species (<100 km) were recorded: Billardiera drummondiana var. collina Boronia crenulata var. gracilis Hibbertia nymphaea Lasiopetalum glabratum Petrophile biloba Tetratheca nuda

12 Geographically Restricted Species (>100 km, <160km) were recorded: Acacia barbinervis Aotus cordifolia Calothamnus rupestris Conospermum huegelii Conostylis setosa Dryandra praemorsa Eucalyptus laeliae Gastrolobium epacridoides Hibbertia pilosa Lepyrodia sp. (A) Microcorys longifolia Senecio leucoglossus

35.

6.4 Site-vegetation Types

The evaluation of the impact of the four alternative water resource developments on the vegetation complexes has been done on a regional level, and in fact, would not have been sufficiently precise at a more detailed level, as most of them contain only two to four vegetation complexes.

At the next level of detail, when the site-vegetation types comprising the vegetation complexes are considered, examination of a single proposal at a time became imperative for two reasons:

- a)
- b)

For these reasons, each of the four main options will be examined separately to determine if the site-vegetation types contained within it differ significantly from the standard types described by Havel (1975 a,b) and used subsequently in the delineation and description of reserves within the forested region by Heddle et al. (1980b). This will be followed by the assessment of the various levels of inundation on the site-vegetation types, again separately for each main option. Ultimately the impacts will be summarized at the regional level.

In view of the applied nature of this study, its clearly defined objectives and the finite resources made available for it, the expansion of Havel's definition of site-vegetation types has been limited to those types most likely to be affected by the four engineering options, namely the lowland types A, B, C, E, Q, W, X and Y and their derivatives. In addition, as the level of information on the rocky slopes and outcrops is generally poorly covered in the literature, a series of analyses were undertaken to characterize and expand the definition of the R and G sitevegetation types defined by Havel (1975 a,b).

As virtually the only published information on the floristic classification of the vegetation of the region is that of Heddle et al. (1980a) and Havel (1975a,b), Havel's indicator species, together with some additional species and one additional type (X) were built into the field recording sheet. The first step in the analysis of data was the allocation of the observations made along

There is no map of site-vegetation types for the whole region.

Parallel evaluation of all four alternative proposals at several levels of inundation would be too complex.

the transects into Havel's site-vegetation types. It can be viewed as the extension of identification from individual species to a set of species occupying a site. In order to assess to what degree the allocation reflected the data, the observations belonging to a type, or group of types, were summed up across the entire damsite using a modification of the OMNIS programme (App. F6). This gave the summation of the occurrence of each species within a type within a damsite. The number of occurrences could then be compared with the total number of observations within the particular group (class), to give an assessment of how well the preliminary allocation reflected the survey data. On the whole the correspondence was very good at the level of the common indicator species, whose number of occurrence closely matched the number of observation within the group. This approach however proved less appropriate to the rarer species, whose total number of occurrences on the whole damsite was often less than the number of observations falling within a single grouping. A supplementary approach, based on the EXCEL programme, was used for a number of representative transects in a way that closely approximates the Zurich-Montpellier approach to vegetation classification, namely progressive restructuring of the species record to obtain maximum similarity in the species grouping, and hence the finest possible definition of the association and ecological amplitude of individual species.

The following patterns emerge at regional level.

Туре А

As defined by Havel, site-vegetation type A is characteritic of broad, sandy valley heads in medium to low rainfall areas. Within the scope of the present survey it occurs only in the South Canning area, as the Mundaring project area is too dissected, and the North Dandalup and Canning areas are confined to the high rainfall zone near the Darling Scarp. However a variant, AQ, is important though not extensive in the Mundaring area. Within the South Canning area, the type occurs in the original form, as well as in the variant AY, already described by Havel (1975b) and the variants AB, AC, AW and AX. The latter was defined by Mattiske and Associates (1983) in a study of valley systems in the Northern Jarrah Forest. Of these AY, AC, AQ, AW and AB are merely intermediates between the parent types, but AX is a new, and more extreme type requiring in-depth treatment. Havel's original list of indicators for type A can be expanded by <u>Conostylis serrulata</u>, <u>Petrophile longifolia</u>, <u>Kunzea recurva</u>, <u>Verticordia huegelii</u>, <u>Hakea prostrata</u>, and <u>Elythranthera</u> <u>emarginata</u>.

For type AX, associated with depressions and drainage lines within the broad flats, the additional species are <u>Melaleuca viminea</u>, <u>Melaleuca polygaloides</u>, <u>Eucalyptus rudis</u>, <u>Leptocarpus aristatus</u>, <u>Drosera gigantea</u>, <u>Polypompholyx tenella</u>, <u>Philydrella pygmaea</u>, <u>Hakea incrassata</u>, <u>Hakea sulcata</u>, <u>Stylidium emarginatum</u>, <u>Stylidium pulchellum</u>, <u>Schoenus nanus</u>, <u>Chrysocoryne pusilla</u> and <u>Restio</u> tremulus.

In addition to the indicators of types A and B, the following species are associated with, but not necessarily confined to type AB; namely - <u>Hibbertia stellaris</u>, <u>Eriostemon spicatus</u>, <u>Tetraria</u> <u>octandra</u>, <u>Drosera menziesii</u>, <u>Stylidium junceum</u>, <u>Gompholobium</u> <u>aristatum</u>, <u>Sphaerolobium scabriusculum</u>, <u>Conostylis psyllium</u>, <u>Drosera leucoblasta</u>, <u>Drosera platystigma and Hibbertia aurea</u>.

The most significant additions to the list of species for type AC are <u>Eucalyptus rudis</u>, <u>Caesia parviflora</u>, <u>Acacia divergens</u>, <u>Hibbertia nymphaea</u>, <u>Melaleuca viminea</u>, <u>Melaleuca polygaloides</u>, <u>Leucopogon australis</u>, <u>Velleia trinervis</u>, <u>Stylidium canaliculatum</u>, <u>Viminara juncea and Baumea vaginalis</u>.

Types AW and AY, occurring at the transition between the swampy flats and the adjacent lower slopes, have in addition to indicators of types A, W and Y, the following species: <u>Xanthorrhoea preissii</u>, <u>Loxocarya fasciculata</u>, <u>Dryandra nivea</u>, <u>Drosera gigantea</u>, <u>Kunzea recurva</u>, <u>Melaleuca polygaloides</u>, <u>Neurachne alopecuroidea</u> and <u>Hakea</u> <u>prostrata</u>. Many of these species have a wide ecological amplitude, but the overall combination is quite distinct.

Type W

Type W was defined as a transitional type between the wet valley floors and the drier slopes, developed on sandy loam with a tendency for waterlogging in winter. In this survey it has been recorded not only in its normal form, but also in combination with the types that occur both below and above it, such as AW, CW, HW, PW, WG, WQ, WR, WS, WY and WZ.

Type W has a solid group of species which have a high level of

occurrence in all four project sites. These are Eucalymptus calophylla, Eucalyptus marginata, Eucalyptus patens, Baeckea camphorosmae, Xanthorrhoea preissii, Macrozamia riedlei, Hypocalymma angustifolium, Lepidosperma tenue, Acacia pulchella, Tetraria octandra and Hakea lissocarpha. Most of these are indicators of the type as defined by Havel (1975a). However. some of Havel's indicators, such as Lepidosperma angustatum, Synaphea petiolaris and Mesomelaena tetragona were found less consistently, particularly in the Mundaring and Canning areas, reflecting the paucity of sandy soils in these strongly dissected landscapes. Numerous other species were found to be associated, though not necessarily restricted to this type, such as Stylidium bulbiferum, Phyllanthus calycinus, Acacia pulchella, Neurachne alopecuroidea, Scaevola striata, Hibbertia hypericoides, Conostylis setigera, Lechenaultia biloba, Hakea prostrata, Bossiaea ornata and Loxocarya flexuosa. Other species are locally but not regionally associated with the type, such as Acacia saligna, Hibbertia huegelii, Conostylis setosa, Stylidium junceum, Ptilotus manglesii, Helipterum cotula, Leucopogon nutans, Petrophile squamata, Eucalyptus megacarpa, Hibbertia amplexicaulis, Gastrolobium calycinum, Dillwynia sp. (A), Cryptandra arbutiflora, Stackhousia huegelii, Gonocarpus cordiger, Xanthosia huegelii, Xanthosia candida, Hemiandra pungens, Hibbertia pilosa and Astroloma pallidum.

The more significant variants of type W are:

- a) WG in the Helena (M/H) complex in North Dandalup, with <u>Eucalyptus laeliae</u>.
- b) WQ and WP in the Murray-Bindoon (L/M) complex at Mundaring with the variety of <u>Grevillea</u> drummondii.
- WS, which is strongly developed on the margins of the Yarragil (Max. Swamp) complex in South Canning.
- d) WP in the Yarragil (Min. Swamp) complex in the North Dandalup with <u>Boronia crenulata</u> var. gracilis.

Type Y

Type Y is the main site-vegetation type of the Pindalup-Yarragil (L/M) vegetation complex in the South Canning project area. It occupies the floors and lower slopes of mildly sloping broad valleys. It generally contains within it the phreatic and swampy vegetation of types AC, AX and AY. It also occurs, to a much lesser extent, on the terraces and lower slopes within the Murray-

Bindoon (L/M) complex in the Mundaring project area, and is completely absent from the Canning and North Dandalup areas.

It is dominated by <u>Eucalyptus wandoo</u>, with some admixture of <u>Eucalyptus patens</u>. In addition to the indicators defined by Havel (1975a), the following species also occur at high to moderate levels within it: <u>Grevillea bipinnatifida</u>, <u>Hibbertia commutata</u>, <u>Synaphea petiolaris</u>, <u>Xanthorrhoea preissii</u>, <u>Dryandra nivea</u>, <u>Gompholobium marginatum</u>, <u>Cryptandra arbutiflora</u>, <u>Pimelea imbricata</u> var. <u>piligera</u>, <u>Stylidium bulbiferum</u>, <u>Neurachne alopecuroidea</u>, <u>Lechenaultia biloba</u>, <u>Tetraria octandra and Hakea prostrata</u>. Locally but not regionally common species are <u>Ptilotus manglesii</u>, <u>Macrozamia riedlei</u>, <u>Phyllanthus calycinus</u>, <u>Patersonia juncea</u>, <u>Calytrix depressa</u>, <u>Trachymene pilosa</u>, <u>Lobelia rhytidosperma</u>, <u>Velleia trinervis</u>, <u>Podolepis gracilis</u>, <u>Waitzia paniculata</u>, <u>Danthonia setacea</u>, <u>Drosera gigantea</u> and <u>Hibbertia rhadinopoda</u> (formerly Hibbertia lineata).

Because of its central position in the eastern valleys, type Y forms many combinations with adjacent types, such as CY and AY near the streams and YM, YQ, YL and WY on the lower slopes.

Туре Е

Type E is a transitional type between the mild laterite-mantled slopes and swampy valley floors of the Yarragil (Max. Swamps) and Pindalup-Yarragil (L/M) vegetation complexes. As such it shares some of the features of both complexes. This is reflected in the set of indicator species and in the underlying soils, which are generally sandy gravels or gravelly sands, wet in winter but dry in summer. Within this survey it was only found on the periphery of the South Canning project area, as the other areas are too strongly dissected.

The main species found within this type and its derivatives (CE, EH) are <u>Eucalyptus marginata</u>, <u>Eucalyptus patens</u>, <u>Baeckea</u> <u>camphorosmae</u>, <u>Grevillea wilsonii</u>, <u>Hakea ruscifolia</u>, <u>Lepidosperma</u> <u>angustatum</u>, <u>Patersonia rudis</u>, <u>Synaphea petiolaris</u>, <u>Pericalymma</u> <u>ellipticum</u>, <u>Xanthorrhoea preissii</u>, <u>Loxocarya fasciculata</u>, <u>Styphelia</u> <u>tenuiflora</u>, <u>Conostylis psyllium</u>, <u>Patersonia pygmaea</u>, <u>Dryandra</u> <u>nivea</u>, <u>Pimelea suaveolens</u>, <u>Dampiera linearis</u>, <u>Neurachne</u> <u>alopecuroidea</u>, <u>Tetraria octandra</u>, <u>Daviesia decurrens</u>, <u>Daviesia</u> <u>rhombifolia</u>, <u>Grevillea synapheae</u>, <u>Ptilotus manglesii</u>, <u>Laxmannia</u> <u>sessiflora and Haemodorum laxum</u>. Some of these are the indicators as defined by Havel, others are additional species defined through the present study.

Type E has been strongly affected by the dieback disease, as it combines the presence of many susceptible species with edaphic and topographic conditions favouring the pathogen (<u>Phytophthora cinnamomi</u>).

Type Q

Type Q is the most characteritic site-vegetation type of the Murray (M/H) vegetation complex. It occupies the valley floors and lower slopes of valleys in the high rainfall zone, particularly on red earths developed from basic rocks. It is absent, in its original form, from the south-eastern section of South Canning, and occurs mainly in the form of drier derivatives such as MQ, QZ and YQ in the Mundaring project area.

Not all of Havel's (1975a) indicators occur throughout the full range of occurrence of type Q. Acacia extensa, Chorizema ilicifolium, Leucopogon propinquus and Pteridium esculentum are largely absent from the drier eastern projects areas (Mundaring, eastern South Canning). On the other hand a considerable number of additional species is associated with the type, such as Clematis pubescens, Hibbertia hypericoides, Xanthorrhoea preissii, Boronia fastigiata, Acacia pulchella, Xanthorrhoea gracilis, Hibbertia pilosa, Pentapeltis peltigera, Stylidium amoenum, Tetrarrhena laevis, Dryandra nivea, Hibbertia commutata and Hibbertia amplexicaulis. Species locally but not regionally associated with the type are the variety of Grevillea drummondii, Diplolaena drummondii var. microcephala, Logania serpyllifolia and Tetratheca hirsuta.

The drier eastern derivatives (MQ, YQ and QZ) have a strong development of such indicators as <u>Macrozamia</u> <u>riedlei</u>, <u>Phyllanthus</u> <u>calycinus</u> and <u>Trymalium</u> <u>floribundum</u>, as well as <u>Diplolaena</u> <u>drummondii</u> var. microcephala and Lechenaultia biloba.

Type C

The type C was described by Havel (1975a) primarily from Yarragil and Murray type valleys. It occurs within the western project areas (Canning and North Dandalup) primarily as types CQ and CR. The former is associated with non-rocky valley floors and lower slopes, the latter with rocky sites. In the South Canning area the CQ and CR are confined to the north-western section, being replaced by AC, CW and CY in the south-eastern sector. Havel's list of indicator species for type C can be expanded by the inclusion of <u>Melaleuca</u> <u>rhaphiophylla</u>, <u>Acacia extensa</u>, <u>Acacia alata</u>, <u>Lepidosperma</u> <u>tetraquetrum</u>, <u>Lepidosperma longitudinale</u>, <u>Gahnia trifida</u>, <u>Grevillea</u> <u>diversifolia</u>, <u>Oxylobium linarifolium</u>, <u>Acacia divergens</u>, <u>Baumea</u> <u>vaginalis</u>, <u>Thomasia paniculata</u>, <u>Billardiera variifolia</u> and <u>Paraserianthes lophantha</u>. The additional species for type CR are summarized in Appendix D.

Type CQ, which is the most common variant in this study contains the additional species: <u>Xanthorrhoea preissii</u>, <u>Acacia pulchella</u>, <u>Acacia divergens</u>, <u>Asterolasia pallida</u>, <u>Billardiera variifolia</u>, <u>Aotus cordifolium</u>, <u>Gonocarpus benthamii</u>, <u>Dampiera hederacea</u>, <u>Hypocalymma cordifolium</u>, <u>Paraserianthes lophantha</u>, <u>Conostylis</u> <u>aculeata</u>, <u>Lepidosperma leptostachyum</u>, <u>Xanthosia candida</u> and in case of North Dandalup River, <u>Banksia littoralis</u> var. <u>seminuda</u>.

Types CW and CY, which mainly occur in central and south-eastern portion of the South Canning project area, are not so much true intermediates as narrow phreatic bands next to the streams surrounded by broader bands of type W and Y.

Enclosed within the vegetation type C is the aquatic vegetation of the streams and pools, such as <u>Villarsia albiflora</u> and <u>Triglochin</u> <u>procera</u>. The only observed occurrence of the liverwort (<u>Anthoceros</u> sp.) can also be placed here, as it was found under an overhanging bank in North Dandalup River.

Types R and G

The analyses separated out a range of R and G types. The results for each project area are summarized in Appendix D. Several trends became apparent from the analyses between results at the four project areas.

A range of communities were defined on the granite outcrops and associated shallow soils from herbfields, through heaths to woodlands. It was of interest to note that the heaths and woodlands reflected regional trends. For example, the Rock Sheoak (<u>Allocasuarina huegeliana</u>) was recorded on the rocky slopes in the Mundaring project area; while the <u>Eucalyptus laeliae</u> occurred on the dissected steeper slopes in the North Dandalup project area,

although it is known to spread northwards and eastwards through the Canning catchment onto the Mt. Cooke monadnock. Similarly the Wandoo dominated the R and G types at Mundaring, so reflecting the Murray-Bindoon (M/L) vegetation complex as defined by Heddle et al. (1980a).

The eastern rock outcrops were separated from the western types by the differences in composition of the shrub storey. The indicators of Darling Scarp and Helena surface are lacking in the drier intermediate rainfall zone covering the proposed South Canning project area. Further, some of the species recorded in the eastern section of the Northern Jarrah Forest are only represented in the South Canning project area. Consequently it was necessary to subdivide types of G and R (and their derivatives) primarily on floristic differences, rather than the obvious structural differences. These results are expanded in the sections for specific project areas.

The remaining types of R and G tended to be intermediates of nearby communities (e.g. WR, DR, LG, MG, RS). These are summarized in Appendix D for the respective project areas.

6.5 Vegetation Complexes

The only published detailed vegetation maps covering the entire region are the maps of the vegetation complexes prepared by Heddle, et al. (1980a) for the Atlas of Natural Resources Darling System Western Australia. These were published at the scale of 1:250,000 but the original drafts of the maps were prepared and subsequently digitized by the Darling Range Study Group, at the scale of 1:50,000. It is at this scale that the comparison of the alternative proposals will be made, as it is at this scale that the evaluation of representation of various vegetation complexes was originally quantified by the Darling Range Study Group and subsequently updated by the Forests Department for the Reserves Review Committee (1984). The most recent updating of the data base was carried out by Mr G. Mauger of the Water Authority of Western Australia, giving the various vegetation complexes affected by the four alternative dam proposals at the maximum levels (Table 6a).

The significance of the impact will be assessed by establishing an index of the adequacy of representation of the various vegetation complexes within the existing system of reserves (Table 6b), and

using this to adjust the absolute impact in terms of the area of each vegetation complex that would be inundated (Fig. 10). Finally an assesssment will be made of the degrees of disturbance, and hence the quality of preservation, of the areas to be inundated, using the information collected during the surveys and that provided by the Department of Conservation and Land Management.

6.6 Assessment of Impact on Vegetation Complexes

6.6.1 Absolute Impact.

The main vegetation complexes to be affected by the four dam proposals are summarized in Table 6.

Table 6a: Impact Assessment of Proposed Dams on Vegetation Complexes

Vegetation Complexes	Mundaring	Canning	South Canning	North Dandalup
Murray (M/H)	_	98.9	37.4	80.7
Murray-Bindoon (L/M)	98.5	-	-	_
Yarragil (Max.Swamp)	-	-	26.7	-
Swamp	-	-	18.6	-
Yarragil (Min. Swamp)	-	-	-	12.4
Pindalup-Yarragil (L/	M) -	-	10.7	-
Dwellingup-Hester (H)	-	_	_	6.8
Dwellingup (M/H)	Minor	Minor	6.1	-
Helena (L/M)	0.6	-	-	-
Dwellingup-Yalanbee (L/M)			
	0.9	-	-	-
Helena (M/H)	-	-	-	Minor
Cooke			Minor	

In terms of the number of vegetation complexes affected by the four proposals, South Canning has the greatest impact. At the lowest level under consideration, it affects mainly Murray (M/H) ad to a lesser degree Yarragil (Max. Swamp), Swamp and Dwellingup (M/H). At lower optimum, the impact extends to Pindalup-Yarragil (L/M) and

Percentage Land Surface of Proposed Dams

at the maximum level it extends slightly to Cooke and, if the powerline relocation is considered, to Dwellingup-Yalanbee (L/M).

The next highest impact in terms of number of vegetation complexes is that of Mundaring and North Dandalup. At small rising level, the main impact of Mundaring is on Murray-Bindoon (L/M), and to a lesser degree on Helena (L/M) and Dwellingup (M/H). At maximum level Dwellingup-Yalanbee (L/M) will also be affected. The relocation of roads, which will be a prominent feature of this proposal, will affect all four complexes. The impact of the North Dandalup dam includes Murray (M/H) and Yarragil (Min. Swamp) at the lowest level, rising to include Dwellingup-Hester (H) at maximum level. The construction of the spillway will affect Helena (M/H) to a minor degree.

The impact of the raising of the Canning Dam is the lowest, being restricted to the Murray (M/H) and Dwellingup (M/H) complexes, though one of the transects suggest that at maximum level inundation may just begin to affect Yarragil (Min. Swamp).

6.6.2 Representation of Vegetation Complexes in Existing Reserves

The only quantitative information available (Darling Range Study Group, Reserves Review Committee, Department of Conservation and Land Management) covers the main forested region, that is the areas originally designated as Management Priority Areas for the Conservation of Flora and Fauna, and the Serpentine National Park. This appears adequate for the Canning and South Canning catchments, but in the cases of North Dandalup and Mundaring additional consideration will need to be given to other National Parks and Reserves occurring on the periphery of the region, using information contained in the System 6 Report (Environmental Protection Authority, 1983).

The coding scale for the adequacy of representation has been developed as an amplification of international standards, which consider 5-10% of the total area represented in reserves as just adequate. A significant proportion of the vegetation complexes fall below this level and some have very low levels of representation. The lower end of the range has therefore been halved and then halved again, e.g. 5% to 2.5%, 2.5% to 1.25 and below 1.25%. At the other end of the scale, the range has been obtained by doubling, e.g. 10-20%, and above 20%.

Veg	etation Complex	% Representation in Reserve
1.	0-1.25% Completely inadequate repres	sentation
	Helena (L/M)	-
	Williams River	-
	Loudon	0.23
	Cardiff	-
	Forrestfield	
2.		
	Darling Scarp	1.53
3.	2.5-5% Less than adequate Michibin	2 40
	Wilga (L/M)	3.49 3.81
	Muja	4.32
		+.JL
4.	5-10% Just adequate	
	Yarragil Min Swamps (M/H)	5.74
	Collie	5.88
	Dwellingup (H)	6.03
	Coolakin (L)	7.49
	Murray (L/M)	8.70
	Murray (M/H) before Ministerial ruling	
5.	10-20% Ample	
	Yarragil Max Swamps (M/H)	12.45
	Dwellingup-Yalambee (LM)	13.72
	Dwellingup (M/H)	13.99
	Pindalup/Yarragil (L/M)	17.35
	Yalambee-Dwellingup (L)	18.75
5.	>20% Generous to Excessive	
	Murray (M/H) after Ministerial ruling	26 (* approx.)
	Yalambee (L)	23.66
	Swamp	25.60
	Helena (M/H)	26.84
	Cooke	31.86
	Goonaping	56.81

- 3.
- ----4. ----5.

45.

In considering to what degree the significance of this may be modified by the adequacy of representation in reserves, the main weighting has been given to the fact that Helena (L/M)is least adequately represented, and that Cooke, Swamp and Helena (M/H) are represented at 20% + level, as is the Murrav (M/H) complex following the recent ministerial decision on the Lane-Poole Reserve. The exclusion of water resources development from the recreational zone of the Reserve increases the de-facto coverage of the Murray (M/H) complex by approximately 13,000 ha, or from 8.95 to approximately 26% of the total area.

On the qualitative basis, the most significant impact in terms of vegetation complexes is that of the proposed raising of the Mundaring Weir. Most of the vegetation complexes affected by the South Canning proposal are amply or excessively represented. However in strictly quantitative terms the impact of the South Canning proposal is the most serious even when allowance is made for this factor, due to the large area affected by it.

6.7 Assessment of Impact on Site-vegetation Types

For the purpose of assessing the impact of inundation it is necessary to agglomerate the vegetation types into larger groups, the most logical being into those characteristic of valley floors and lower slopes (category 1) and those characteristic of steeper mid and upper slopes and uplands (category 2). The third category of intermediate types will also be necessary.

In view of the expected strongly biased impact of the inundation on the low lying site-vegetation types, it is important to assess how adequately the various types are represented in the existing system of Reserves, National Parks and Management Priority Areas for the Conservation of Flora, Fauna and the Landscape. This is only possible qualitatively, as maps at this level of detail are only available for some of the reserves. The source for the information is primarily the ennumeration of reserves in the Northern Jarrah Region by Heddle et al., (1980b). This is reassessed in Table 7.

	TABLE	7: ASSESSMENT OF REPRES	TABLE 7: ASSESSMENT OF REPRESENTATION OF SITE-VEGETATION TYPES	PES
Site-	Main Forms	Reserves, National Parks and Conservation MPAs in which the Type is found as a	s and Conservation MPAs und as a	
Type	MAWA Surveys	Dominant Type	Minor Type	Adequacy of Representation
A	A,AC,AB,AQ	Goonapin, Sullivan Lane-Poole	Russell, Dale, Monadnock, Lupton, Gyngoorda, Duncan	ample, very widespread eastern type
B	B,AB.BE	Lane-Poole	Gunapin, Sullivan, Monadnock.	adequate, but very dieback susceptible
U	C,CQ,CR,AC, CW,CY	Lane-Poole	Monadnock, Serpentine.	adequate

E,EH,CE,BERussell, Dale, Monadnock, Gyngoorda, Lane-Pooleinadequate - very susceptible to dieback.not found in surveyGunapin, Sullivan, Dale, Monadnock, Lane-Pooleoverall rare, but adequately represented.not found in surveyGunapin, Sullivan, Dale, Monadnock, Lane-Pooleoverall rare, but adequately represented.G,CG,DG,HG,LG, MG,RG,UG,YGDale, Monadnock, Serpentine, Duncan, parts of Lane-Poole.ample, very variable.Forrest NP, Malyunga NP.Iane-Poole.Ample.	D, DG, DS	Monadnock, Duncan, Lane-Poole	Russell, Dale, Serpentine.	inadequate - very susceptible to dieback.
Gunapin, Sullivan, Dale, Monadnock, Lane-Poole Dale, Monadnock, Russell, Serpentine, Serpentine, Duncan, parts of Kalamunda NP, John Lane-Poole. Forrest NP,Walyunga NP.	E,EH,CE,BE		Russell, Dale, Monadnock, Gyngoorda, Lane-Poole	inadequate - very susceptible to dieback.
Dale, Monadnock, Russell, Serpentine, Serpentine, Duncan, parts of Kalamunda NP, John Lane-Poole. Forrest NP,Walyunga NP.	not found in survey		Gunapin, Sullivan, Dale, Monadnock, Lane-Poole	overall rare, but adequately represented.
	G,CG,DG,HG,LG, MG,RG,UG,YG	Dale, Monadnock, Serpentine, Kalamunda NP, John Forrest NP,Walyunga NP.	Russell, Serpentine, Duncan, parts of Lane-Poole.	ample, very variable.

C

48.

Advince the condition of the conditic of the condite condition of the condition of the conditi	Site-	Main Forms	Reserves, National Parks and C in which the Type is found as	Reserves, National Parks and Conservation MPAs in which the Type is found as a	
 ZH, Gunapin, Sullivan, Gunapin, Sullivan, Russell, Dale, Russell, Dale, Monadnock, Lupton, Duncan, Lane-Poole. Juncan, Lane-Poole. Gunapin, Sullivan, Dale, Russell, Monadnock, Gyngoorda, Lane-Poole. JQ,ML,YL LQ,ML,YL LQ,ML,YL Russell, Dale, Lane-Poole. Monadnock, Duncan. Gunapin, Russell, Monadnock, Duncan. Gunapin, Lane-Poole. Lane-Poole. Lane-Poole. 	vegetation Type	Found in WAWA Surveys	Dominant Type	Minor Type	Adequacy of Representation
LQ.ML,YL LQ.ML,YL MM.ZM, Gunapin, Russell, Monadnock, Gyngoorda, Lane-Poole. Russell, Dale, Lane-Poole, Kalamunda NP. Lane-Poole, Kalamunda NP. Lane-Poole. Lane-Poole. Lane-Poole.	Ŧ	Н,ЕН,ZH, ҮН,WH,PH.	Gunapin, Sullivan, Russell, Dale, Monadnock, Lupton, Duncan, Lane-Poole.	Gunapin, Sullivan, Russell, Dale, Gyngoorda, Lane-Poole.	ample, very widespread eastern type.
,LQ,ML,YL Russell, Dale, Lane-Poole, Kalamunda NP. ,WM,ZM, Gunapin, Russell, Monadnock, Duncan. M Dale, Lupton, Gyngoorda, Lane-Poole. Lane-Poole		۲Ŋ		Gunapin, Sullivan, Dale, Russell, Monadnock, Gyngoorda, Lane-Poole.	ample, mainly in Gunapin vegetation complex.
WM,ZM, Gunapin, Russell, Monadnock, Duncan. Dale, Lupton, Gyngoorda, Lane-Poole. Lane-Poole		L,CL,LQ,ML,YL		Russell, Dale, Lane-Poole, Kalamunda NP.	overall rare but adequately represented.
Lane-Poole		M,MG,WM,ZM, YM,QM	Gunapin, Russell, Dale, Lupton, Gyngoorda, Lane-Poole.	Monadnock, Duncan.	adequate to ample.
		0,05	Lane-Poole		overall restricted, but probably adequately represented.

2

	INDER	ASSESSMENT OF KEPKES	INDLE /: ASSESSMENT OF REPRESENTATION OF SITE-VEGETATION TYPES	rpes
Site-	Main Forms	Reserves, National Parks and Conservation MPAs in which the Type is found as a	s and Conservation MPAs und as a	
Type	Found in WAWA Surveys	nt Type	Minor Type	Adequacy of Representation
۵.	P,PH,PQ,PS,WP	Monadnock, Serpentine, Duncan. Lane-Poole.	Duncan.	adequate but strongly dieback affected.
ð	Q,AQ,CQ,RQ, WQ,QT	Serpentine, Lane-Poole.	Monadnock	adequate, common in Lane-Poole.
2	R,CR,RG,RS, RT,WR	Monadnock.	Dale, Lane-Poole.	adequate - widespread on Monadnock & valleys.

49.

adequate - very wide- spread on western uplands.	adequate - common in Lane-Poole.	adequate - rare type but dieback resistant.	inadequate - strongly affected by dieback.
	Monadnock	Lane-Poole, on very small scale in Serpentine	Monadnock, Serpentine, Lane-Poole.
Monadnock, Serpentine, Lane-Poole.	Serpentine, Lane-Poole.		
S,DS,OS,PS, RS,ST,WS,ZS.	T,ST,0T,QT,ZT.	U , UG	W,AW,CW,WG,WH, WQ,WR,WP,WS,WZ.
52.1.2			

S

-

D

м

50.

TYPES
SENTATION OF SITE-VEGETATION TYPES
PF
NT OF REPRESENTATION
Ч
ASSESSMENT
7:
TABLE 7

Site- Vegetation	Main Forms Found in	Reserves, National Parks and Conservation MPAS in which the Type is found as a 	s and Conservation und as a	MPAS	Adequacy of
Type	WAWA Surveys	Dominant Type Minor Type Representation	Minor Type		Representation
Å	Υ,ΑΥ,CΥ,GΥ, LY,MY,YZ.		Dale, Monadnock.		ample - common in eastern valleys.
Z	Z,HZ,ZQ,ZS, ZT.	Monadnock, Lane-Poole.	Russell, Duncan.		ample - common in eastern uplands.

Nalyerin, Stene and Trees. Ition of Eagle Hill, Cooke & Windsor. of Murray, Teesdale, Karnet Serpentine, amalgamation of vvins, Surface, Nalyerin by the amalgamation of amalgamation the bу been formed the Plavins, Ъ formed Bell, Federal, Samson, Pla Monadnock has been formed Serpentine has been formed Reserve has t ral, Samson, 1 Gooralong Lane-Poole and P.S.

summarized in Chapter 11.

Assessment of Impact on Individual Species 6.8

Although some assessment of the impact of the various engineering options is feasible given the establishment of a comprehensive data base, the detailed examination of all species is out of question within the present time and financial constraints. The effort has therefore been concentrated on the rare and restricted species, which are dealt with separately for the four options in chapters 7 to 10 and summarized in chapter 11.

6.9 Condition of Plant Communities

In assessing the condition of the vegetation, the data sheets were structured to give simple answers to such questions as:

- a)
- b) What has been the cause of disturbance?

The former was assessed on a scale of 1 to 4 (see Section 5.1.3), The assessment of the disturbance was chiefly made in terms of the trees, although in the case of dieback disease, understorey species were also included.

The time since disturbance was only roughly assessed by the preservation of dead trees and stumps, i.e. whether there was time first for the bark, and then wood, to be destroyed by fires or rot. In Mundaring, an excellent check was provided by extensive felling and ringbarking of trees which took place in the early 1900's.

The outstanding impression is the resilience of most of the valley vegetation types. Although evidence remains in many areas of very severe disturbances, the recovery, compared to lateritic uplands, has been very good. The impact of the dieback disease (Phytophthora cinnamomi) has, by comparison to shallow valleys and depressions in the uplands, been relatively minor. This is attributed to better drained and more fertile soils of the valley

In view of the complexity of the task the impact of the proposed engineering options on site-vegetation types will be initially examined separately in chapters 7 to 10, and subsequently

What is the condition of the vegetation at present? c) How long ago did the most recent disturbance take place? slopes and a high proportion of species not susceptible to the disease. It is only on the periphery of the area to be inundated, in the Yarragil (M/H) vegetation complex and on the edges of the Dwellingup (M/H) complex, that the disease has had a serious impact.

By contrast, fire and drought damage has been much more severe on the steep valley slopes with shallow soils than on the lateritic uplands with deep soils. Most severe fire damage is datable to the 1950's and 1960's, between the breakdown of the total fire protection and the establishment of the present system of periodic prescribed burning.

The invasion of the disturbed forest by exotic weeds has been relatively mild, roughly in proportion to the fertility of a given site. It tends to be highest on fertile red earths developed from basic rocks such as dolerite, and least on infertile grey sands and lateritic gravels.

In terms of the more recent man-made disturbances, the northwestern half of the South Canning proposal is most severely disturbed, having been heavily logged-over when the construction of the dam was considered imminent in the early 1980's. However the south-eastern half of the proposed dam is relatively undisturbed, chiefly because of the poor form and low yield of trees characteristic of the valleys, such as Eucalyptus rudis, E. patens, E. wandoo and E. calophylla. Logging is currently in progress at North Dandalup, particularly on uplands and slopes south of the river. The eastern bank of the Canning Basin was logged in the late 1970's, but the steep banks leading to the waterline were generally not affected. The Mundaring proposal has had by far the greatest degree of past disturbance in the form of clearing for agriculture and exotic pine plantations and ring-barking to increase the water yield, but there are significant areas that have not been disturbed recently and have had the chance to recover. As the man-made disturbances are not uniformly distributed over the areas under construction, only a very rough ranking of the four project sites is feasible. The Canning proposal is considered to have the least disturbance, followed by North Dandalup, Mundaring and South Canning. This reduces the severity of the additional potential impact of the South Canning Dam.

6.10 Off-site Impacts of Dam Construction

The off-site impacts of the dam construction fall chiefly into two categories -

- a)
- below the dam.

The impact of the former would be quite considerable. This problem has been incorporated into the sampling design for Mundaring (road) and South Canning (powerline) options, but the road relocations would be a feature of all four options. Generally, the effect would be to move the roads and powerlines from the valleys to be inundated to the adjacent uplands. Where the existing road system runs parallel to the long axis of the dam, the roads would need to be moved upslopes. Where the slopes are steep, as in the case of Mundaring, this would cause considerable problem, and would increase the impact on species with good vertical distributions, eg. Grevillea drummondii var pimelioides. Dryandra praemorsa and Conospermum huegelii, and on the site-vegetation types typical of these slopes such as G and R. Where the roads are currently orientated across the valley, considerable detours through upland types P, S and T would be involved, with the accompanying risk of spreading Phytophthora cinnamomi, the pathogen causing the jarrah dieback disease. The effect would then possibly gravitate to types 0, D and W in shallow upland valleys and depressions.

The main effect of powerline relocation in the South Canning option would be to extend the impact on to the Dwellingup-Yalanbee (L/M) complex and its main component types H and Z.

The downstream effect on aquatic and phreatic vegetation has, in some past studies, been assumed to arise out of disruption of normal flow patterns. The flow pattern over the past two decades has been so erratic that it is doubtful if any species dependent on consistent flows could have survived this period.

During the course of the surveys, between reconnaissance and the final check, many of the streams and pools have dried up and the common aquatic species, such as Villarsia albiflora and Triglochin procera, have completed their flowering and fruiting cycle and are aestivating. In the deeper and more permanent pools these species remain active.

lateral impact of road and power line relocation b) downstream impact on aquatic and phreatic vegetation

Secondly, the assumption that damming a stream could prevent the periodic refilling of the pools ignores the fact that most streams have tributaries below the dam which, although not capable of maintaining summer flows, are capable of filling the pools and replenishing the subsoil water storage on which the phreatic vegetation of type C depends. Even on the streams that have more than one impoundment, such as Serpentine and Harvey or an impoundment that requires number of years to be filled, such as South Dandalup, aquatic and phreatic vegetation persists downstream from the dams. Without quantitative observations over a considerable period it is impossible to say whether there has been a partial reduction, but there has not been total elimination. Generally downstream from dams, in the steep sided Helena-type valleys, the phreatic vegetation forms a very narrow zone of type CR even in the natural state.

6.11 Effects of Periodic Inundation

In the course of surveys, particularly those carried out with the aid of boats, there were numerous opportunities to observe vegetation on areas subject only to periodic inundation, such as in the upper reaches of the Canning and Mundaring dams. On the whole, the capacity of vegetation to persist or return to areas inundated only infrequently is disappointing. Even species with a proven capacity to cope with periodic natural flooding, such as Eucalyptus rudis and Melaleuca rhaphiophylla, have not persisted below the level of maximum inundation. However they have, to a considerable degree, recolonized some areas of shallow inundation, normally associated with the original river terraces and flood plains. It is on these areas that there has also been reinvasion by other species, often not indigeneous. The most successful woody invaders have been the legumes Viminaria juncea and Acacia saligna, which in the more favourable areas form dense thickets. The associated herbaceous species vary according to location, and again include some legumes such as the Kennedia, as well as the species of moist disturbed sites such as Dampiera and Velleia spp. There is also a high proportion of exotics. The re-vegetation of the steeper slopes has been very poor, suggesting that during the period of inundation there is drastic leaching of nutrients, and downslope movement of clay and silt. This is also indicated by leached appearance of the soils below the maximum level of inundation, and by the success of genera capable of generating their own nitrogen supply, such as Viminaria, Acacia and Kennedia.

Aerial photographs from the upper reaches of South Dandalup Dam, characterized by slow filling capacity (estimated average of 7 years) and recent construction, suggest that similar patterns are developing there. A dense line of the regeneration has developed at maximum inundation level. Immediately downslope from it, there is a bare zone on the steeper slopes which suggest that the original vegetation, which would have had very poor tolerance to flooding has been eliminated even by the once-off event. On the mildest slopes where gullies enter the dam, the original swamp vegetation of types A and C has persisted. There is a second line of regeneration downslope, which is less dense and less continuous. Some moderately large trees have persisted between the two levels, but the shrub layer has been strongly reduced down to the lower level, indicative of more prolonged inundation. As in the case of Canning and Mundaring, there has been reinvasion of the shallow mildly sloping flats even below the lower level, but there are considerable areas between that level and the February 1986 water level, which remain bare even on the flats.

It is therefore reasonable to predict that dynamic patterns of death through inundation of the original vegetation, and its partial replacement on the more favourable sites by invasive species more tolerant of inundation, would also characterize the South Canning dam. As full flooding would be a rare event, longer persistence of the original vegetation may be expected. However eventually considerable areas with little or no vegetation would develop.

6.12 Effects of Increased Recreational Use

Dam construction has, in the past, tended to attract public interest and lead to increased recreational usage of the area at and below the dam wall. The impact of such increased recreational activity would, in the case of South Canning and North Dandalup options, be complicated by the fact that reserves for the conservation of flora and fauna occurs immediately below the dam. In view of the vulnerability of the Murray and Helena Vegetation Complexes to heavy recreational use, recreational activity should be, as far as possible, be confined to lateritic uplands adjacent to the dam wall, and only access on foot permitted to the valley below the dam. It should not be facilitated by provision of footpaths, and all motorized recreation should be excluded entirely.

7. MUNDARING

7.1 Site-vegetation Types

Mundaring differs from the other project sites in the lower rainfall and distinctive geology (the occurrence of large body of migmatite rock). This is reflected in the distribution of sitevegetation types. For instance, type T characteristic of the transition between the dissected and lateritic landscape in the high rainfall zone is absent, as are its derivatives such as ST and QT, which are so prominent in Canning and North Dandalup. Type Q rarely occurs in its typical high rainfall form, tending to be replaced by drier derivatives such as MQ, PQ, UQ, YQ and in particular QZ and WQ. Similarly CQ is largely replaced by type AQ. Type S, characteristic of the lateritic surfaces in medium to high rainfall areas, is relaced here by type Z, occupying a similar position in the landscape. Types L and M, which are absent from other survey areas, and Type Y, which elsewhere only occurs at the south-eastern extremity of the South Canning project site, are strongly developed here.

Due to the unusual geology of the area, the proportion of types with higher fertility and fine texture (derivatives of U, L, Q, and to a lesser degree Y, W) is very high, whereas those types with low fertility and coarse texture (B, H, E, F, P and D) are virtually absent from the area surveyed. This tendency is reflected in the strong intermixing of type Q with the types more characteristic of this lower rainfall zone, such as A, M, Z and Y and in the occurrence of WQ at much higher levels than seen elsewhere.

As in other areas surveyed, the distribution of site-vegetation types within the landscape is strongly influenced by the degree of dissection. The unusual feature of Mundaring is the combination of steep, strongly eroded and rocky slopes and mildly sloping lower slopes and terraces, which are often lateritized. Due to the scattered and asymmetrical distribution of these lateritized surfaces, the pattern is very complex. This is particularly evident where the Darkin and Helena Rivers enter the dam.

Where the dam is surrounded by uplands, the pattern is relatively simple - the site-vegetation types of the slopes are determined by the underlying geology and the steepness of the slopes. The steepest slopes, generally with heavy rock exposures, are occupied by type R in the moister north-west, and by type G in the southeast, with various degrees of mixing in between. There is also asymmetry in the distribution of the two types due to aspect, the west and north facing slopes tending to carry type G, whereas the south and east facing slopes more frequently carry type R. Because exfoliation of granite and migmatite results in greater areas of bare rock then the progressive breakdown along joints of the dolerite dykes, the sites over dolerite dykes frequently have deeper soils, with some development of type U and its derivatives, whereas types R and G are more common over granite and migmatite. The less steep slopes, which generally are covered with some lateritic gravel, either developed in situ or brought down from the lateritic surfaces above and not fully removed by erosion, mostly carry types Z and M. The proportion of type Z, dominated by Eucalyptus marginata is greater on the western side of the dam, whereas type M, with greater proportion of Eucalyptus wandoo, is greater on the eastern side. On aerial photographs it is difficult to distinguish type R from type G, and type Z from type M, as in their structure and position in the landscape they are very similar.

The mildly sloping lower slopes and terraces carry either sitevegetation types W and its derivatives WP and WQ, where soils are deeper and better drained, or type Y where the soil profile is shallower, with drainage impeded by clayey subsoil. The vegetation of the stream-lines and narrow alluvial plains is mainly of the type AQ in the case of the two main streams, and CY in the case of the minor tributaries.

Several subdivisions of type G were defined:

- outcropping to support the sheoak stands.

57.

The first includes the mosaic of herbfields and heaths which occur on the massive granite outcrops (G1); this community is generally devoid of a tree layer (Appendix D1), with the exception of a few pockets of Allocasuarina huegeliana (Rock Sheoak). In fact the Rock Sheoak occurs in a range of groupings, where the soils are deep enough over the

The second includes stands of Rock Sheoak and a range of Eucalypts, including Jarrah, Marri and Flooded Gum (G2); this community type has affinities with a transitional type UG (Appendix D1) and occurs on the dolerite dykes.

The dominance of Wandoo in the Mundaring catchment is reflected in the range of types recorded (MG, GM, GL and LG), Appendix D1. All these differ slightly in the species that reflect the massive outcrops (G) types and derivatives. These Wandoo types reflect the differences in geology and climate, as noted in earlier studies by Heddle et al. (1980a).

The other types defined by the R and G analyses were transitional types or derivatives of Havel's types (1975a,b), Appendix D1.

7.2 Assessment of Impact on the Site-vegetation Types

Some simplification of the complex vegetation patterns in the Mundaring area is essential for the quantitative evaluation of the impact. The grouping most appropriate to Mundaring is:

- Category 1 comprises all site-vegetation types of valley floors, lower slopes and depressions, namely A, C, Q, W and Y and their derivatives (Appendix E1).
- Category 2 comprises types of mid and upper slopes, and lateritic uplands, namely G, L, M, R, U and Z and their derivatives (Appendix E1).

The lateritic uplands of the Dwellingup and Yalanbee surfaces largely remain unaffected by even the highest inundation. The types characteristic of them , such as S and P in the north-west, and H and E in the east, are virtually absent, although P occurs on two occassions in intermediate types WP and PQ. The comparison of the two main categories in terms of the various levels of inundation are summarized in Table 8.

59.

Table 8: Summary of Effect of Progressive Inundation on Site-wegetation Types at Mundaring

Category	SR	SR-LO	L0-U0	UO-ML	>ML
1	13	5	6	4	1
2	7	7	12	7	18
b)	Effect o	•	ive Inunda solute Te		In Cummulative
Category	SR	LO	UO	ML	Total
1	13(43%)	18(62%)	24(83%)	28(97%)	29(100%)
2	7(14%)	14(27%)	26(51%)	33(65%)	51(100%)

This means that the Category 1 is strongly affected even at the lowest level, and would be virtually eliminated at the maximum level of inundation. By contrast Category 2 is barely affected until the upper optimum level, and to only 65% even at the maximum level. Even this impact is exaggerated, as the types comprising Category 2 (M, G, R, U and Z) continue well above the limits of the survey. The impact on Category 1 is aggravated by the fact that above the upper limit of inundation the vegetation of the valley floors and lower slopes has been largely replaced by exotic plantations in both the Helena and the Darkin Rivers. All the minor streams descend into the dam very rapidly in the form of cascades and rapids over rocky outcrops, so that the stream-line vegetation is poorly developed. The impact of inundation on the site-vegetation types comprising this category, especially AQ, YQ, CY and WO would therefore be particularly severe. It is further accentuated by the absence of types AQ, YQ and WQ from other areas surveyed. The only comparable combination of environmental conditions and of vegetation is in the Bell Section of the Lane-Poole Reserve.

The relocation of roads that would be made necessary by the raising of the dam wall would mainly affect types L, M, R and G, characteristic of the Helena (L/M) vegetation complex. The relocation of roads made necessary by the inundation of section of Reservoir and Allen Roads would mainly affect types M, Z, R and G, characteristic of higher levels within the Murray-Bindoon (L/M) complex.

7.3 Assessment of Impact on Individual Rare and Restricted Species

Considering the relatively small area of inundation even at the maximum level, the number of rare or restricted species affected by it is high (Appendix B1). The severity of the impact is largely determined by their dependence on Category 1 site-vegetation types.

For most of the rarer species in the Mundaring area, the dependence is fortunately not complete.

Billardiera drummondiana var. collina :

The variety of this species was only recorded from below the optimum level of inundation, but the types within which it was found (CR, R) have considerable vertical distribution, so that the impact is unlikely to be total. Nevertheless it is severe.

Conospermum huegelii :

This species occurs on type G. It was found once below and once above the maximum level of inundation. Type G has considerable vertical distribution, and the impact is therefore only partial.

Dryandra praemorsa :

This species is primarily found in types R and G, which occur both below and above the maximum level of inundation.

Gastrolobium epacridoides :

This species was only found once, in type G, above the maximum level of inundation.

Grevillea drummondii var. pimelioides :

This variety was found mainly in types W and Q and their derivatives below, and in types R and G and their derivatives above the maximum level of inundation.

61.

Hibbertia pilosa :

This species occurs in a wide range of sites of awemage or better fertility (Y, W, Q, R, G and Z) from below the lowest level of inundation to above the maximum level.

Microcorys longifolia :

This species only occurred once during reconnaissance in type CQ on Little Darkin River, below the maximum level of inundation. On the present level of information it would be severely affected.

Petrophile biloba :

This species was foun level of inundation.

Tetratheca nuda :

This species was only level of inundation.

Therefore in summary, there is only one species (<u>Microcorys</u> <u>longifolia</u>) which would be severly affected by raising the level of inundation at Mundaring. In all the other species, the inundation would result in only partial reduction of populations, or have no affect at all.

Several rare species known to occur in the Helena (L/M) complex, such as <u>Synaphea</u> <u>pinnata</u>, <u>Acacia</u> <u>anomala</u>, <u>A.</u> <u>aphylla</u>, <u>Darwinia</u> <u>pimelioides</u> and <u>Lasiopetalum</u> <u>bracteatum</u> were searched for but not found in the north-western portion of the surveyed area.

This species was found only once in type G above the maximum

This species was only found once, in type G, above the maximum

CANNING 8.

8.1 Site-vegetation Types

The range of vegetation types in the Canning option is relatively narrow, because it is restricted to the high rainfall zone and does not contain any major geological features not present elsewhere. In addition it is ecologically well known, as it is here that Havel (1975b) and Kaeshagen (1978) carried out detailed ecological mapping. The chief source of variation is the degree of dissections of the lateritic plateau, and the dominance of either granitic or doleritic basement rock within the dissection. The river system is strongly asymmetrical. The western half is drained by the deeply entrenched South Canning branch, which appears to follow a geological line of weakness and contains an exceptionally high proportion of basic doleritic rock in its dissection. The dominant vegetation types in this context are CQ along the streamline, flanked by Q on lower and mid slopes, T on upper slopes and S on the plateau. On residual terraces in the upper reaches of the dam there is strong development of type W and where the river breaks through a zone of granitic rocks, there is a strong development of types R and G. The East Canning branch and its former tributaries enter the existing dam in a granitic zone and are less deeply incised into the lateritic plateau. This means that the stream line vegetation tends to be mainly of C or CR type, and that there is much greater development of types WR, R, G and SR. It is within this ecological context that some of the rare or restricted species, such as Lasiopetalum bracteatum, Calothamnus rupestris and Lepyrodia sp. (A), occur.

One of the variants of G type (G1) occurs on the massive areas of outcrops and supports a range of herbfields and heaths with only the occasional emergent Marri (G1), Appendix D2.

In the peninsula between the two river branches there is a restricted, almost anomalous vegetation type, which for want of better name has been named DR. Its outstanding feature is the occurrence of multi-stemmed Kingia australis. Normally this species occurs on the lower slopes and valley floors as a single stemmed grass tree (Appendix D2). Adjacent to it is a restricted occurrence of types GR and GM dominated by Eucalyptus laeliae and Eucalyptus wandoo, whose nearest occurrences are in the Helena (M/H) complex downstream or in the Cooke complex upstream. Here it is associated with an outcropping of a basic (doleritic) dyke. With the exception

of the types described above, the vegetation types occurring here approximate very closely Havel's (1975a,b) types.

8.2 Assessment of Impact on Site-vegetation Types

In the Canning option, category 1 contains vegetation types C, W, Q and D and their derivatives and category 2 contains S, T, R and G and their derivatives (Appendix E2). Intermediate types containing elements of 1 and 2 have been placed into a separate category 3. The evaluation of the impact is summarized in Table 9.

Types at Canning

a)	Effect o	f Progressiv	ve Inundation	n Levels
Category	<sr< th=""><th>SR-LO</th><th>LO-ML</th><th>>ML</th></sr<>	SR-LO	LO-ML	>ML
1	9	3	3	0
2	7	6	6	29
ь)	Effect of Progr	essive Inun	dation Levels	s In Cummulativ
ь)		Absolute	Terms	
ь)	Effect of Progr <sr< td=""><td></td><td></td><td>s In Cummulativ TOTAL</td></sr<>			s In Cummulativ TOTAL
		Absolute	Terms	TOTAL

Note: SR = Small Rising, LO = Lower Optimum, ML = Maximum Level

This means that inundation has a similar effect on both categories in absolute terms, up to maximum level, but whereas at this stage the Category 1 vegetation types C, W, and Q, would be entirely eliminated, the bulk of Category 2 would continue above the maximum inundation levels.

This is an exageration, as types C, W and Q continue on the South Canning branch right up to the proposed South Canning dam site. This portion of the river was not covered by the current survey, but was partly covered by Havel's (1975b) survey. Types C and W also occur within the Yarragil (M/H) complex, the bulk of which is above the highest level of inundation considered.

Table 9: Summary of Effect of Progressive Inundation on Site-vegetation

8.3 Assessment of Impact on Individual Rare and Restricted Species

The range of rare and restricted species which may be affected by the proposed development are summarized in Appendix B2.

Of those observed, not all are equally affected.

Acacia barbinervis :

This species was recorded here only once, but in other areas it was collected more extensively, generally on slopes. Consequently it is unlikely to be severly affected by the proposed raising of the dam.

Aotus cordifolia :

This species was recorded in this project site only. Although one occurrence is insufficient to assess its ecological amplitude, it is known from herbarium records to occur in swamps and streamline vegetation (Type C). It would therefore be strongly affected by any dam extension.

Calothamnus rupestris :

This species was only recorded at this project site. It occurs here in a range of site-vegetation types, on different sections of the landscape. It would be partially affected by dam extension.

Dryandra praemorsa :

This species was recorded at all project sites, often quite extensively and generally on slopes, therefore would be affected to a lesser degree.

Eucalyptus laeliae :

Although this species was recorded only once in this project site, there have been numerous observations at the North Dandalup site. In addition, the main occurrence of the species is in the Cooke vegetation complex on the monadnocks, high above any inundation. The inundation of the one occurrence here would therefore be of lesser consequence.

Hibbertia pilosa :

This species was recorded in significant numbers at most sites, often quite extensively and generally on slopes and would therefore be affected to a lesser degree.

Lasiopetalum bracteatum :

This species has been recorded from several transects, on granite outcrops near the East Branch. Only one of the four observations was above the lower optimum and maximum level of inundation. In the herbarium (Gillen, 1982) it is recorded as occuring on granitic outcrops near streams, which is supported by this survey. The impact of the inundation would therefore be considerable particularly as most of the earlier observations came from areas now affected by suburban growth (Darlington, Kalamunda, Lesmurdie, Helena Valley).

Lepyrodia sp.(A) :

This species has been collected only once on this survey, and its ecological amplitude is poorly documented, but it appears to have preference for water gaining sites low in the landscape. It would be therefore strongly affected by inundation.

In addition to the known restricted or rare species there is a large number of species which have been mostly recorded from below the maximum level of inundation. In many cases, as in the earlier quoted example of <u>Eucalyptus laeliae</u>, this is purely an artifact created by the survey, as the species is known to be relatively well distributed above and outside the inundation. There still remains a considerable number of these species recorded only from site vegetation types C, Q & W, normally the first to be affected by inundation. Some of these have been collected only once or twice, eg. <u>Baumea vaginalis</u>, <u>Thomasia paniculata</u>, <u>Dampiera</u> <u>hederacea</u> and <u>Hemigenia ramosissima</u>, and they may require future study on regional scale. A fuller list of these species is given in Appendix B2.

SOUTH CANNING 9.

9.1 Site-vegetation Types

The great geographical extent of the South Canning proposal is reflected not only in the greatest number of vegetation complexes affected by it, but also in the very wide range of site-vegetation types. Of the 22 types defined by Havel (1975 a,b) only two relatively rare types F and U, are not represented here, either directly or by their derivatives. An additional type identified by Mattiske & Associates (1983) and labelled here as X, is also quite extensively developed within this area. Whereas in other areas surveyed climatic variation is relatively small, here it is considerable and ranks second only to the degree of dissection as the determinant of vegetation patterns. The climatic and geomorphological gradients reinforce one another, producing a very strong East-West ecological gradient from the tall Jarrah-Marri-Yarri forest of types Q and T in the deeply dissected valleys of the western high rainfall zone, to relatively low open Wandoo woodlands of type Y and treeless swamps of type A in the flat, poorly drained valleys in the eastern low rainfall zone.

The vegetation pattern is further complicated by the very strong asymmetry of the South Canning catchment, whose western boundary is strongly defined by a line of high monadnocks, whereas the north-eastern boundary is very poorly defined by a low, swampy divide. At the wall of the proposed dam, where the river closely abutts Eagle Hill, the deep, steeply sloping valley slopes carry mainly site-vegetation types R and G where granitic parent rock outcrops, and types T and Q where the soils are somewhat deeper red earths.

Further upstream, where the river swings away from the line of monadnocks and its gradient slackens, the valley broadens, its slopes become milder and retain much greater proportion of the deep lateritic mantle. This is reflected in markedly increased occurrence of type W and its derivatives and reduced occurrence of type Q and its derivatives. In some portions of the valley asymmetrical development has led to mild slopes with type SP on one side, and much steeper rocky slopes with types WR and R on the other side. The streamside vegetation is still largely C or CQ. It is this combination of slopes, soils and vegetation that does not fit neatly into either the Murray (M/H) or Pindalup-Yarragil (L/M) complexes. This is not surprising when one considers the scale of interpretation for the vegetation complexes (initially

The true development of the Pindalup-Yarragil (L/M) complex occurs further upstream, where the valleys flatten out and broaden still further, generally impeding drainage on the valley floor, leading to replacement of types C and CQ by types A, AX and AW. The vegetation of the slopes begins to change here from ST and WS to ZT, ZS, WZ and Z, reflecting the decrease in rainfall. Localized development of type O also occurs sometimes, probably associated with truncation of the lateritic profile.

With further progression eastward type W of the lower slopes begins to be replaced by type Y. On slopes of asymmetrical valleys types M and G appear, reflecting the broad-scale climatic change associated with localized reduction in soil depth. Derivatives of type T persist longest on soils developed over dolerite dykes, which provide the best combination of moisture and nutrients.

The ultimate stage of the eastward, upstream progression are the broad, mildly sloping valleys, with type Y on the lower slopes and valley floors, separated by low gravelly-sandy divides carrying type H.

There are two main departures from this major trend. The western tributary valleys draining from the monadnocks reflect the combination of somewhat higher rainfall and greater deposition of sandy detritus in the appearance of types B, D, E and P.

The northern tributaries draining the low divide between Canning and Darkin River begin in very broad, sand-filled swampy depressions whose central position is covered by shrubby vegetation of types A and AX. The steeper transition zone to the lateritic uplands is occupied by type WS, the milder, sandier transition by types B, E and J. The adjacent uplands are of types P and S.

Several subdivisions of type G were defined:

1:50,000 and then a reduction to 1:250,000 for publication).

The first includes the mosaic of herbfields and heaths which occur on the massive granite outcrops (G3); this community is devoid of a tree layer and therefore is similar in some aspects to G1 (Appendix D3). However in the last series of analyses between sites these eastern intermediate rainfall granite outcrops were separated out from the western heath and herbfield types (G1). These difference are apparent from the

list of indicator and associated species summarized in Appendix D3. For example, the eastern Gastrolobium spinosum was recorded in G3 but did not appear in the western equivalent type G1. Similarly Grevillea endlicheriana, which is known to occur in significant numbers on the Darling Scarp and Helena surfaces, was not recorded in these eastern heaths on granites (Appendix D1 as compared with D3).

A similar trend was evident in the definition of G4 (or CR), where the species were associated with shallow soils in the For example, the Melaleuca valleys and gullies. rhaphiophylla and M. viminea were not present in the similar heaths at either Mundaring (possibly a reflection of past flooding) or North Dandalup (where the soils and consequently swamp species differ, as noted by Mattiske and Associates, 1983). Therefore it is not surprising that in the comparison of R and G types (and their derivatives) between the four options this split was highlighted in the extreme sitevegetation types and their derivatives.

Although Wandoo was widespread in the South Canning option it tended to occur on the valley floors and was not associated with rock outcrops. The latter also reflects the differences between the Pindalup-Yarragil(L/M) and Murray-Bindoon (L/M) complexes as defined by Heddle et al. (1980a).

The other types defined by the R and G analyses were transitional types or derivatives of Havel's types (1975a,b) (Appendix D3). For example, at the margin of the lateritic uplands, dominated by type S, intermediate types RS and RT occur. The narrow valley floor carries mainly streambank vegetation of types C, CQ and CR.

9.2 Assessment of Impact on Site-vegetation Types

As would be expected from the description of site-vegetation types in South Canning (Section 9.2), a wide range of site-vegetation types would be affected by inundation caused by the proposed South Canning Dam.

As in preceeding chapters, they have been broken up into three categories.

Category 1 - comprises all site-vegetation types of valley floors, lower slopes and depressions, namely A, B, C, D, E, Q, W and Y and their derivatives (Appendix E3).

Category 2 - comprises types of mid and upper slopes, lateritic uplands, namely G, H, L, M, O, P, R, S, T and Z and their derivatives (Appendix E3).

Category 3 - comprises intermediate types between 1 and 2, such as WS, QT and EH (Appendix E3).

Types at South Canning

a)	Effect o	f Progressiv	e Inundatior	Levels
Category	LL	LL-LO	LO-ML	>ML
1	35	21	15	7
2	17	44	14	45
b)	Effect of Progr	essive Inund Absolute T		s In Cummulative
b) Category	Effect of Progra			s In Cummulative >ML
		Absolute To LL-LO	erms	

The results illustrate that at the lowest level of inundation, nearly half of the lowland types would already be affected, rising to 91% at the maximum level. However, in contrast to other alternatives, a proportion of lowland sites would escape inundation. Closer analysis indicates that the types in this category are mainly derivatives of the eastern types Y and E. Types C, Q, CQ, CW and W would, to a large degree, be already inundated at the lower levels, and completely inundated at the lower optimum level.

The effect of progressive inundation is summarized in Table 10.

Table 10: Summary of Effect of Progressive Inundation on Site-vegetation

The types chiefly remaining unaffected by inundation to maximum level are G, H, M, P, R, S, T and Z, their mutual derivatives, especially ST, and intermediate types EH, WH and YH.

9.3 Assessment of Impact on Individual Rare and Restricted Species

Despite the large extent of the proposed South Canning Dam, the number of rare and restricted species is relatively small (Appendix B3). This may be an artifact, as the eastern part of the catchment has not been considered in the recent compilation of the flora in the Perth Metropolitan Regional Flora (Marchant et al., 1987), and the conservation status of the species within it may be less adequately known.

Those species recorded on the South Canning project site are as follows:

Acacia barbinervis :

This species was recorded 6 times in types M, H, Z, S and their derivatives SZ and ZH. Four out of the six times it was recorded above the maximum level of inundation. A11 occurrences were in the extreme south-east. As the types in which it occurs are upland types, the impact is not likely to be severe.

Dryandra praemorsa :

This was recorded 5 times in types Z, M, H, G and R; in each case above the maximum level of inundation. Three of these were contiguous, part of a larger population drifting down from a high granitic outcrop. The remaining two were also associated with granitic outcrops. Inundation is not considered likely to have a severe impact.

Hibbertia nymphaea :

This species was recorded 8 times, six times below the lowest level of inundation, and twice below the lower optimum level. All occurrences were in streamline or flood-plain types A and C and their derivatives. The impact of inundation on this species would therefore be very severe, if not total. However, the species has been collected in neighbouring river systems (Helena and Serpentine).

71.

Hibbertia pilosa :

This species was recorded 54 times, in a wide range of sitevegetation types. It occurred 14 times above the maximum level of inundation. Given its common occurrence in this survey, its classification as a restricted species needs to be questioned. Impact of inundation is not considered likely to be severe.

Lasiopetalum glabratum :

only partial.

Tetratheca nuda :

This species occurred 3 times in types W and M, in a contiguous pattern indicative of one large population. All occurrences were below the lower optimum level of inundation, and therefore the impact of inundation is likely to be severe.

This species was recorded 11 times, in derivatives of types Z, H, W, Y, L, S, T, E, but most commonly in upland types Z and ST. It occurred 6 times below the maximum level of inundation and 5 times above it. The impact of inundation would thus be

10. NORTH DANDALUP

10.1 Site-vegetation Types

Because of the limited geographic extent of this option, which is entirely confined to the high rainfall zone, the range of sitevegetation types within it is relatively narrow. The chief source of variation is the degree of dissection of the lateritic plateau by the North Dandalup River and its tributaries. As described in the geomorphological section, the river system is strongly asymmetrical. The northern half, drained by the Cronin Brook, is markedly less dissected than the southern half, drained by the North Dandalup River itself.

At and below the damsite, the degree of dissection is greatest, resulting in steep rocky slopes. The site-vegetation types found here are chiefly type C and its variants on the stream-line, types Q, R and G and their variants on the slopes, and types T and S on the upper slopes and the plateau. There is a localized development of type W on a mildly sloping terrace, and an even more restricted occurrence of type U in association with dolerite outcrop. To improve the precision of definition, several transitional types such as QT, RT, ST, CG, WG and UG have been described, (Appendix D4).

In the upstream portion of the main river valley, up to the limit of inundation, there is continuation of the same vegetation types with the exception of G. The chief difference is that as the floor of the valley rises, the difference in height between it and the adjacent lateritic uplands decreases, the slopes become milder, resulting in greater proportion of types Q, S and T, and smaller proportion of R.

In the northern half, drained by Cronin Brook, the milder dissection and hence greater retention of the laterized slopes results in an entirely different set of site-vegetation types in the valleys. In the least dissected portion of the landscape, stream-line vegetation of type C is flanked by type W on lower slopes, which in turn is flanked by type P, characterized by sandygravels. In slightly more dissected position of the landscape types W and P are missing and the stream-line vegetation is flanked by upland types S and T. Yet another variant, associated with a confluence of two broad gullies, is the flanking of the stream-line vegetation of type C by type D (sandy colluvium on lower slopes) and type 0. The latter, which lacks clear-cut indicators of any

of the main trends shaping the vegetation of the region, is associated with gravels with loamy matrix, probably indicative of truncated lateritic profiles. In the main valley of the Cronin Brook, lateritic influences persist virtually down to the stream resulting in the flanking of the stream-line vegetation of type C by upland types S, T and their derivatives.

Several subdivisions of type G were defined:

- G3 at South Canning.
 - other areas.
- vaginalis (Appendix D4).

The three variants of G with Eucalyptus laeliae are not represented in the other four project areas with the exception of the one community studied at Canning. The other types defined by the R and G analyses were transitional types or derivatives of Havel's types (1975a,b), Appendix D4.

10.2 Assessment of Impact on Site-vegetation Types

For the purpose of assessing the impact of inundation it is necessary to agglomerate the types of the valley floors and lower slopes (C, W, Q, D) and those of mid and upper slopes (G, R, S, T,

The first includes the mosaic of herbfields and heaths which occur on the massive granite outcrops (G5); this community is devoid of a tree layer (Appendix D4). It is closer to the G1 at Canning and Mundaring (although it lacks some of the shrub species and Rock Sheoak), but differs substantially from the

The second includes a mixed stand of Eucalypts on the massive rock outcrops, including Eucalyptus laeliae (G6) (Appendix D4). In general reviews this is referred to as WG, although the presence of the Eucalyptus laeliae distinguishes it from

The third (G7) appears as a variant of the previous G6 type, with a mixed stand of Eucalypts and heaths, but with species representative of the transitional type RG; the latter reflecting the less frequent outcropping (Appendix D4).

The other group of interest (G8) is the stand of Eucalyptus laeliae associated with Wandoo and moisture indicators (CG), such as Agonis linearifolia, Astartea fascicularis and Baumea 0, U). The former will be referred to as category 1, the latter as Category 2. Intermediate types that contain elements of both categories (eg. WP, QT,), will be placed in Category 3, Appendix E4.

The first two categories can then be compared at the various levels on inundation in terms of the number of occurrences (Table 11.)

Table 11:Summary of the Effect of Progressive Inundation of Site-
vegetation Types at North Dandalup

a)	ETTECL O	r progressiv	ve Inundation		
Category	<sr< th=""><th>SR-LO</th><th>LO-ML</th><th>>ML</th><th></th></sr<>	SR-LO	LO-ML	>ML	
1	5	11	2	0	
2	7	16	8	12	3
2 	Effect of Progr			; In Cummu	lative
		essive Inuno Absolute	Terms		lative
	Effect of Progr <sr< td=""><td>essive Inuno</td><td></td><td>; In Cummu TOTAL</td><td>lative</td></sr<>	essive Inuno		; In Cummu TOTAL	lative
b)	<sr< td=""><td>essive Inuno Absolute</td><td>Terms</td><td>TOTAL</td><td></td></sr<>	essive Inuno Absolute	Terms	TOTAL	

This means that inundation to lowest level has a similar absolute impact, but much greater relative impact, on Category 1 than on Category 2. The types most affected at this level are CO and WG.

The greater relative impact on Category 1 is accentuated at the next higher level of inundation (lower optimum), when the bulk of Category 1, but only half of Category 2 is affected. The impact is most severe on vegetation types C, D, Q and W. At the maximum level of inundation the elimination of types C, D, Q and W is complete within the area surveyed, though types C and W, and possibly D, continue outside in the Yarragil (M/H) complex. It is unlikely, that type Q, confined to the Murray (M/H) and Helena (M/H) complexes, goes much beyond the maximum level of inundation.

75.

Although the impact of inundation is relatively less severe in the case of category 2, even at the lowest level most of the vegetation types begin to be affected. The only exception is type 0, which begins to be strongly affected at the lower optimum level. The least affected are types P, S and T, characteristic of the lateritic uplands.

The construction of the spillway chiefly affects vegetation type G of the Helena (M/H) complex.

10.3 Assessment of Impact on Individual Rare and Restricted Species

The rare and restricted species recorded at North Dandalup are summarized in Appendix B4. They tend to have clearly defined ecological preferences. This facilitates the evaluation of the impact of inundation upon them.

Acacia barbinervis:

This species was found above maximum inundation level in sitevegetation type SP, which is characteristic of lateritic uplands. The impact is therefore assessed to be minimal.

Boronia crenulata var. gracilipes :

This species was found twice, in both cases near the upper limit of inundation, but still within it, in type WP. As type WP is characteristic of valley floors and lower slopes, considerable impact of inundation can be anticipated. However the type WP extends to minor valleys and depressions in the lateritic uplands, beyond the level of inundation, where the species may remain unaffected.

Dryandra praemorsa :

This species was recorded only once, in type RG on the proposed spillway. It extends to the bulk of the RG type not affected by the spillway. It has been also found in type RG in all other surveys.

Eucalyptus laeliae :

This species occurs in the North Dandalup area on derivatives of type G. Two of these variants of G (on the rocky streamlines - G8 or CG and the low terraces - G6 or WG), will be fully affected even at the lowest level of inundation. The third variant of G (G7 or RG) of the steep rocky slopes west of the proposed dam wall, would be affected by the spillway, but occurs extensively in the Helena (M/H), Scarp and Cooke vegetation complexes. The impact would therefore be localized.

Senecio leucoglossus :

This species was recorded four times from type T and its derivatives (ST, QT). One of the occurrences would be affected at lower optimum level, another at upper optimum level, whilst two are above the maximum. The impact is therefore certain to be only partial.

11. COMPARISON OF CATCHMENTS

11.1 Review of Key Factors

Before summarizing the impact of the four engineering options of four alternative dam sites on geomorphology, vegetation and flora, it is perhaps worthwhile to briefly recapitulate their key features.

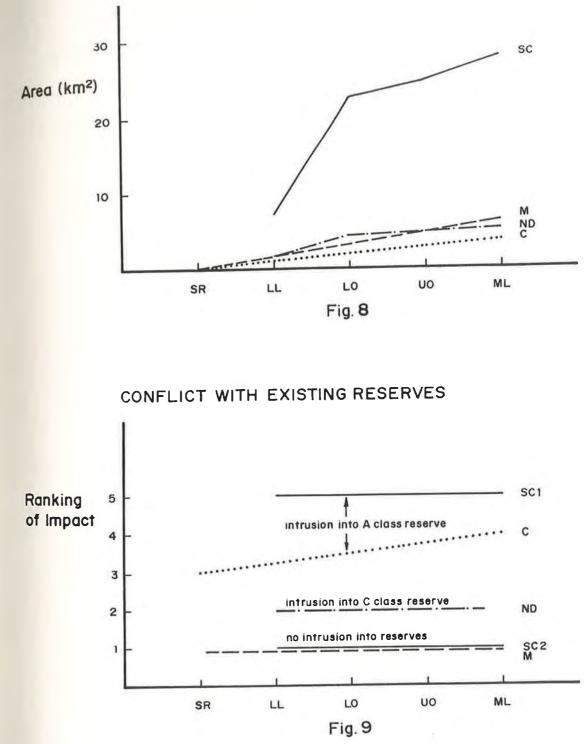
South Canning is by far the largest potential dam site (Figure 8), and because of that extends over the greatest range of valley types and vegetation complexes. It contains the bulk of the sitevegetation types enumerated for the region, and the greatest number of species.

The remaining three dam sites are less extensive and in the case of two of them (Mundaring, Canning) the impact is in the form of extension of the impact already caused by existing dams. In all three cases, the bulk of the area affected fell within one valley type and one vegetation complex. The Mundaring site is quite distinct in geology and climate, and hence in vegetation. It is also floristically richer than Canning and North Dandalup, which are rather similar except for a slight climatic and hence, ecological north-south gradient.

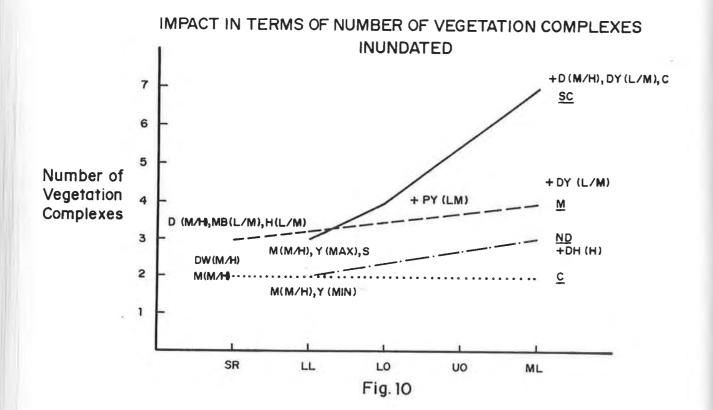
11.2 Impact at the Level of Geomorphological Units and Minor Features

Of the four options, the North Dandalup option conforms least to the pattern of orderly succession of valley forms described for the

IMPACT IN TERMS OF AREA INUNDATED



77.



region by Churchward and McArthur (1980). This is accentuated by the occurrence of ancient alluvial materials at the site of the saddle dam. However, the particular valley form (Myara) and the alluvial deposits are not confined to this option, occurring in other drainage systems.

11.3 Impact at the Level of Vegetation Complexes

The South Canning option affects the greatest number of vegetation complexes (Figure 10.), particularly at upper optimum and maximum level of inundation when seven vegetation complexes would be affected. However, those vegetation complexes not represented in Canning and North Dandalup, namely Yarragil (Max. Swamp), Pindalup-Yarragil (L/M), Cooke and Swamp are amply represented within the regional system of reserves. The Murray (M/H) complex, potentially most affected by the Canning, South Canning and North Dandalup options, is amply represented in the Lane-Poole Reserve. By contrast the Murray-Bindoon (L/M) and Helena (L/M) complexes, affected by the Mundaring option, are less adequately represented in the reserves of the northern jarrah region. Their occurrence in the John Forrest, Avon and Walyunga National Park to the north is subject to heavy recreational pressures. In qualitative terms the Mundaring option is therefore considered to have the most severe impact, followed by South Canning, North Dandalup and finally Canning. In strictly quantitative terms, the relative positions of South Canning and Mundaring are reversed, the former having the heaviest impact.

11.4 Impact at the Level of Site-vegetation Types

In comparing the effect of four options, each with several possible levels of inundation, the most significant criterion is the complete inundation of a lowland site-vegetation type, or a group of such types. Even the lowest level of inundation begins to affect most of the primary types or their derivatives, one to two-thirds of the occurrences becoming inundated (Figure 11.). In the case of existing dams (Canning, Mundaring) the raising of the wall leads to a steady increase until at maximum level considered, 97-100% of the lowland type occurrences are affected. In the case of new dams, the main impact takes place between lowest level and lower optimum. This is particularly so in the case of North Dandalup, where the proportion of lowland types inundated rises from 33% to 93%, and the process is completed at maximum level. In the case of South Canning the rise is from 43% at lowest level through, 72% at lower

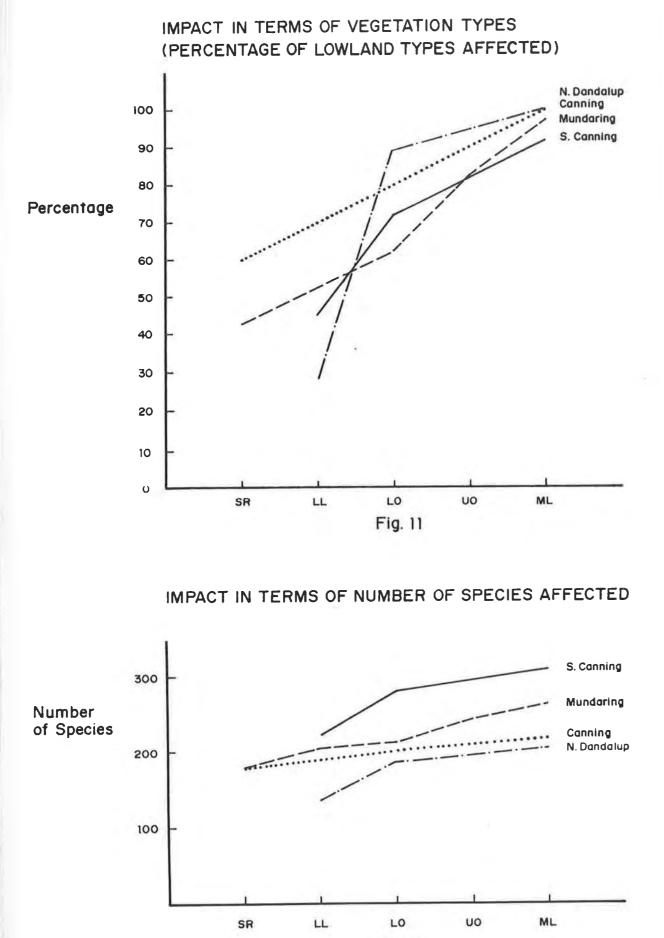


Fig. 12

optimum to 91% at maximum level. However, the lowland types that remain unaffected at maximum level are derivatives of eastern types A, E and Y, rather than of western types C, D and Q, which would be affected by the other proposed dams. The impact of the South Canning Dam on types C, D and Q is therefore just as severe as that of other dams. Types A and Y are adequately represented in existing reserves.

The number of site-vegetation types affected is greatest in case of South Canning, followed by Mundaring, North Dandalup and finally Canning. The site-vegetation types on the Mundaring dam site conform least to the regional classification system because of geological and climatic differences. In quantitative terms the impact would therefore be most severe in the case of South Canning, where as in qualitative terms, Mundaring would be of greatest concern.

11.5 Impact on the Flora in General

The greatest impact in terms of total number of species affected by inundation to maximum level would be that of South Canning, with 306 species, followed by Mundaring with 261 species. The impact of Canning is lower still at 219 species, with North Dandalup lowest at 201 species (Figure 12.). For most of the species the impact would be only partial, as they occur both below and above the maximum level of inundation.

11.6 Impact on Individual Rare or Restricted Species

The Mundaring and Canning options affect slightly greater number of species (7 and 6 respectively) currently placed in the rare and restricted category than South Canning and North Dandalup (5 each). However some of these species were found to be quite common and only partially affected. If legally protected (gazetted) species are considered, the species of greatest concern is Lasiopetalum bracteatum, which would be strongly affected by raising of the Canning Dam, and otherwise occurs mainly in localities affected by urban spread. The second gazetted species, Grevillea drummondii var. pimelioides partially affected by the raising of Mundaring Weir, is only a variant of the truly rare Grevillea drummondii, and was found to be relatively common both below and above the level of maximum inundation. Several other species with restricted range of occurrence but not gazetted would also be strongly affected eg. Aotus cordifolia, Calothamnus rupestris and Lepyrodia sp. (A) in

Canning, <u>Hibbertia nymphaea</u> and <u>Tetratheca nuda</u> in South Canning, <u>Billardiera drummondii</u> var. <u>collina</u> and <u>Microcorys longifolia</u> in <u>Mundaring and Boronia crenulata</u> var. <u>gracilis</u> in North Dandalup. Overall, raising of the Canning Dam would be of greatest concern, followed by Mundaring, South Canning and North Dandalup.

11.7 Quality of Vegetation Likely to be Affected by Inundation

The impact of the South Canning Dam would be reduced by the recent heavy logging of its north western sector. However the south eastern sector is relatively intact. Severe disturbance has occurred in and around the Mundaring dam early in the century, but there has been a good subsequent recovery. The areas likely to be inundated in the Canning and North Dandalup damsite have been logged in past, but recovery has been good. The past impact of dieback has been most severe in North Dandalup, followed by South Canning, Canning and Mundaring. It is, however of less consequence in the area affected by the inundation than in the surrounding lateritic uplands and minor valleys.

The additional impact of inundation would therefore be most severe in Canning and least in South Canning, with Mundaring and North Dandalup intermediate.

11.8 Impact on Land Set Aside for Conservation

The raising of Canning Dam would significantly affect the proposed Monadnock Reserve, an A-class reserve with vesting for conservation. This reserve would also be strongly affected if the access to South Canning site were to be developed via the Scenic Drive.

Neither the Mundaring nor the South Canning options would have a direct impact on any Reserves, National Parks or Management Priority Areas for Conservation, except as a possible consequence of subsequent road relocation or redevelopment. Construction of the North Dandalup option would intrude into a C-class reserve with dual purpose vesting. The raising of the Canning option would therefore have the most severe impact, followed by North Dandalup (Figure 9.).

11.9 Simplified Tabular Summary of Impact Assessment

A simplified summary of the above findings is given in Table 12.

	Attribute or Criterion	Mundaring Extension	Canning Extension	South Canning	North Dandalup
1.	Geomorphological and geological rarity	e	1	2	4
	(a) Number of complexes affected	2	1	4	2
	(b) Impact on qualitative basis (adequacy of				
	representation in reserves)	4	1	m	2
	(c) Impact on quantitative basis (area				
		m	1	4	2
	Site-vegetation types				
	(a) Completeness of inundation of lowland types	4	Ļ	en	2
	(b) Number of site-vegetation types affected	ę	1	4	2
	(c) Rarity of site-vegetation types affected	4		m	2
	(a) Number of species affected at max level of inundation	m	~	4	I
	Rare and restricted flora				
	(a) Impact on gazetted rare species	en	4	1	
	(b) Impact on restricted species	4	£	7	1
	Absence of, or recovery from, disturbance	2	4	1	2
	Impact on existing reserves for the conservation				
	of flora and fauna	1	4	2	3

(Havel Land Consultants February 1987)

12. FURTHER WORK REQUIRED

The highest priority is considered to be the dynamic aspects of the ecological balance, such as the long term effects of infrequent inundation and downstream reduction of flows. As these are relevant to virtually every dam that has, or will be built, it would seem to be desirable to establish permanent observation guadrats or transects on which the changes could be quantified over a period of years, rather than inferred from once-off observations.

Ideally, these should be established before a dam is filled, so that an absolute datum point is available (Harris River), but a reasonable approximation would be obtained by sampling the more recently constructed dams in which change is still in progress (Wungong, South Dandalup). Unless this is done, the impact will always be subject to speculation.

As the studies reported above had a strong time constraint, within which four alternative sources of water supply had to be each evaluated at several levels of inundation, no single alternative could be studied in depth. This was particularly significant in preparation of maps, and in the evaluation of information on individual species and their interrelationships.

When the final choice of a particular dam site and full supply level for that dam has been made, some additional work will be needed for the second stage of environmental assessment.

This would include additional transects to reduce the gaps between the currently widely spaced transects to the point where mapping can be done at the level of recognized mapping units, such as soil types and site-vegetation types. These cannot be confidently mapped from aerial photos.

In view of the continually changing status of the species considered to be rare or restricted, revision will be needed for the second stage of environmental assessment. As the data base has been specifically designed to carry out such a task the revision would be only a minor undertaking.

13. ACKNOWLEDGEMENTS

Havel Land Consultants wish to thank the many people and organisations that have assisted during this study, in particular:

Western Australian Water Authority

- Mr I. Pound
- Mr R. Stone
- Mr G. Mauger
- Mr P. Moore

Department of Conservation and Land Management Dr S. Hopper Dr. A. Burbidge Miss S. Patrick Mapping Branch

Officers of the Departments of Conservation and Land Management and Water Authority of Western Australia, who assisted in field arrangements.

Western Australian Herbarium Dr J. Green Mr P.G. Wilson Mr B.R. Maslin Dr N. Marchant Dr T. McFarlane Mrs J. Wheeler Dr B. Rye

C.S.I.R.O. Mr H.M. Churchward

Plant Identifications Mr M.E. Trudgen - Botanist

Report Preparation

Mrs J.I. Barrett - Word Processing Mr G. Schlapfer - Drafting Miss D.K. Maher - Data Sorting Miss A.C. Napier - Word Processing

In addition the authors would like to thank Alcoa of Australia Ltd. for permission to refer to an unpublished report.

82.

14. **REFERENCES**

- Anderberg, M.R. (1973). "Cluster analysis for applications". Academic Press. New York.
- Anon. (1985). "Protecting Our Flora a brief guide to the legislation".
- Barrett, G.J. (1982). "Rare and Geographically Restricted Plants of the Swan Coastal Plain and Darling Scarp". Unpublished Report. Dept. Fisheries and Wildlife. West. Aust.
- Beard, J.S. (1979). "Phytogeographic Regions". Chapter 4, In: "Western Landscapes", Edited by J.Gentilli, University of Western Australia Press, Nedlands, W.A.
- Blackall, W.E. and Grieve, B.J. (1974). "How to Know Western Australian Wildflowers. Parts I, II, III". University of Western Australia Press, Perth.
- Blackall, W.E. and Grieve, B.J. (1980). "How to Know Western Australian Wildflowers. Part IIIA," University of Western Australia Press, Perth.
- Blackall, W.E. and Grieve, B.J. (1981). "How to Know Western Australian Wildflowers. Part IIIB." University of Western Australia Press, Perth.
- Blackall, W.E. and Grieve, B.J. (1982) "How to Know Western Australian Wildflowers. Part IV." University of Western Australia Press, Perth.
- Bridgewater, P.B., (1981) "Potential application of the Zurich-Montpellier System of vegetation description and classification in Australia". In: Vegetation Classification in Australia, A.N. Gillison and D.J. Anderson, Eds, A.N.U. Press Canberra.
- Churchill, D.M., (1961). "The Tertiary and Quaternary vegetation and climate in relation to the living flora in South Western Australia". Ph.D. thesis, University of Western Australia.

Churchill, D.M. (1968). "The distribution of and prehistory of Eucalyptus diversicolor. F. Muell., E. marginata Donn Ex Sm., and E. calophylla R.Br. in relation to rainfall". Aust.J.Bot. 16,125-151.

- 1986, Perth.
- Australia.
- Western Australia.
- and Doude, O., eds. Engelmann, Leipzig.
- Perth.
- West. Aust. 28:11-87.

84.

Churchward, H.M. and Bettenay, E. (1973). "The physiographic significance of conglomeratic sediments and associated laterites in valleys of the Darling Plateau near Harvey, Western Australia". Geol. Soc. Australia Journ. 20: 309-317.

Churchward, H.M. and Batini, F.E. (1975). "Soil pattern and resources utilisation in the Wungong Brook Catchment, W.A.". CSIRO Aust. Div. Land Res. Man. Series No.1.

Churchward H.M. and McArthur, W.M. (1980). "Landforms and soils of the Darling Region". In "Atlas of Resources of the Darling Region", W.A. Dept of Conservation & Environment, Perth.

Dames and Moore (1986). "Gnangara Mound Groundwater Resources. Environmental Review and Management Programme". Report Prepared for Water Authority of Western Australia, November

Darling Range Study Group (1982). "Land Use in the Darling Range, Western Australia". Report to the Premier of Western

Department of Conservation and Environment (1980). "Atlas of Natural Resources Darling System Western Australia". Perth.

Diels, L. (1906). "Die Pflanzenwelt von West Australien sudlich des Wendekreises". Vol. 7 of Die Vegetation der Erde. Engler, A.

Environmental Protection Authority (1983). "Conservation Reserves for Western Australia. The Darling System - System 6. Part II: Recommendations for Specific Localities, Perth, Western Australia". Department of Conservation and Environment,

Gardner, C.A. (1942). "The vegetation of Western Australia, with special reference to the climate and soil". J. Proc. R. Soc.

- Gentilli, J. (1979). "Western Landscapes". University of Western Australia Press, Nedlands, W.A.
- Gillen, K. (1982). "Geographically Restricted Plants of the Jarrah and Karri Forests of South West Western Australia". Unpublished Report. Dept. Fisheries and Wildlife. West. Aust.
- Green J.W. (1985). "Census of the Vascular Plants of Western Australia". 2nd Edition, Western Australian Herbarium Department of Agriculture, Perth.
- Havel J.J. (1975a). "Site-vegetation mapping on the Northern Jarrah Forest (Darling Range) 1. Definition of site-vegetation types". W.A. Forests Dept. Bull. No.86.
- Havel J.J. (1975b). "Site-vegetation mapping on the Northern Jarrah Forest (Darling Range) 2. Location and mapping of sitevegetation types". W.A. Forests Dept. Bull.No.87.
- Havel, J.J. (1975c). "The Effects of Water Supply for the City of Perth, Western Australia, on Other Forms of Land Use". Landscape Planning 2:75-132.
- Havel, J.J. (1979). "Vegetation : Natural Factors and Human Activity". Chapter 5, In "Western Landscapes", Edited by J. Gentilli, University of Western Australia Press, Nedlands, W.A.
- Heddle, E.M., Havel, J.J. and Loneragan, O.W. (1980b). "Focus on Northern Jarrah Forest Conservation and Recreation Areas" West.Aust.For.Dept. Forest Focus No.22.
- Heddle, E.M., Loneragan, O.W. and Havel, J.J. (1980a). "Vegetation Complexes of the Darling System, Western Australia". In : "Atlas of Natural Resources Darling System Western Australia", Department of Conservation and Environment, Perth, W.A.
- Heddle, E.M. and Marchant, N. (1983). "The Status of Vegetation on the Scarp". In: Majer, J.D. (ed.) "Scarp Symposium". West. Aust. Inst. Tech., Bentley, Western Australia 11-16.

Kaeshagen, D.B. (1978). "Phytosociological and soil-litter fauna studies in the Northern Jarrah Forest". B.Sc. Hon. Thesis, Murdoch University.

Lange, T.R., (1960). "Rainfall and soil control of tree species distribution around Narrogin, Western Australia". J.Roy.Soc.W.Aust. 43:104-110.

Leigh, J. Briggs, J. and Hartley, W. (1981). "Rare and Threatened Australian Plants." Spec. Publ. No.7. Aust. Nat. Parks and Wildl. Serv., Commonwealth of Australia.

Marchant, N.G. and Keighery, G.J. (1979). "Poorly Collected and Presumably Rare Vascular Plants of Westerns Australia". Kings Park Research Notes. No. 5.

Marchant, N.G., Wheeler, J.R., Rye, B.L., Bennett, E.M., Lander, W.S. and MacFarlane, T.D. (1987). "Flora of the Perth Region". Western Australia Govt. Printer, Perth. (In Press).

Mattiske, E.M. & Associates (1983). "Plant communities of the Valley Systems in the Northern Jarrah Forest" Unpublished Report prepared for Alcoa of Australia Ltd., July 1983.

McArthur W.M., Churchward, H.M. and Hick, P.T. (1977). "Land forms and soils of the Murray River Catchment Area W.A.". CSIRO Aust. Div. Land Res. Man. Series No.3.

Patrick, S.J. and Hopper S.D. (1982). "A Guide to the Gazetted Rare Flora of Western Australia - Supplement 1". Dept. Fisheries and Wildlife, West. Aust. Report No.54.

Rohlf, J.F. (1973). "Hierarchial clustering using the minimum spanning tree. Algorithm Supplement" Computer J. 16(1) :93-95

West. Aust. Report No.42.

Rye, B.L. (1982). "Geographically Restricted Plants of Southern Western Australia". Dept. Fisheries and Wildlife, West. Aust. Report No.49.

Rye, B.L. and Hopper, S.D. (1981). "A Guide to the Gazetted Rare Flora of Western Australia". Dept. Fisheries and Wildlife,

Shea, S.R. (1975). "Preliminary investigations of the environment of the northern jarrah forest in relation to pathogenicity and survival of Phytophthora cinnamomi". Forests Dept. West.Aust.Bull.No.85.

- Sneath, P.H.A. and Sokal, R.R. (1973) "Principles of numerical taxonomy". Freeman, San Francisco.
- Speck, N.H. (1952). "Plant ecology of the metropolitan sector of the Swan Coastal Plain". M.Sc. thesis, University of Western Australia, Perth.
- Speck, N.H. (1958) "The vegetation of the Darling-Irwin botanical districts and an investigation of the distribution of the family Proteaceae in south-western Western Australia". Ph.D. thesis, University of Western Australia, Perth.
- Williams, R.F. (1932). "An ecological analysis of the plant communities of the jarrah region on a small area near Darlington". J. Proc. R. Soc. West. Aust. 18:105-124.
- Williams, R.F. (1945). "An ecological study near Beraking forest station". J. Proc. R. Soc. West. Aust. 31:19-31.
- Worsley Alumina Pty. Ltd. (1985). "Worsley Alumina Project : Flora and Fauna Studies, Phase Two" Worsley Alumina Pty. Ltd., Perth

FLORA LIST - FLORA & VEGETATION OF FOUR ALTERNATIVE WATER RESOURCE DEVELOPMENT SITES IN THE NORTHERN JARRAH FOREST OF W.A.

APPENDIX A1:

APPENDIX A1 : FLORA LIST - FLORA & VEGETATION OF FOUR ALTERNATIVE W.A.

1

HIL		SPECIES SCIENTIFIC NAME	SPECIES CODE
ODE			
1	Dicranaceae	Campylopus bicolor	451
2	Clathrinaceae	Cladia aggregata	454
		Cladia ferdinandii	453
3	Parmeliaceae	Parmelia spodochroa	452
		Parmelia verrucella	476
4	Siphul aceae	Siphula coriacea	455
5	Teloschistaceae	Caloplaca cinnabarina	268
6	Anthoceraceae	Anthoceros sp.	222
7	Adiantaceae	Cheilanthes austrotenuifolia	92
		Cheilanthes distans	93
1	Dennstaedtiaceae	Lindsaea linearis	94
		Pleurosorus rutifolius	95
		Pteridium esculentum	81
Ь	Zamlaceae	Macrozamia riedlei	75
6	Juncaginaceae	Triglochin procera	96
11	Poaceae	*Aira caryophyllea	459
		*Briza maxima	458
		*Vulpia myuros	456
		Danthonia caespitosa	97
		Danthonía setacea	98
		Microlaena stipoides	99
		Neurachne alopecuroidea	414
		Stipa campylachne	100 101
		Tetrarrhena laevis	101
32	Cyperaceae	*Cyperus tenellus	105
		Baumea ? vaginalis	438
		Baumea articulata	102
		Baumea juncea	103
		Baumea riparia	104 32
		Caustis dioica	417
		Cyathochaeta avenacea Gahnia ancistrophylla	106
		Gahnia ancistrophyrra Gahnia trifida	107
			108
		Isolepis cyperoides	481
		Isolepis nodosa Locidoscomo accustatum	481 63
		Lepidosperma angustatum	109
		Lepidosperma drummondii	110
		Lepidosperma gracile	
		Lepidosperma leptostachyum	111
		Lepidosperma longitudinale	112 113
		Leoidosperma pruinosum Lepidosperma pruinosum var. rigidulum	113

APPENDIX A1 : FLORA LIST - FLORA & VEGETATION OF FOUR ALTERNATIVE WATER RESOURCE DEVELOPMENT SITES IN THE NORTHERN JARRAH FOREST OF W.A.

APPENDIX A1 : FLORA LIST - FLORA WATER RESOURCE DEVELOPMENT SITES IN

AMIL		SPECIES	SPECIES	FAMILY FAMIL ODE NAME
CODE	NAME	SCIENTIFIC NAME	CODE	
32	Cyperaceae	Lepidosperma scabrum	480	54 Liliaceae
		Lepidosperma sp. (1)	117	
		Lepidosperma sp. (E)	116	
		Lepidosperma tenue		
		Lepidosperma tetraguetrum	64	55 Haemodoraceae
		Lepidosperma tuberculatum	65	
			115	
		Mesomelaena graciliceps	118	
		Mesomelaena tetragona	77	
		Schoenus aff. unispiculatus	120	
		Schoenus clandestinus	119	
		Schoenus nanus	475	
		Schoenus sp. (1)	121	
		Tetraria octandra	419	o0 Iridaceae
39	Restionaceae	Lepidobolus preissianus	122	
		Leptocarpus aristatus	123	
		Leptocarpus coangustatus / scariosus	66	
		Lepyrodia sp. (A)	124	
		Loxocarya ? flexuosa	127	55 Orchidaceae
		Loxocarya fasciculata	126	00 bi chi datata
		Loxocarya sp.	125	
		Lyginia barbata	74	
		Restio tremulus	130	
40	Centrolepidaceae	Aphelia cyperoides	128	
		Centrolepis aristata		
		centro sepro al Istata	129	
50	Philydraceae	Philydrella pygmaea	131	
54	Liliaceae	Agrostocrinum scabrum	139	
		Borya sphaerocephala	140	
		Burchardia umbellata	149	
		Caesia parviflora	141	70 Casuarinace
		Corynotheca micrantha	430	
		Dasypogon bromeliifolius	37	
		Dianella revoluta	422	
		Kingia australis	61	90 Proteacae
		Laxmannia sessiflora	142	
		Laxmannia squarrosa	143	
		Lomandra caespitosa	132	
		Lomandra collina	464	
		Lomandra hermaphrodita	133	
		Lomandra odora	134	
		Lomandra preissii		
		Lomandra purpurea	135	
		Lomandra sonderi	136	
		Sowerbaea laxiflora	137	
			431	
		Stypandra glauca	138	
		Thysanotus dichotomous	144	
		Thysanotus multiflorus	145	
		Thysanotus patersonii	146	
		Thysanotus thyrsoideus	147	
		Tricoryne elatior	148	

Conostylis psyllium Conostylis serrulata Conostylis setigera Conostylis setosa Haemodorum laxum Haemodorum paniculat Orthrosanthos laxus Patersonia juncea Patersonia occidenta Patersonia pygmaea Patersonia rudis Caladenia flava Caladenia huegelii Caladenia marginata Diuris laxiflora Elythranthera brunor Elythranthera emarg

& VEGETATION OF FOUR	ALTERNATIVE
IN THE NORTHERN JARRAH	FOREST OF W.A.
	COECIER

SPECIES	SPECIES
SCIENTIFIC NAME	CODE
Xanthorrhoea gracilis	90
Xanthorrhoea preissii	91
Xanthorrhoea reflexa	482
Anigozanthos manglesii	429
Conostylis aculeata	150
Conostylis psyllium	151
Conostylis serrulata	152
Conostylis setigera	153
Conostylis setosa	154
Haemodorum laxum	155
Haemodorum paniculatum	433
Orthrosanthos laxus	156
Patersonia juncea	157
Patersonia occidentalis	78
Patersonia pygmaea	158
Patersonia rudis	79
Caladenia flava	447
Caladenia huegelii	159
Caladenia marginata	160
Diuris laxiflora	161
Elythranthera brunonis	162
Elythranthera emarginata	472
Microtis orbicularis	163
Microtis unifolia	164
Prasophyllum macrostachyum	165
Pterostylis vittata	418
Thelymitra antennifera	166
Thelymitra crinita	167
Thelymitra nuda	168
Allocasuarina fraseriana	15
Allocasuarina huegeliana	16
Allocasuarina humilis	439
Adenanthos bargbigerus Adenanthos obovata Banksia attenuata Banksia grandis Banksia littoralis Banksia littoralis var. seminuda Bossiaea linophylla Conospermum ciliatum Conospermum huegelii Conospermum stoechadis Dryandra armata Dryandra aipinnatifida Dryandra praemorsa Dryandra sessilis Grevillea bioinnatifida	24 25 8 9 10 11 463 169 170 35 171 432 172 173 463 42

APPENDIX A1 : FLORA LIST - FLORA & VEGETATION OF FOUR ALTERNATIVE WATER RESOURCE DEVELOPMENT SITES IN THE NORTHERN JARRAH FOREST OF W.A.

AMILY	E ALUTA A		UARRAH FURESI OF W.A		WATER RES
CODE	FAMILY NAME	SPECIES	SPECIES		r FAMILY
		SCIENTIFIC NAME	CODE	FAMIL	LIANC
90 Protes	acae	Grevillea diversifolia		CODE	19114
		Grovillas deves ti	43	Tills	Amaranthaceae
		Grevillea drummondii var. pimelioides Grevillea endlicheriana	174	100	
		Grevillea glabrata	175		
			176		
		Grevillea pilulifera Grevillea autotia	177	112	Caryophyllaceae
		Grevillea pulchella	178	115	Car jopnin acces
		Grevillea quercifolia	179	110	Ranuncul aceae
		Grevillea synapheae	44	117	Randised accar
		Grevillea wilsonii	45		
		Hakea amplexicaulis	180	121	Lauraceae
		Hakea ceratophylla	47	131	Lauraceae
		Hakea cyclocarpa	46	. 10	Deservation
		Hakea erinacea	326	143	proseraceae
		Hakea incrassata	181		
		Hakea lissocarpha	48		
		Hakea marginata			
		Hakea petiolaris	182	10	
		Hakea prostrata	50		
		Hakea ruscifolia	437		
		Hakea stenocarpa	49		
		Hakea sulcata	183	152	Pittosporaceae
		Hakea trifurcata	184		
		Hakea undulata	425		
		Hakea varia	185		
		Isopogon asper	51		
		Isopogon buxifolius	186		
		Isopogon dubius	187		
		Isopogon sphaerocephalus	59	161	Rosaceae
		Persoonia angustiflora	188		
		Persoonia elliptica	189	163	Mimosaceae
			18		
		Persoonia longifolia Persoonis saccata	17		
			461		
		Petrophile biloba	82		
		Petrophile longifolia	190		
		Petrophile serruriae	462		
		Petrophile squamata	191		
		Petrophile striata	83		
		Stirlingia latifolia	85		
		Stirlingia simplex	192		
		Synaphea aff. gracillima	194		
		Synaphea gracillima	193		
		Synaphea petiolaris	87		
Santalacea	0		51		
	16	Exocarpos sparteus	195		
		Leptomeria cunninghamii	67		
		Santalum acuminatum	196		
01 acaceae			170		
o, acarddd		Olax benthamiana	197		
Loranthace			177		
een an criddee	ae	Nuytsia floribunda	12		
Palvacase			12	154 (Conclair
Pol ygonace,	48	Muehlenbeckia adpressa	198	104 (Caesalpiniaceae

APPENDIX A1 : FLORA LIST - FLORA & VEGETATION OF FOUR ALTERNATIVE WATER RESOURCE DEVELOPMENT SITES IN THE NORTHERN JARRAH FOREST OF W.A.

*Silene gallica
Clematis pubescens Ranunculus colonor
Cassytha racemosa
Drosera erythrorhi; Drosera gigantea Drosera leucoblast; Drosera menziesii Drosera neessii Drosera platystigm; Drosera stolonifer;
Billardiera candida Billardiera coerula Billardiera drummor Billardiera floribu Billardiera variifo Sollya heterophylla
*Acaena echinata
Acacia alata Acacia barbinervis Acacia browniana Acacia dentifera Acacia divergens Acacia drummondii s Acacia ephedroides Acacia extensa Acacia lateriticola Acacia lateriticola Acacia leptoneura Acacia nervosa Acacia obovata Acacia oncinophylla Acacia preissiana Acacia pulchella va Acacia saligna Acacia stenoptera Acacia wildenowian Paraserianthes loph
Labichea punctata
Aotus cordifolia

SPECIES SCIENTIFIC NAME	SPECIES CODE
Ptilotus declinatus	199
Ptilotus manglesii	444
Ptilotus polystachyus	200
*Silene gallica	201
Clematis pubescens	34
Ranunculus colonorum	202
Cassytha racemosa	203
Drosera erythrorhiza	421
Drosera gigantea	204
Drosera leucoblasta	205
Drosera menziesii	206
Drosera neessii	207
Drosera platystigma	208
Drosera stolonifera ssp. stolonifera	209
Billardiera candida	210
Billardiera coeruleo-punctata	211
Billardiera drummondiana var. collina	212
Billardiera floribunda	213
Billardiera variifolia	214
Sollya heterophylla	479
*Acaena echinata	215
Acacia alata	19
Acacia barbinervis	216
Acacia browniana	435
Acacia dentifera	217
Acacia divergens	218
Acacia drummondii ssp. drummondii	219
Acacia ephedroides	220
Acacia extensa	20
Acacia lateriticola	221
Acacia leptoneura	223
Acacia nervosa	224
Acacia obovata	225
Acacia oncinophylla	226
Acacia preissiana	21
Acacia pulchella	227
Acacia pulchella var. goadbyi	228
Acacia saligna	22
Acacia stenoptera	229
Acacia urophylla	23
Acacia willdenowiana	230
Paraserianthes lophantha	27
Labichea punctata	231
Aotus cordifolia	232

A1-6. 1

APPENDIX A1 : FLORA LIST - FLORA & VEGETATION OF FOUR ALTERNATIVE WATER RESOURCE DEVELOPMENT SITES IN THE NORTHERN JARRAH FOREST

APPENDIX A1 : FLORA LIST - FLORA & VEGETATION OF FOUR ALTERNATIVE RCE DEVELOPMENT SITES IN THE NORTHERN JARRAH FOREST OF W.A.

FAMILY	FAMILY	SPECIES	TOREST OF V.A.	MATER RESOU
CODE	NAME	SCIENTIFIC NAME	SPECIES	FAMILY
165 Papili	ionaceae	Bassiana anui (-1)	CODE	FARTELT NAME
		Bossiaea aquifolium Bossiaea amin	30	
		Bossiaea eriocarpa Bossiaea ornata	233	175 Rutaceae
		Bossiaea urhata	31	The second
		Bossiaea spinescens	234	
		Chorizema dicksonii	235	
		Chorizema ilicifolium	33	
		Chorizema rhombeum	236	182 Tremandraceae
		Daviesia cordata	428	1-
		Daviesia decurrens	*20 38	
		Daviesia hakeoides		183 Polygalaceae
		Daviesia horrida	237	100
		Daviesia longifolia	238	
		Daviesia preissii	239	
		Daviesia rhombifolia	240	185 Euphorbiaceae
		Dillwynia sp. (A)	420	100 - 1
		Eutaxia aff. densifolia	40	
		Eutaxia virgata	241	
		Gastrolobium calvcinum	242	
		Gastrolobium epacridoides	41	
		Gastrolobium spinosum	243	202 Stackhousiace
		Gastrolobium villosum	470	
		Gompholobium ? venustum	244	
		Gompholobium aristatum	251	
		Gompholobium knightianum	245	207 Sapindaceae
		Gompholobium marginatum	246	
		Gompholobium polymorphum	247	
		Gompholobium preissii	248	
		Gompholobium shuttleworthii	249	215 Rhamnaceae
		Hardenbergia comptoniana	250	TTO INTERNITETING
		Hovea chorizemifolia	478	
		Hovea pungens	56	
		Hovea trisperma	448	
		Jacksonia ala	252	
		Jacksonia alata Jacksonia (Jacksonia (Jacksonia (Jacksonia (Jacksonia (Jacksonia (Jacksonia (Jacksonia (Jacksonia (Jacksonia (J	253	223 Sterculiaceau
		Jacksonia furcellata	254	
		Kennedia coccinea	60	
		Kennedia prostrata	424	
		Mirbelia dilatata	413	
		Mirbelia spinosa Duulat	255	
		Oxylobium capitatum	256	226 Dilleniaceae
		Ūxylobium linarifolium		440 DITTENIACEAE
		Sphaerolobium medium	257	
		Sphaerolobium scabriusculum	84	
		Viminaria juncea	258	
Geraniaceae			426	
		Pelargonium ? littorale	075	
inaceae			259	
		Linum marginale		
utaceae			260	
.e.orc96		Asterolasia pallida		
		Boronia busselliana	261	
		Boronia crenulata var. gracilis	262	
		Boronia defoliata	263	
		Boronia fastigiata	264	
			265	

Comesperma calymega Comesperma ciliatum Comesperma virgatum Amperea ? protensa Calycopeplus ephedro: Monotaxis grandiflor Phyllanthus calycinu Poranthera microphy? Stackhousia huegelii Stackhousia huegelii Tripterococcus brund Dodonaea ceratocarpa Dodonaea concinna Dodonaea pinifolia Cryptandra arbutifi Cryptandra nutans Spyridium sp. (1) Trymalium floribund Trymalium ledifolium Lasiopetalum bracte Lasiopetalum florib Lasiopetalum glabra Thomasia foliosa Thomasia paniculata

MENT SITES IN THE NORTHERN COMPANY	
SPECIES SCIENTIFIC NAME	SPECIES CODE
Boronia ramosa ssp. ethifolia	266
Boronia viminea	267
Biplolaena microcephala var. drummondii	39
Eriostemon spicatus	269
Tetratheca hirsuta	270
Tetratheca nuda	271
Comesperma calymega	272
Comesperma ciliatum	273
	423
Comesperma virgatum	
Amperea ? protensa	274
Calycopeplus ephedroides	275
Monotaxis grandiflora	276
Phyllanthus calycinus	80
Poranthera microphylla	277
	278
Stackhousia huegelii	279
Stackhousia huegelii / pubescens	280
Tripterococcus brunonis	200
Dodonaea ceratocarpa	281
Dodonaea concinna	282
Dodonaea pinifolia	283
	004
Cryptandra arbutiflora	284
Cryptandra nutans	285
Spyridium sp. (1)	286
Trymalium floribundum	89
Trymalium ledifolium	88
Lasiopetalum bracteatum	287
Lasiopetalum floribundum	62
Lasiopetalum glabratum	288
Thomasia foliosa	289
Thomasia paniculata	290
	291
Hibbertia acerosa	441
Hibbertia aff. aurea	299
Hibbertia aff. serrata	292
Hibbertia amplexicaulis	440
Hibbertia aurea	54
Hibbertia commutata	293
Hibbertia enervia	273
Hibbertia huegelii	52
Hibbertia hypericoides	295
Hibbertia nymphaea	296
Hibbertia ovata	297
Hibbertia perfoliata	298
Hibbertia pilosa	270
Hibbertia polystachya	53
Hibbertia rhadinopoda	00

APPENDIX A1 : FLORA LIST - FLORA & VEGETATION OF FOUR ALTERNATIVE WATER RESOURCE DEVELOPMENT SITES IN THE NORTHERN JARRAH FOREST OF W.A.

FAMILY FAMILY CODE NAME	SPECIES SCIENTIFIC NAME	SPECIES CODE		
226 Dilleniaceae	Hibbertia stellaris			
	Hibbertia subvaginata	442		
		300		
243 Violaceae	Hybanthus debilissimus	201		
	Hybanthus floribundus ssp. floribundus	301		
		302		
263 Thymelaeaceae	Pimelea angustifolia			
	Pimelea argentea	303		
	Pimelea ciliata	304		
	Pimelea imbricata var. piligera	305		
	Pimelea preissii	306		
	Pimelea spectabilis	307		
	Pimelea suaveolens	308		
	Pimelea sylvestris	309		
	state syntestins	310		
73 Myrtaceae	Agonis linearifolia			
	Astartea fascicularis	26		
	Baeckea camphorosmae	28		
	Calothamnus quadrifidus	29		
	Calothamnus quadrificus Calothamnus rupestris	311		
	Calvenaumus rupestris	312		
	Calytrix depressa	313		
	Darwinea aff. citriodora	315		
	Darwinea citriodora	314		
	Darwinea thymoides	316		
	Eucalyptus calophylla	1		
	Eucalyptus drummondii	317		
	Eucalyptus laeliae	2		
	Eucalyptus marginata	4		
	Eucalyptus megacarpa	3		
	Eucalyptus patens	5		
	Eucalyptus rudis	6		
	Eucalyptus wandoo	7		
	Hypocalymma angustifolium	57		
	Hypocalymma cordifolium	58		
	Kunzea recurva	318		
	Leptospermum erubescens	319		
	Melaleuca aff. scabra	325		
	Melaleuca lateritia	320		
	Melaleuca pauciflora			
	Melaleuca polygaloides	321		
	Melaleuca preissiana	322		
	Melaleuca radula	13		
	Melaleuca rhaphiophylla	323		
	Melaleuca scabra	14		
	Melaleuca viminea	324		
	Pericalymma ellipticum	76		
	Verticordia acerosa	68		
	Verticordia huegelii	327		
	Verticordia plumosa	328		
		329		
Haloragaceae	Glischrocaryon aureum var. angustifolium			
	Glischrocaryon aureum var. aureum	330		
	Gonocarpos benthamii	331		
		332		

276

APPENDIX A1 : FLORA LIST - FLORA & VEGETATION OF FOUR ALTERNATIVE WATER RESOURCE DEVELOPMENT SITES IN THE NORTHERN JARRAH FOREST OF W.A.

CODE FAMILY	FAMILY SPECIES NAME SCIENTIFIC NAME					
	6	CODE				
276 Haloragaceae	Gonocarpos cordiger	333				
281 Apiaceae	Actinotus leucocephalus	334				
	Eryngium rostratum	450				
	Homalosciadium homalocarpum	335				
	Pentapeltis peltigera	412				
	Platysace compressa	336				
	Platysace tenuissima	337				
	Trachymene pilosa	338				
	Xanthosia atkinsoniana	466				
	Xanthosia candida	339				
	Xanthosia huegelii	471				
288 Epacridaceae	Andersonia aristata	436				
	Andersonia lehmanniana	340				
	Astroloma ciliatum	416				
	Astroloma glaucescens	473				
	Astroloma humifusum	465				
	Astroloma pallidum	341				
	Leucopogon australis	342				
	Leucopogon capitellatus	69				
	Leucopogon cordatus	70				
	Leucopogon nutans	70				
	Leucopogon propinquus	71 72				
	Leucopogon pulchellus	427				
	Leucopogon sp. (1)	445				
	Leucopogon sp. (2)					
	Leucopogon sprengeliodes	446				
	Leucopogon strictus	343				
	Leucopogon verticillatus	344				
	Styphelia tenuiflora	73 86				
3 Primulaceae	*Anagallis arvensis	457				
2 Loganiaceae	Logania serpyllifolia	345				
A Magurathana		340				
3 Menyanthaceae	*Centaurium spicatum	467				
	Villarsia albiflora	346				
lamiaceae	Hemiandra pungens	347				
	Hemigenia incana	348				
	Hemigenia ramosissima	349				
	Hemigenia sericea var. parviflora	350				
	Hemigenia sericea var. sericea	351				
	Microcorys longifolia	352				
Scrophulariaceae	*Bellardia trixago	353				
Lentibulariaceae	Polypompholyx multifida	354				
	Polypompholyx tenella	355				
	Utricularia inaequalis	356				

A1-9.

APPENDIX A1 : FLORA LIST - FLORA & VEGETATION OF FOUR ALTERNATIVE WATER RESOURCE DEVELOPMENT SITES IN THE NORTHERN JARRAH FOREST OF W.A.

FAMILY		SPECIES	SPECIES
CODE	NAME	SCIENTIFIC NAME	CODE
331 F	Rubiaceae		
		Opercularia hispidula Opercularia vaginata	443
100 0		oper curar la vagiliata	358
	ampanul aceae	Wahlenbergia preissii	359
340 L	obeliaceae	Isotoma hypocrateriformis	360
		Lobelia alata	361
		Lobelia rhytidosperma	362
341 60	oodeniaceae	Brunoniana australis	401
		Dampiera alata	434
		Dampiera hederacea	36
		Dampiera lavendulacea	363
		Dampiera linearis	364
		Dampiera trigona	365
		Goodenia aff. helmsii	366
		Goodenia caeru}ea	370
		Goodenia fasciculata	367
		Lechenaultia biloba	368
			4 <mark>15</mark>
		Oleania paucidentata Scaevola plandulifere	<mark>44</mark> 9
		Scaevola glandulifera	369
		Scaevola lanceolata	371
		Scaevola pilosa	469
		Scaevola striata	372
		Velleia trinervis	373
13 Sty	ylidiaceae	Levenhookia pusilla	374
		Levenhookia stipitata	375
		Stylidium affine	
		Stylidium amoenum	376
		Stylidium breviscapum	377
		Stylidium brunonianum	378
		Stylidium bulbiferum	379
		Stylidium calcaratum var. calcaratum	380
		Stylidium canaliculatum	381
		Stylidium carnosum	382
		Stylidium emarginatum	383
		Stylidium hispidum	384
		Stylidium junceum	385
		Stylidium lineatum	386
		Stylidium piliferum	387
		Stylidium puliterum Stylidium pubigerum	388
			390
		Stylidium pulchellum Stylidium purbaataat	391
		Stylidium pychnostachyum	389
		Stylidium repens	392
		Stylidium roseo-alatum	393
		Stylidium schoenoides	394
Aste	raceae	*Ursinia anthemoides	***
		Brachycome iberidifolia	410
		Brachycome pusilla	395
		Chrysocoryne ? pusilla	396
			177
		Craspedia sp. (A)	477 397

APPENDIX A1 : FLORA LIST - FLORA & VEGETATION OF FOUR ALTERNATIVE WATER RESOURCE DEVELOPMENT SITES IN THE NORTHERN JARRAH FOREST OF W.A.

FAMILY FAMILY CODE NAME	SPECIES SCIENTIFIC NAME	SPECIE CODE
345 Asteraceae	Gnaphalium sphaericum	398
	Helichrysum bracteatum	399
	Helipterum cotula	400
	Helipterum manglesii	401
	Lagenifera huegelii	402
	Podolepis canescens	403
	Podolepis gracilis	404
	Podolepis lessonii	405
	Senecio cahillii	460
	Senecio hispidulus	406
	Senecio leucoglossus	407
	Siloxerus humifusus	408
	Trichocline spathulata	409
	Waitzia paniculata	411
400 Not Applicable	~No species name for 474	474
400 Not Applicable		
2		

A1-11.

TO BE RARE OR GEOGRAPHICALLY RESTRICTED

B1: MUNDARING B2: CANNING B3: SOUTH CANNING

PENDIX B:

EVALUATION OF SPECIES CURRENTLY CONSIDERED

B4: NORTH DANDALUP

APPENDIX B1: EVALUATION OF RARE AND RESTRICTED SPECIES - MUNDARING

*

		Total Occur.	Location			Effect	Site-
Species Name	Species Code		Code Transect				Veg. Type
Acacia barbinervis	216	0	-	-		-	-
Aotus cordifolia	232	0	-	-		-	-
Billardiera drummondiana							
var. collina	212	2	38	8 A	0	UO	CR
			39	8 A	50	UO	R
Boronia crenulata var.							
gracilis	263	0	-	-		-	-
Calothamnus rupestris	312	0	-	-		-	-
Conospermum huegelii	170	2	21	3A 2		AM	G
			113	2C	0	ML	G
Conostylis setosa	154	3	87	17A :		LO	M
			52		50	UO	LG
			76	15A :		SR	YQ
Dryandra praemorsa	173	3	23	3B (AM	QR
			21	3A a		AM	G
			113	2C	0	UO	G
Eucalyptus laeliae	2	-	-	-		-	-
Gastrolobium epacridoides Grevillea drummondii	243	1	-	above	4B50	AM	G
var. pimelioides	174	13	-	23B	50	LO	W
			-	23B	100	ML	WG
				23B	150	AM	WG
				ЗA	50	UO	WQ
				ЗA	100	ML	WP
				ЗA	150	ML	PQ
				ЗA	250	AM	G
				3 B	100	AM	QR
				7A	0	SR	W
				7A	50	SR	Q
				7A		UO	WG
					150	AM	RG
				7A	200	AM	RG
Hibbertia nymphaea	295	-	-	-	_	-	-
Hibbertia pilosa	298	17	-	24A	0	SR	W
			-		100	UO	Z
			-		150	AM	Z
			-	3A	150	ML.	PQ

B2	

Species Name	Species Code	Total Occur.		ocation Transect	Effect of Flooding	Site- Veg. Type
Hibbertia pilosa (cont)				3B 50	UO	
(cond)			-	3B 100	AM	QR
			_	13A 100	LO	QR
			_	13A 150	UO	WQ
			-	13A 200	ML	WQ
			-	13A 250	AM	WQ
			-	13B 50	SR	WQ
			-	13B 150	UO	WQ
			-	13B 250	AM	YQW Wg
			-	7A 50	SR	Q
			-	13B 100	LO	YQ
			-	7A 150	AM	RG
			-	7A 200	AM	RG
_asiopetalum bracteatum	287	0	-	-	-	-
asiopetalum glabratum	288	0	-	-	-	-
_epyrodia sp. (A)	124	0	-	-	-	-
ficrocorys longifolia	352	1	-	Near 2A 100	SR	CQ
Petrophile biloba	82	1	-	1A 350	AM	G
Senecio leucoglossus	407	0		-		-
Tetratheca nuda	271	1	-	1A 350	AM	G

APPENDIX B1: EVALUATION OF RARE AND RESTRICTED SPECIES - MUNDARING (Cont.)

			Lo	cation	Effect	Site-
Species Name	Species Code	Total Occur.	Code Transect		of Floodi ng	Veg. Type
Acacia barbinervis	216	1	371	16B 100	AM	SP
Actus cordifolia Billardiera drummondiana	232	1	341	10A 0	At SR	С
var. collina	212	0	-	-	-	-
Boronia crenulata var.	263	0	-	-	-	-
gracilis	312	9	310	2B 100	AM	RG
Calothamnus rupestris	512	2	311	2B 150	AM	RG
			320	4A 0	SR	R
			359	15A 0	SR	CR
			360	15A 50	SR	R
			361	15A 100	SR	WR
			364	15B 100	ML	SR
			366	16A 50	LO	WR
			370	16B 50	ML	R
Conospermum huegelii	170	0	-	-	-	-
Conostylis setosa	154	0	-	-	-	-
Dryandra praemorsa	173	1	362	15A 150	AM	SR
Eucalyptus laeliae	2	1	375	19A O	SR	GR
Gastrolobium epacridoide Grevillea drummondii	es 243	0	-	-	-	-
var. pimelioides	174	0	-	-	-	-
Hibbertia nymphaea	295	0	-	-	-	-
Hibbertia pilosa	298	3	332	7A 100	AM	Т
nibber cia priosa			338	9A 50	SR	T
			348	12A 50	LO	ST
Lasiopetalum bracteatum	287	4	306	2A 0	SR	С
Lastoperatum bracocatam			361	15A 100	SR	WR
			366	16A 50	L0	WR
			371	16B 100	AM	SP
Lasiopetalum glabratum	288	0	-	-	-	-
Lepyrodia sp. (A)	124	1	1	16B 0	SR	CR
Microcorys longifolia	352	0	-	-		-
Petrophile biloba	82	0	-	-	-	-
Senecio leucoglossus	407	0	-	-	-	-
Tetratheca nuda	271	0	-	-	-	-

			Loc	cation	Effect	Site-
Species Name	Species Code	Total Occur.	Code Transect		of Floodi ng	Veg. Type
Acacia barbinervis	216	1	371	16B 100	AM	SP
Aotus cordifolia Billardiera drummondiana	232	1	341	10A 0	At SR	С
var. collina	212	0	-	-	-	-
Boronia crenulata var.	263	0	-	-	-	-
gracilis		9	310	2B 100	AM	RG
Calothamnus rupestris	312	3	311	2B 150	AM	RG
			320	4A 0	SR	R
			359	15A 0	SR	CR
			360	15A 50	SR	R
			361	15A 100	SR	WR
			364	15B 100	ML	SR
			366	16A 50	LO	WR
			370	16B 50	ML	R
or an armum buogolij	170	0	-	-	-	-
Conospermum huegelii	154	0	-	-	-	-
Conostylis setosa	173	1	362	15A 150	AM	SR
Dryandra praemorsa	2	1	375	19A O	SR	GR
Eucalyptus laeliae Gastrolobium epacridoides Grevillea drummondii	_	0	-	-	-	-
	174	0	-	-	-	-
var. pimelioides Hibbertia nymphaea	295	0	_	-	-	-
Hibbertia pilosa	298	3	332	7A 100	AM	Т
nibbercia priosa	200	-	338	9A 50	SR	Т
			348	12A 50	LO	ST
Lasiopetalum bracteatum	287	4	306	2A 0	SR	C
Las interation practed ton			361	15A 100	SR	WR
			366	16A 50	L0	WR
			371	16B 100	AM	SP
Lasiopetalum glabratum	288	0	-	-	-	-
Lepyrodia sp. (A)	124	1	1	16B 0	SR	CR
Microcorys longifolia	352	0	-	-	-	-
Petrophile biloba	82	0	-	-	-	-
Senecio leucoglossus	407	0	-	-	-	-
Tetratheca nuda	271	0	-	-	-	-

APPENDIX B3: EVALUATION OF RARE AND RESTRICTED SPECIES - SOUTH CANNING

Location Effect Site-Species Name Species Total of Veg. Code Occur. Code Transect Flooding Туре -----Acacia barbinervis 216 6 1A 100 -AM Μ 1A 150 AM H 1B 100 ML H 1B 200 AM ZH 3A 100 ML SZ 3A 150 AM SZ Aotus cordifolia 232 0 -Billardiera drummondiana var. collina 212 0 Boronia crenulata var. gracilis 263 0 -Calothamnus rupestris 312 0 --Conospermum huegelii 170 0 -Conostylis setosa 154 20 (11 AM) --0,P,S,T Dryandra praemorsa 173 5 _ 1B 200 AM ZH 3A 200 AM Ζ 3A 300 AM М 3A 450 AM MG 8A 250 AM R Eucalyptus laeliae 2 0 --Gastrolobium epacridoides 243 0 Grevillea drummondii var. pimelioides 174 0 --Hibbertia nymphaea 295 8 4A 0 LL CR 6A 0 LL С 11A 0 LL AC 11A 50 LL AC 11A 100 LL AC 11B 50 LL AX 15A O LO AC 16A 0 LO CQ Hibbertia pilosa 298 54 -(14 AM) S,T,W,Z Lasiopetalum bracteatum 287 0 ~ --Lasiopetalum glabratum 288 11 -2A 200 ΗZ AM 2B 550 AM Y 3A 100 LO SZ 5B 50 LO WS

APPENDIX B3: EVALUATION OF RARE AND RE Species Tota Species Name 0ccu Code -----Lasiopetalum glabratum (Cont) Lepyrodia sp. (A) 124 0 Microcorys longifolia 352 0 Petrophile biloba 82 0 407 0 Senecio leucoglossus 3 271 Tetratheca nuda

B4

ESTRI	(Cont.)			
	Lo	cation	Effect	Site- Veg.
al			of	
ur.	Code	Transect	Flooding	Туре
		5B 100	ML	WY
		12B 400	ML	ST
		12B 500	AM	ST
		15B 150	AM	EH
		16A 150	LO	Z
		16B 200	LO	ZW
		18B 100	AM	Z
	-	-	-	-
	-	-	-	-
	-	-	-	-
	-	-	-	-
	-	3B 150	LO	М
		3B 200	LO	М
		3B 250	LO	W

B5

B6

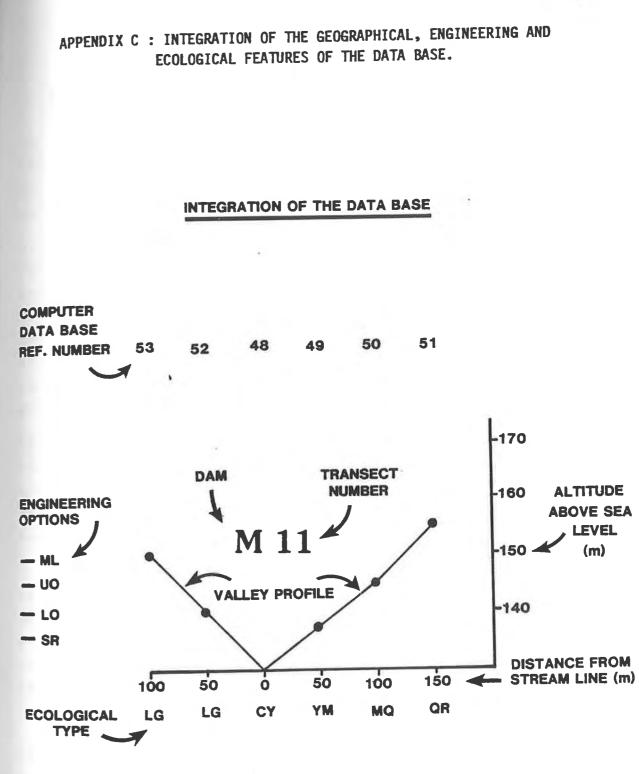
APPENDIX B4: EVALUATION OF RARE AND RESTRICTED SPECIES - NORTH DANDALUP

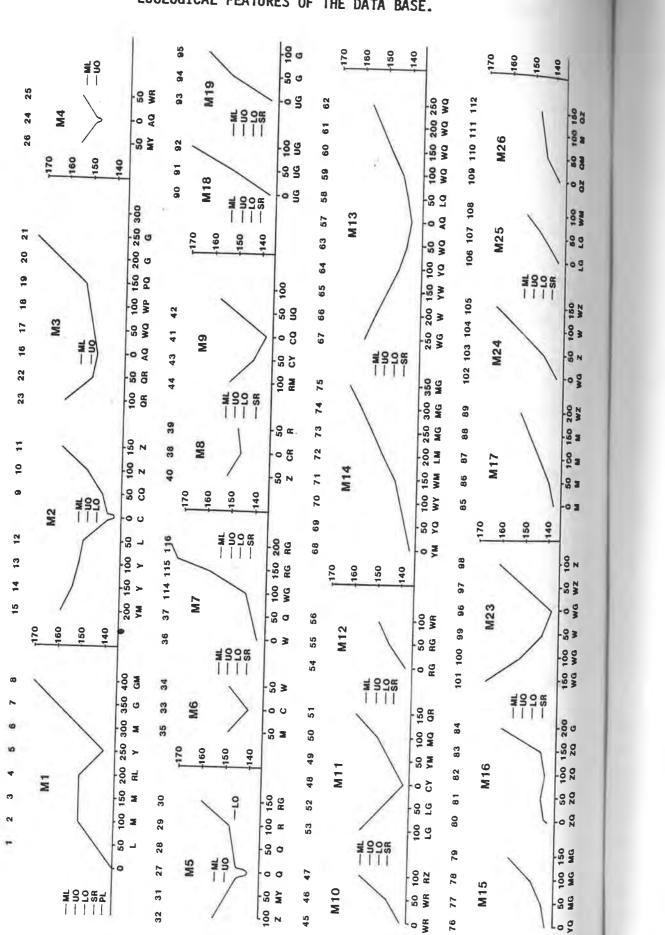
Species Name	Species	Total	l	ocation	Effect	Site Veg. Type
	Code	Occur.	Code	e Transect	of Flood in g	
Acacia barbinervis	216	1	155	1B 100	AM	
Aotus cordifolia	232	0	-	- 100	AM	SP
Billardiera drummondiar	na				-	-
var. collina	212	0	-	-		
Boronia crenulata var.					-	-
gracilis	263	2	152	1A 50	м	
Co.1.44			154	1B 50	ML	WP
Calothamnus rupestris	312	0	-	- 10	ML	WP
Conospermum huegelii	170	0	-	_	-	-
Conostylis setosa	154	21	-	- (Eon	- Dot-12-0	
Dryandra praemorsa	173	1	164	- (FOF 3A 100	Details See	
Eucalyptus laeliae	2	10	162	3A 0	SPILLWAY	RG
			163	3A 50	SPILLWAY	CG
			164	3A 100	SPILLWAY	RG
			166	3A 100 3A 200	SPILLWAY	RG
			167		SPILLWAY	RG
			168	3A 250 4A 0	SPILLWAY	RG
			169		LL	CG
			109	4A 50	LL	WG
			170	4A 100	LL	WG
			172	4A 150	LL	WG
Gastrolobium epacridoides	243	0	1/2	4A 200	LL	WG
Grevillea drummondii		U		-	-	-
var. pimelioides	174	0				
libbertia nymphaea	295	0			-	-
libbertia pilosa	298	13	42	-	-	-
asiopetalum bracteatum	287	0	-	- (For De	etails See T	ext)
asiopetalum glabratum	288	0	G 2	-	-	-
epyrodia sp. (A)	124	0	-	-	-	-
licrocorys longifolia	352	0	-	-	-	-
etrophile biloba	82	0		-	-	-
enecio leucoglossus	407	4	-	-	-	-
-		7		2A 50	ML	TQ
				2A 100		Т
				IB 150	LO	ST
etratheca nuda	271	0	217 8	BA 100	AM	Т
	-/ 1	U	-	-		-

INTEGRATION OF THE GEOGRAPHICAL, ENGINEERING

APPENDIX C :

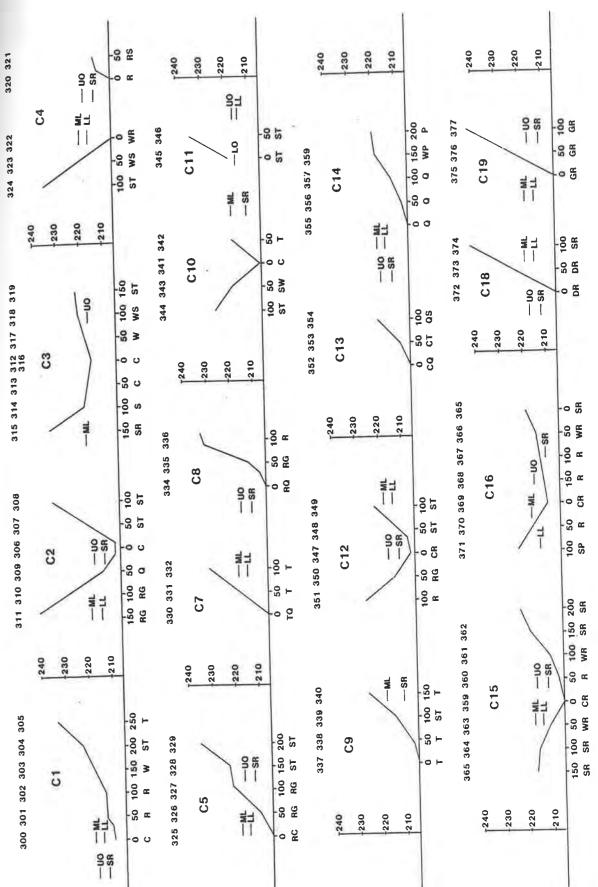
AND ECOLOGICAL FEATURES OF THE DATA BASE.



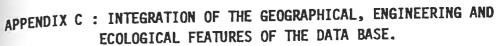


APPENDIX C : INTEGRATION OF THE GEOGRAPHICAL, ENGINEERING AND ECOLOGICAL FEATURES OF THE DATA BASE.


ECOLOGICAL FEATURES OF THE DATA BASE.



C2.



C3.



APPENDIX C : INTEGRATION OF THE GEOGRAPHICAL, ENGINEERING AND ECOLOGICAL FEATURES OF THE DATA BASE.

250

1-1

260

-10

1-

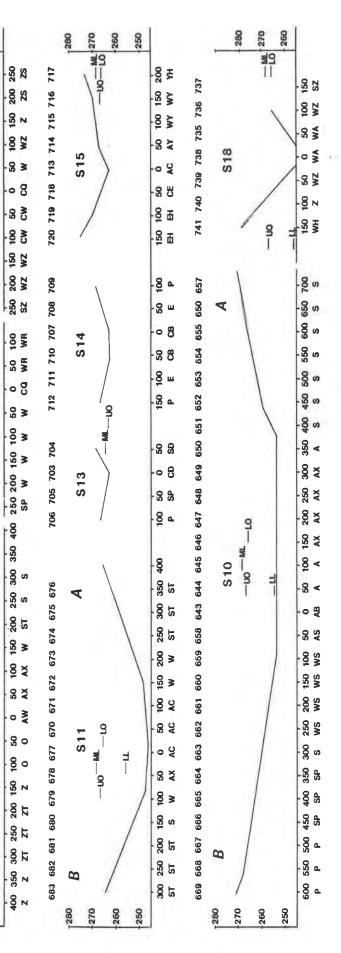
260

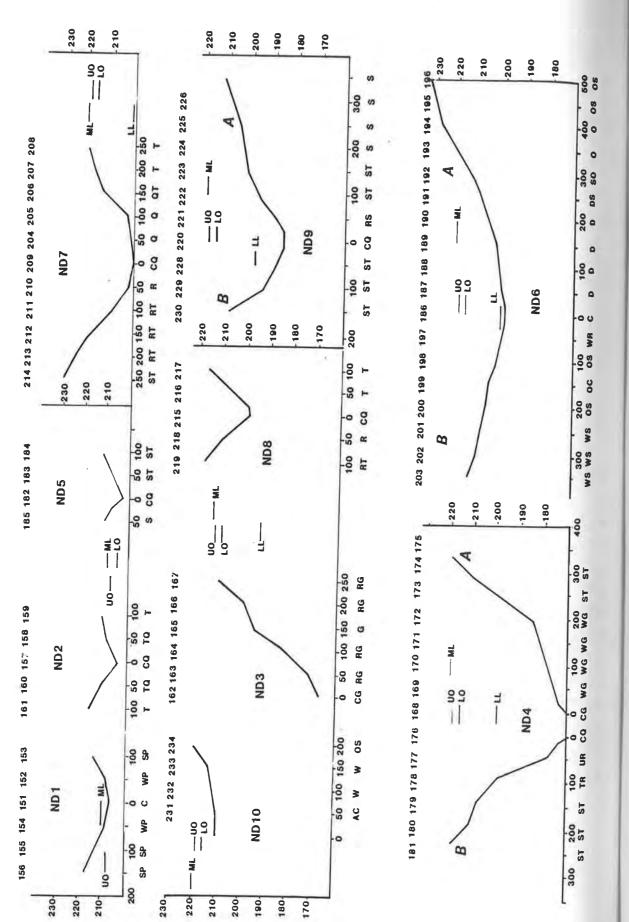
250

400

350

C5.





APPENDIX C : INTEGRATION OF THE GEOGRAPHICAL, ENGINEERING AND ECOLOGICAL FEATURES OF THE DATA BASE.

SUMMARY OF INDICATOR SPECIES AND ASSOCIATED SPECIES IN R & G TYPES AND THEIR DERIVATIVES

> D1: MUNDARING D2: CANNING D3: SOUTH CANNING D4: NORTH DANDALUP

C6.

APPENDIX D:

APPENDIX D1: SUMMARY OF INDICATOR SPECIES AND ASSOCIATED SPECIES IN R & G TYPES AND THEIR DERIVATIVES AT MUNDARING

Species Code	Species
16	Allocasuarina huegeliana
54	Hibbertia commutata
64	Lepidosperma tenue
138	Stypandra glauca
140	Borya sphaerocephala
204	Drosera gigantea
300	Hibbertia subvaginata
313	Calytrix depressa
451	Campylopus sp.
455	Siphula coriacea
39	Diplolaena microcephala
	var. drummondii
42	Grevillea bipinnatifida
53	Hibbertia rhadinopoda
88	Trymalium ledifolium
92	Cheilanthes austrotenuif
112	Lepidosperma longitudina
143	Laxmannia squarrosa
175	Grevillea endlicheriana
176	Grevillea glabrata
234	Bossiaea spinescens
255	Mirbelia spinosa
278	Stackhousia huegelii
324	Melaleuca scabra
380	Stylidium bulbiferum
476	Parmelia verrucella
1	Eucalyptus calophylla
4	Eucalyptus marginata
5	Eucalyptus patens
29	Baeckea camphorosmae
48	Hakea lissocarpha
52	Hibbertia hypericoides
57	Hypocalymma angustifoliu
75	Macrozamia riedlei
78	Patersonia occidentalis
80	Phyllanthus calycinus
91	Xanthorrhoea preissii
141	Caesia parviflora
148	Tricoryne elatior
- 10 ⁻	

G1 GW G2 GL GM MG LR MR WR DR WG UG ÷ +* * * + -+ -* --+ _ +-+ _ _ _ + * ifolia + nale _ * -.... 4 * * + + + + -+* * * um * -* *

D1.

APPENDIX D1: SUMMARY OF INDICATOR SPECIES AND ASSOCIATED SPECIES IN R & G TYPES AND THEIR DERIVATIVES AT MUNDARING

172 Dryandra nivea - * - + * + * + * * * * 174 Grevillea drummondii - * - + - + * * * * * * 174 Grevillea drummondii - * - + - + * * * * * * * 174 Grevillea drummondii - * - + - + - + - + - + + + * 175 Acacia pulchella - * - + - + - + - + - + + + + + + + + +	Specie: Code	s Species	GI	l GW WG			iL (GM	MG	LR	MR	WR DR
var. pimelioides * - - + 227 Acacia pulchella - * + - - 248 Gompholobium polymorphum + - - - - 298 Hibbertia pilosa - + - - - - 306 Pimelea imbricata var. piligera + - - - - 319 Leptospermum erubescens * - - - - - 334 Actinotus leucocephalus + - - - - - 414 Neurachne alopecuroidea + + * + + + + 6 Eucalyptus rudis - + + - - + + 7 Eucalyptus rudis - + + - - + + + + 6 Eucalyptus vandoo - - * * + + - - + + - - - <td></td> <td></td> <td>-</td> <td>*</td> <td></td> <td> +</td> <td> /</td> <td> +</td> <td>+</td> <td>*</td> <td>*</td> <td>*</td>			-	*		 +	 /	 +	+	*	*	*
227 Acacia pulchella - * - + - + - * + + + + + + + + + + + +	1/4											
248 Gompholobium polymorphum + - + - + -	227		-		-	-	-		-	-	-	+
298 Hibbertia pilosa + -			-	*	-	+	-	•	+	-	*	+
306 Pimelea imbricata 319 Leptospermum erubescens + 334 Actinotus leucocephalus + 405 Podolepis lessonii + 414 Neurachne alopecuroidea + + 6 Eucalyptus rudis - + 7 Acacia saligna - + 7 Eucalyptus wandoo - + + 7 Eucalyptus wandoo - - + + 7 Eucalyptus wandoo - - + + - 7 Eucalyptus wandoo - - * + - - 155 Haemodorum laxum - - + + <td></td> <td>Hibbertia nilees</td> <td>-</td> <td>-</td> <td>-</td> <td>-</td> <td>-</td> <td></td> <td>-</td> <td>-</td> <td>-</td> <td>-</td>		Hibbertia nilees	-	-	-	-	-		-	-	-	-
var. piligera + - - - 319 Leptospermum erubescens * - - - 334 Actinotus leucoephalus + + - - - 405 Podolepis lessonii * - - - - - 414 Neurachne alopecuroidea + + * * - - - 6 Eucalyptus rudis - + + - - - + 7 Acacia saligna - * + - - - + 7 Acacia dentifera - * - - + + - - 7 Eucalyptus wandoo - - * + - - - + + - - - + + - - - + + - - - + + - - - + + - - - - + + -<			-	+	-	-	-		-	-	-	-
319 Leptospermum erubescens * -<		-										
334 Actinotus leucocephalus + + -<	319		-		-	-	-		-	-	-	-
405 Podolepis lessonii - *	334	Actinotus leucocenhalus	-		-	-	-		-	-	-	-
414 Neurachne alopecuroidea + + * + + 6 Eucalyptus rudis - + + - - 6 Eucalyptus rudis - + - - - 7 Eucal argentea - * - - - + 7 Acacia dentifera - + - - - + 7 Eucalyptus wandoo - - * + - - 7 Eucalyptus wandoo - - * + + - - 7 Eucalyptus wandoo - - * + + - - 7 Eucalyptus wandoo - - * + + - - 7 Eucalyptus wandoo - - * * + - - 747 Gompholobium marginatum - - * + - - - - 16 Darwinia thymoides - - <td>405</td> <td>Podolepis lessonii</td> <td>-</td> <td>-</td> <td>-</td> <td>-</td> <td>-</td> <td></td> <td>-</td> <td>-</td> <td>-</td> <td>-</td>	405	Podolepis lessonii	-	-	-	-	-		-	-	-	-
6 Eucalyptus rudis - + -	414		-		-	-	-		-	-	-	-
22 Acacia saligna - + - - + 304 Pimelea argentea - * - - + - - * 304 Pimelea argentea - * - - * - - * 217 Acacia dentifera - + - - + + - - + + + - - + + + - - + + + - - + + + - - + + + - - + + + - - + + + - - - + + + - - - + + - - - + + - - - + + - - - + + - - - - + - - - + - - - - - - -					т		Ŷ		-	+	-	+
22 Acacia saligna - * + - * 304 Pimelea argentea - * - - * 217 Acacia dentifera - + - - - + 217 Acacia dentifera - + - - - + 217 Acacia dentifera - + + - - + 217 Acacia dentifera - + + - - + 452 Parmelia spodochroa - + + + - - 7 Eucalyptus wandoo - - * + + - - 7 Eucalyptus wandoo - - * + + - - 155 Haemodorum laxum - - * + -	6	Eucalyptus rudis	-	-	+							
304 Pimelea argentea - * - - + 217 Acacia dentifera - + - - + 452 Parmelia spodochroa - + + + - - 7 Eucalyptus wandoo - - * * + + - 7 Eucalyptus wandoo - - * * + + - 7 Eucalyptus wandoo - - * * + + - 155 Haemodorum laxum - - * * + - - 247 Gompholobium marginatum - - * + - - - 316 Darwinia thymoides - - * + -	22		-	-		+	_		_	-	-	-
452 Parmelia spodochroa - + + - - + 7 Eucalyptus wandoo - - * * + + - 7 Eucalyptus wandoo - - * * + + + 155 Haemodorum laxum - - * * + - - 247 Gompholobium marginatum - - * * + - - 316 Darwinia thymoides - - * * + - - 87 Synaphea petiolaris - - + + -<		Pimelea argentea		-	*	_	-		-	_	-	
7 Eucalyptus wandoo - - + + + + - 155 Haemodorum laxum - - * + - - 247 Gompholobium marginatum - - * + - - 316 Darwinia thymoides - - * + - - 316 Darwinia thymoides - - * + - - - 316 Darwinia thymoides - - * + - <td></td> <td>Acacia dentifera</td> <td>-</td> <td>_</td> <td>+</td> <td>-</td> <td>-</td> <td>_</td> <td></td> <td>_</td> <td>-</td> <td>-</td>		Acacia dentifera	-	_	+	-	-	_		_	-	-
InterpresentInterpresentInterpresentInterpresentInterpresent155Haemodorum laxum $ +$ $+$ $-$ 247Gompholobium marginatum $ +$ $+$ $-$ 316Darwinia thymoides $ +$ $+$ $-$ 317Darwinia thymoides $ +$ $ -$ 127Loxocarya ?flexuosa $ +$ $+$ $-$ 127Loxocarya ?flexuosa $ +$ $+$ $-$ 305Pimelea ciliata $ +$ $+$ $-$ 305Pimelea ciliata $ +$ $ -$ 305Pimelea ciliata $ +$ $ -$ 306Dampiera alata $ +$ $ -$ 317Gastolobium calycinum $ +$ $ -$ 318Danthoria setacea $ +$ $ -$ 320Xanthorrhoea gracilis $ +$ $ -$ 321Hibbertia acerosa $ +$ $ -$	452	Parmelia spodochroa	-	-	+	+	+	-		_ ,	_	-
InterpresentInterpresentInterpresentInterpresentInterpresent155Haemodorum laxum $ +$ $+$ $-$ 247Gompholobium marginatum $ +$ $+$ $-$ 316Darwinia thymoides $ +$ $+$ $-$ 317Darwinia thymoides $ +$ $ -$ 127Loxocarya ?flexuosa $ +$ $+$ $-$ 127Loxocarya ?flexuosa $ +$ $+$ $-$ 305Pimelea ciliata $ +$ $+$ $-$ 305Pimelea ciliata $ +$ $ -$ 305Pimelea ciliata $ +$ $ -$ 306Dampiera alata $ +$ $ -$ 317Gastolobium calycinum $ +$ $ -$ 318Danthoria setacea $ +$ $ -$ 320Xanthorrhoea gracilis $ +$ $ -$ 321Hibbertia acerosa $ +$ $ -$		Fuestivature and to a										
247 Gompholobium marginatum - - * + - - 316 Darwinia thymoides - - * - + - - 87 Synaphea petiolaris - - + -					8	*	*	+	- :	* .	÷ ·	-
316Darwinia thymoides $ +$ $ -$ 87Synaphea petiolaris $ +$ $ -$ 127Loxocarya ?flexuosa $ +$ $ -$ 127Loxocarya ?flexuosa $ +$ $+$ $-$ 127Grevillea pilulifera $ +$ $+$ $ -$ 305Pimelea ciliata $ +$ $+$ $-$ 305Pimelea ciliata $ +$ $ -$ 444Pilotus manglesii $ +$ $ -$ 19Acacia alata $ +$ $ -$ 36Dampiera alata $ +$ $ -$ 41Gastolobium calycinum $ +$ $ +$ 71Leucopogon nutans $ +$ $+$ $-$ 90Xanthorrhoea gracilis $ +$ $+$ $-$ 98Danthonia setacea $ +$ $ +$ $-$ 167Thelymitra crinita $ +$ $ -$ 291Hibbertia acerosa $ +$ $ -$			-	**	-		-	-	•			-
87 Synaphea petiolaris - + -			-	-	-		*	-	-	+ .		-
127Loxocarya ?flexuosa+177Grevillea pilulifera++305Pimelea ciliata++444Pilotus manglesii++19Acacia alata++36Dampiera alata+-+-41Gastolobium calycinum+-+-71Leucopogon nutans++-+90Xanthorrhoea gracilis+++98Danthonia setacea+++100Stipa campylachne+167Thelymitra crinita+291Hibbertia acerosa+			-	-	-		-	-	-			-
177Grevillea pilulifera+*+305Pimelea ciliata++444Pilotus manglesii+19Acacia alata+-++36Dampiera alata+++-41Gastolobium calycinum++++71Leucopogon nutans++++90Xanthorrhoea gracilis++++98Danthonia setacea++++100Stipa campylachne+167Thelymitra crinita+291Hibbertia acerosa+				-	-		-	-	-	• •	• •	•
305Pimelea ciliata+444Pilotus manglesii+19Acacia alata++36Dampiera alata+++36Dampiera alata+++++41Gastolobium calycinum+++++71Leucopogon nutans++-++++90Xanthorrhoea gracilis+++-++98Danthonia setacea+++-++100Stipa campylachne++++++++++167Thelymitra crinita+++-+++++++291Hibbertia acerosa+++++++++++++++++++++++++++++++++	177		-	-	-		-		-		• •	•
444Pilotus manglesii-+19Acacia alata+-+36Dampiera alata+41Gastolobium calycinum+71Leucopogon nutans+-+90Xanthorrhoea gracilis++-98Danthonia setacea++-100Stipa campylachne+-+167Thelymitra crinita+291Hibbertia acerosa+	305		-	_	-		*	+	-	• -	• •	
19Acacia alata+-+-36Dampiera alata+41Gastolobium calycinum++71Leucopogon nutans++90Xanthorrhoea gracilis++98Danthonia setacea++-+-100Stipa campylachne++++167Thelymitra crinita+291Hibbertia acerosa+	444		_	_			-	-	- -	· ~	-	•
36Dampiera alata+41Gastolobium calycinum+-++71Leucopogon nutans++-+90Xanthorrhoea gracilis++-98Danthonia setacea++-100Stipa campylachne+++167Thelymitra crinita+291Hibbertia acerosa+	19		_	_	_	_		-	Ŷ	4	-	
41Gastolobium calycinum+-+71Leucopogon nutans++-90Xanthorrhoea gracilis++-98Danthonia setacea++-100Stipa campylachne+++167Thelymitra crinita+291Hibbertia acerosa+	36	Dampiera alata	_	_	_	-		-		+	-	
71Leucopogon nutans++-90Xanthorrhoea gracilis+++98Danthonia setacea+++100Stipa campylachne+++167Thelymitra crinita+291Hibbertia acerosa+	41		-	-	_			-	-	-	-	
90Xanthorrhoea gracilis++98Danthonia setacea++100Stipa campylachne++167Thelymitra crinita+-291Hibbertia acerosa+-	71			_	-	_	-	_	-	-	Ŧ	
98 Danthonia setacea - - + - 100 Stipa campylachne - - + + 167 Thelymitra crinita - - + - 291 Hibbertia acerosa - - + -	90	Xanthorrhoea gracilis	-	-	-	_		+	т _	*	-	
100Stipa campylachne++167Thelymitra crinita+-291Hibbertia acerosa+-	98	Danthonia setacea	-		_	-		_	*		Ŧ	
291 Hibbertia acerosa +	100	Stipa campylachne	-		-	-	+	-	*	_	-+	
291 Hibbertia acerosa +												-
		Hibbontia accura	-		-		+	-	-	-	-	
			-		-	-	+	-	-	-	-	
					•	-	+	-	-	-	-	

D2.

APPENDIX D1: SUMMARY OF INDICATOR SPECIES AND ASSOCIATED SPECIES IN R & G TYPES AND THEIR DERIVATIVES AT MUNDARING

Species Code	Species	G1	GW WG	G2 UG	GL	GM	MG	LR	MR	WR DR
 381	Stylidium calcaratum									
	var. calcaratum	-	-	-	-	+	-	-	-	-
400	Helipterum cotula	-	-	-	-	+	-	-	-	-
403	Podolepis lessonii	-	-	-	-	+	-	-	-	-
415	Lechenaultia biloba	-	-	-	-	+	-	-	-	-
238	Daviesia horrida	-	-	-	-	-	*	-	-	-
325	Melaleuca aff. scabra		-	-	-	-	*	-	-	
69	Leucopogon capitellatus	-	-	_	_	_	-	+	*	-
192	Stirlingia simplex	-	-	-	-	-	-	+	-	-
360	Isotoma hypocrateriformis		-	-	-	-	-	+	+	*
372	Scaevola striata	-	-	-	-	-	-	-	*	-
443	Opercularia hispidula	-	-	-	-	-	-	-	*	-
333	Gonocarpus cordiger	-	-	-	-	-	-	-	-	+
379	Stylidium brunonianum	-	-	-	-	-	-	-	-	+
437	Hakea prostrata	_	_	-	-	-	-	-	-	+

D4.

APPENDIX D2: SUMMARY OF INDICATOR SPECIES AND ASSOCIATED SPECIES IN R & G TYPES AND THEIR DERIVATIVES AT CANNING

Code	Species		IR		_			GR		
		A	X	WG	CR	G1	SR	GM	DR	R
6	Eucalyptus rudis		· *							
50	Hakea petiolaris		*	-	-	-	-	-	-	-
57	Hypocalymma angustifolium		*	-	-	*	-	-	-	-
80	Phyllanthus calycinus		*	*	-	*	-	*	*	-
88	Trymalium ledifolium		*	-	-	+	*	*	+	-
138	Stypandra glauca		e.	-	+	*)	*	*	+	-
204	Drosera gigantea		ł	-	-	+	~		-	~
280	Tripterococcus brunonis	k		-	-	+	-	-	-	+
413	Mirbelia dilatata			-	-	+	-	-	-	-
227	Acacia pulchella	*		-	-	-		-	~	-
		+	. :	*	-	+	*	*	*	+
5	Eucalyptus patens									-
68	Pericalymma ellipticum	-			+ .	-	-	-	+	-
143	Laxmannia squarrosa	-	4			-	-	-	-	-
148	Tricoryne elatior	-	k			-	-	+		-
179	Grevillea quercifolia	-	*		• •	-	-	-		
220	Acacia ephedroides	-	*	-	-		-	-		
255	Mirbelia spinosa	-	*	· +	• *		-	-		
264	Boronia defoliata	-	*	~	-		-	-		
373	Velleia trinervis	-	*	a	-		-	-		
19	Acacia alata	-	*	+	+		+ .		+ ~	
20	Acacia extensa	-	÷	-	-			_ .	÷ _	
26		-	+	-	~					
29	Agonis linearifolia Baocker	-	+	+	-	-				
33	Baeckea camphorosmae	-	+	+	+					
43	Chorizema ilicifolium	-	+	-	~	_	_			
53	Grevillea diversifolia	-	+	N (2)	-	-				
64	Hibbertia rhadinopoda	-	+	-	~	_	+		-	
66	Lepidosperma tenue	•	+	-	+	*	' +	*	-	
00	Leptocarpus coangustatus/								-	
75	scariosus	-	+	-	-	~	-			
79	Macrozamia riedlei Patovocni	~	+	+	+	*	*	*	-	
89	Patersonia rudis		+	-		_	_		-	
91	Trymalium floribundum		+	-	-	+	_	-	-	
92	Xanthorrhoea preissii	~ -	ł	+	+	*	- *	-	~	
92 01	Cheilanthes austrotenuifolia		ŀ	~	*	_	4	^		
22	Tetrarrhena laevis		F	_	_	-	-	-	~	
	Lepidobolus preissianus	- +	_	~	-	-	Ť	-	-	
10	Borya sphaerocephala	- +		+	*	~	-	-	-	
9	Burchardia umbellata	- +		-	-	-	~	~	+ 	
3	Conostylis setigera				+	+	-	~	~	

Species		AR					GR		
Code	Species	AX	WG	CR	G1	SR	GM	DR	F
172	Dryandra nivea	-	+	+	+	*	+	*	-
185	Hakea undulata	-	+	+	*	*	*	+	4
247	Gompholobium marginatum	-	+	+	+	*	*	-	+
278	Stackhousia huegelii	-	+	-	*	-	-	-	-
284	Cryptandra arbutiflora	-	+	-	-	-	-	-	
313	Calytrix depressa	-	+	*	*	-	-	-	-
814	Darwinia citriodora	-	+	-	*	-	-	-	-
818	Kunzea recurva	-	+	-	-	-	-	-	-
864	Dampiera lavandulacea	-	+	-	-	-	-	-	-
370	Goodenia aff. helmsii	-	+	-	*	-		-	-
95	Brachycome iberidifolia	-	+	-	*	-	-	-	-
14	Neurachne alopecuroidea	-	+	-	+	-	~	-	-
51	Campylopus sp.	-	+	*	*	-	+	-	-
55	Siphula coriacea	-	+	+	*	-	-	-	-
1	Eucalyptus calophylla			*	+	*	*	**	
4	Eucalyptus marginata	_	_	*		*		*	- -
12	Calothamnus rupestris	_	_	*	*		-		т
19	Leptospermum erubescens	_	_	*		-	-	~	
.00	Helipterum cotula	_	_	*	*	+	+	-	-
11	Waitzia paniculata	_	_	+		Т	т	-	
12	Pentapeltis peltigera	_	_	+	_	-	-	-	
25	Hakea trifurcata	_	_	*	_	-	-	-	
39	Allocasuarina humilis	_	_	*	+	-	- +	Ŧ	
12	Nuytsia floribunda	_	_	+	т	-	т	-	*
15	Allocasuarina fraseriana	-	-	т ⊥	-	-	-	-	-
62	Lasiopetalum floribundum	_	-	+	-	-	-	-	
88	Trymalium ledifolium	_	-	+	-	-	-	-	т
90	Xanthorrhoea gracilis		_	- +	_	= بد	-	-	-
24	Lepyrodia sp. (A)	-	_	+	-	+	-	-	-
26	Loxocarya fasciculata	-	-	+	-	-	-	-	-
41	Caesia parviflora	-	-	т +	- +	-	-	-	- *
44	Thysanotus dichotomous	-	~	+		-	-	-	~
08	Drosera platystigma	-	-		+	-	-	-	-
81		-	-	+	-	-	-	-	-
52	Dodonaea ceratocarpa Parmolia spedechnes	-	~	+	- *	-	+	-	-
52 28	Parmelia spodochroa Verticendia buegolii	-	-	+		-	-	-	-
28 29	Verticordia huegelii Venticordia nlumosa	-	-	+	*	-	-	-	-
29 40	Verticordia plumosa	-	-	+	*	-	-	-	-
	Andersonia lehmanniana Nomiandra puncens	-	-	+	+	-	-	-	-
47 70	Hemiandra pungens Gastrolobium spinosum	-	-	+	-	-	-	-	-

D5.

1

Specie	S	AR					GR		
Code	Species	AX	WG	CR	G1	SR	GM	DR	R
476	Parmelia verrucella			 +					
42	Grevillea binpinnatifida	-	-	-	*	-	*	-	_
52	Hibbertia hypericoides	-	-	-	*	*	_	*	_
325	Melaleuca aff. scabra	-	-	-	*	_	*	-	_
330	Glischrocaryon aureum var. angustifolium				*				_
360	Isotoma hypocrateriformis	-	-	-		-	-	-	-
453	Cladia ferdinandii	-	-	-	*	+	+	+	-
48	Hakea lissocarpha	-	-	-	*	-	-	-	-
54	Hibbertia commutata	-	-	-	+	*	*	*	-
171	Dryandra armata	-	-	-	+	-	+	+	-
175	Grevillea endlicheriana	-	-	-	+	-	-	-	-
203	Cassytha racemosa	-	-	-	+	-	-	-	-
244	Gastrolobium villosum	-	-	-	+	*	*	+	-
305	Pimelea ciliata	-	-	-	+	+	-	-	-
306	Pimelea imbricata var. piligera	-	-	-	+	*	*	*	-
344	Leucopogon strictus	-	-	-	+	-	*	+	
348	Hemigenia incana	-	-	~	+	-	-	-	iin
858	Opercularia vaginata	-	-	. T	+	+	*	-	-
874	Levenhookia pusilla	-	-	-	+		-	+	-
880	Stylidium bulbiferum	-	-	-	+	-	-	-	-
92	Stylidium repens	-	-	-	+ +	-	+ -	-	•
7	Eucalyptus wandoo								
31	Bossiaea ornata	-	-	-	-	+ *	*	-	-
69	Leucopogon capitellatus	_	-	-		*	-	-	-
43	Opercularia hispidula				-	*	-	*	-
77	Stylidium amoenum	_	-		-		-	+	-
41	Astroloma pallidum	_	_	_	-	+ +	+	-	-
73	Leucopogon verticillatus	_	_	_	-	-	+		-
87	Synaphea petiolaris	_	_	-	-	+ +	-	-	-
73	Dryandra praemorsa	_	_	_	-	+	-	~	-
70	Tetratheca hirsuta	_	_	_	-	т ,	~ *		-
2	Eucaluyptus laeliae	-	-	_	_	T		-	-
69	Scaevola glandulifera	_	_	_	_	-	+ *		-
39	Agrostocrinum scabrum	-	_	_	-	-			-
55	Haemodorum laxum	-	_	-	-	-	+		-
38	Daviesia horrida	_	-	-	-	-	+		-
52	Hovea trisperma	-	-	-	-	~	+		-

Species Species Code Persoonia longifolia 17 Acacia urophylla 23 60 Kennedia coccinea Kingia australis 61 Gompholobium polymorphum 248 Comesperma ciliatum 293 Hibbertia amplexicaulis 292 Pimelea spectabilis 308 Xanthosia candida 339

APPENDIX	X D2: SUMMARY OF INDICATOR SPECIES AND ASS & G TYPES AND THEIR DERIVATIVES AT C			PECI	ES I	NR
Species	AR			GR		
Code	Species AX WG CR	G1	SR	GM	DR	R
17	Persoonia longifolia	-	-	-	+	-
23	Acacia urophylla	-	-	-	*	-
60	Kennedia coccinea	-	-	-	*	-
61	Kingia australis	-	-	-	+	-
248	Gompholobium polymorphum	-	-	-	+	-
293	Comesperma ciliatum	-	-	-	+	-
292	Hibbertia amplexicaulis	-	-	-	*	-
308	Pimelea spectabilis	-	-	-	*	-
339	Xanthosia candida	-	-	-	+	-

D7.

D8.

APPENDIX D3: SUMMARY OF INDICATOR SPECIES AND ASSOCIATED SPECIES IN R

& G TYPES AND THEIR DERIVATIVES AT SOUTH CANNING

Specie	S	ATIVES		SOUTH	CANNI	ING	
Code	Species	G3	G4 CR	C D	110		
			UK	CR	WR	RT	RS
204	Drosera gigantea	*					
313	Calytrix depressa	*	-	_	_	-+	+
318	Kunzea recurva	*	*	_	*	+	*
329	Verticordia plumosa	*	-	_	_	т	~
344	Leucopogon strictus	*	-	_	_	-	-
381	Stylidium calcaratum var.				-	-	+
	calcaratum	*	-	+	+	*	
400	Helipterum cotula	*	+		+	+	+ *
419	Tetraria octandra	*	-	_	+	-	_
20	Annois						
20 53	Acacia extensa	+	+	+	-	-	-
122	Hibbertia rhadinopoda	+	-	-	-	-	-
140	Lepidobolus preissianus	+	-	-	-	-	-
140	Borya sphaerocephala	+	-	-	-	+	*
178	Grevillea glabrata	+	-	-	-	-	
178	Grevillea pulchella	+	-	-	-	+	+
255	Hakea undulata	+	+	+	-	-	
255	Mirbelia spinosa	+	-	-	-	-	-
350	Comesperma ciliatum	+	-	-	-	-	-
380	Hemigenia sericea var. parviflora	+	-	-	+	-	-
395	Stylidium bulbiferum	+	*	-	+	+	*
413	Brachycome iberidifolia	+	+	*	+	-	-
413 451	Mirbelia dilatata	+	+	-	+		-
	Campylopus sp.	+	-	-	-	*	+
470	Gastrolobium spinosum	+	-	-	+	+	+
305	Pimelea ciliata						
5	Eucalyptus patens	-	*	-	*	-	+
6	Eucalyptus rudis		+	*	*	Bio.	-
14	Melaleuca rhaphiophylla	-	+	-	-	6 3	-
28	Astartea fascicularis	~	+	-	-	-	-
43	Grevillea diversifolia	-	+	-	-	-	-
48	Hakea lissocarpha	-	+	- *	-	-	-
54	Hibbertia commutata	_	+	~	*	*	+
66	Leptocarpus coangustatus/	-	+	-	-	-	+
	scariosus						
75	Macrozamia riedlei	-	+	- -	~	-	-
76	Melaleuca viminea	-	+	*	*	*	+
	Phyllanthus calycinus	-	+	-	-	-	-
88	Trymalium ledifolium	-	+	-	-	+	+
	Trymalium floribundum	-	+	-	*	-	-
		-	+	+	-	-	+

pecies			G4	~~	110	D7	-
ode	Species	G3	CR	CR	WR	RT	RS
91	Xanthorrhoea preissii	-	+	*	*	*	ł
92	Cheilanthes austrotenuifolia	-	+	-	-	-	
12	Lepidosperma longitudinale	-	+	-	-	-	
.41	Caesia parviflora	-	+	*	+	-	
27	Acacia pulchella	-	+	*	*	-	
247	Gompholobium marginatum	-	+	-	-	-	
257	Oxylobium linarifolium	-	+	-	-	-	
270	Tetratheca hirsuta	-	+	*	+	*	
280	Tripterococcus brunonis	-	+	-	-	-	1
295	Hibbertia nymphaea	-	+	~	-	-	
330	Glischrocaryon aureum var.						
	angustifolium	-	+	-	-	-	
124	Kennedia prostrata	-	+	-	-	-	
25	Hakea trifurcata	-	+	-	-	-	
138	Baumea ?vaginalis	-	+	-	-	-	
154	Cladia aggregata	-	+	-	-	-	
473	Astroloma glaucescens	-	+	-	-	+	
				 *	*	 *	
64	Lepidosperma tenue	-	-	*	^	+	
292	Hibbertia amplexicaulis	-	-	*	- *	Ŧ	
298	Hibbertia pilosa	-	-	*	+	-	
339	Xanthosia candida	-	-	*	+	-	
447	Caladenia flava						
10	Banksia littoralis	-	-	+	-	-	
17	Persoonia longifolia	-	-	+	-	+	
69	Leucopogon capitellatus	-	-	+	-	*	
202	Ranunculus colonorum	-	-	+	-	-	
345	Logania serpyllifolia	-	-	+	-	+	
365	Dampiera linearis	-	-	+	-	-	
417	Cyathochaeta avenacea			+	+		
1	Eucalyptus calophylla		_	_	*	*	
4	Eucalyptus marginata	-	-	÷ -	*	*	
29	Baeckea camphorosmae	-	_	-	*	-	
31	Bossiaea ornata	-	-	_	*	*	
42	Grevillea bipinnatifida	_	-	-	*	-	
42 68	Pericalymma ellipticum	-	_	_	*	-	
78	Patersonia occidentalis	-	-	-	*	-	
126	Loxocarya fasciculata	-	-	_	*	_	
170	LUXUCATYA TASCICUTALA	-	_				

APPENDIX D3: SUMMARY OF INDICATOR SPECIES AND ASSOCIATED SPECIES IN R

D9.

Specie	DIX D3: SUMMARY OF INDICATOR SI & G TYPES AND THEIR DE	KIVAIIVE	23 AI	SOUTH	CANN	ING	
Code	Species	G3	G4 CR		WR	RT	R
373	Velleia trinervis	-			*		
167	Thelymitra crinita						
284	Cryptandra arbutiflora	-	-	-	+	+	
388	Stylidium piliferum	-	-	-	+	-	
439	Allocasuarina humilis	-	-	-	+ +	-	
19	Acacia alata						
23	Acacia urophylla	-	-	-	-	*	4
73	Leucopogon verticillatus	-	-	-	-	*	-
		-	-	-	-	ŧ	-
63	Lepidosperma angustatum	_					
67	Leptomeria cunninghamij	_	-	-	-	+	+
90	Xanthorrhoea gracilis	_	-	-	-	+	~
147	Thysanotus thyrsoideus	_	-	-	-	+	+
238	Daviesia horrida	-	-	-	-	÷	-
265	Boronia fastigiata	_	-	-	-	÷	+
328	Verticordia huegelii	-	-	-	-	+	+
330	Glischrocaryon aureum var.	-	-	-	-	+	+
	angustifolium	_					
36	Platysace compressa	-		-		+	-
72	Scaevola striata	-	-	-	-	+	-
12	Pentapeltis peltigera	_	-	-	-	+	-
28	Daviesia cordata	_	~	-	-	+	+
43	Opercularia hispidula	-	•	-	-	+	-
34	Clematis pubescens					, 	
56	Hovea chorizemifolia	-	-		4 5	+	_
'1	Leucopogon nutans	-	~	-	-	+	_
4	Lyginia barbata	0.0	÷	-	-	+ .	~
8	Stackhousia huegelii	-	-	-	- 1	+ .	-
6	Pimelea imbricata var. piligera	-	-	-		+ .	
8	Hemigenia incana	-	-	-		+ .	
8 (Opercularia vaginata	-	-	-		+ .	
5	Lechenaultia biloba	-	-	-		+ _	
2 1	Parmelia spodochroa	-	~	-		+ _	
5 5	Siphula coriacea	-	-		- +		
		-	-	-			

APPENDIX D4: SUMMARY OF INDICATOR SPECIES AND ASSOCIATED SPECIES IN R & G TYPES AND THEIR DERIVATIVES AT NORTH DANDALHP

Species Code	Species	G5	G6 WG	G7 RG		CR	TR	6T	RT	1
92	Cheilanthes austrotenuifolia	*								
140	Borya sphaerocephala	*		-	-	-	-		-	
146	Thysanotus patersonii	*	+	- *	-	-	-	-	-	
185	Hakea undulata	*	+		-	-	-	Ť	-	
278	Stackhousia huegelii	*	+	_	_	-	-	-	-	
281	Dodonaea ceratocarpa	*	*	_	_	_	-	я _	_	
314	Darwinia citriodora	*	*	_	*	*	-	-	-	
380	Stylidium bulbiferum	*	+	+	-	-	-	*	-	
29	Baeckea camphorosmae	 +	+	+						
42	Grevillea bipinnatifida	+	+	+	_	_	_	-	_	
64	Lepidosperma tenue	+	+	*	_	_	-	÷	+	
110	Lepidosperma gracile	+	+	_	-	_	_	_	-	
167	Thelymitra crinita	+	+	_	-	_	_	+	+	
227	Acacia pulchella	+	*	*	+	-	_	*	_	2
255	Mirbelia spinosa	+	+	_	-	_	_	_	_	
307	Pimelea preissii	+		+	_	_	_	_	_	
311	Calothamnus quadrifidus	+	+	_	_	-	_	_	_	
348	Hemigenia incana	+	+	_	_	_	_	+	_	
381	Stylidium calcaratum							•	-	
	var. calcaratum	+	+ -	-	_	_	_	_	_	_
100	Helipterum cotula	+	-		_	_	_	_	_	
14	Neurachne alopecuroidea	+		-	_	+		_	_	
51	Campylopus sp.	+	+ -	-	_	_		*	_	
52	Parmelia spodochroa	+			-	-		+	-	-
1	Eucalyptus calophylla	_	* :	* .	+	*	* :	*	*	*
2	Eucalyptus laeliae	-	* :	* :	ŧ.	-		_	-	_
31	Bossiaea ornata	- 1	* :	÷.	-	-		-	+	_
36	Dampiera alata	- 1	* ;	÷.	-	-		+	-	_
52	Hibbertia hypericoides	- :	* -	ŀ.	ŀ	-	* -	F	*	*
57	Hypocalymma angustifolium	- 3	k 3	۴.	ŀ	-	+ -	-	-	_
80	Phyllanthus calycinus	- 3	* -	۰ ۱	- 0	-	* 1	ł	+	*
87	Synaphea petiolaris	- '	k 3	ŀ.	•	-		-	-	+
72	Dryandra nivea	_ '	k 1	۰.	-	-		-	-	+
05	Pimelea ciliata	- 1	4 7			+		F	-	+
15	Darwinia aff. citriodora	_ 7	k 7	+ ۲		-	- 1	r	-	+
72	Scaevola striata	_ *	н н			-			+	-
25	Hakea trifurcata	_ *	н н			_			_	_

D11.


Species Code	Species	I	G5	G6 WG	G7 RG		CR	TR	GT	RT	RS
48	Hakea lissocarpha			+	+			 *	 +	· +	 +
77	Mesomelaena tetragona	-	-	+	-	-	-	-	_	_	
91	Xanthorrhoea preissii	-		+	*	-	-	*	*	*	*
186	Isopogon asper	-	•	+	*	-	-	-	-	_	-
235	Chorizema dicksonii	-		+	+	-	-	-	_	_	_
247	Gompholobium marginatum	-		+	-	-	-	-	+	-	+
292	Hibbertia amplexicaulis	-		+	*	_	_	*	_	+	_
365 	Dampiera linearis	-		+	+	-	-	-	-	+	+
4	Eucalyptus marginata			;	 *		 +	·		 *	
54	Hibbertia commutata	_		_ ,	*	_	T		+	î	*
69	Leucopogon capitellatus	_		_ ,	۲	_	~	т *	~ *	-	-
75	Macrozamia riedlei	-			•	_	- -	*	Ĵ	т х	+
139	Agrostocrinum scabrum	_		. ,	•	_	T		^	^	×
183	Hakea stenocarpa			. ,	-	-	-		-	C10	-
188	Isopogon sphaerocephalus	-		, н			-		-	-	
224	Acacia nervosa	_	_				-		-	-	•
377	Stylidium amoenum	_		*			-		-	-	-
85	Stylidium hispidum	_		*			-		•	+	
19	Tetraria octandra	_	_	*	_		-		•	C 2	-
33	Haemodorum paniculatum	-	-	*	_					-	*
01	Tetrarrhena laevis										
21	Acacia lateriticola	-	-	+	-	-	• •			-	-
09	Pimelea suaveolens	-	-	+	-	+	. 1	- *		*	80
16	Astroloma ciliatum	~	-	+	-	-	-			-	-
32	Dryandra bipinnatifida	-	-	+	-	-	-	· -		-	-
20	Acacia extensa	-	-	+	-	-	-	-	•	-	-
26	Agonis linearifolia	-	-	-	*	-	+	. *	2	ł .	÷
28	Astartea fascicularis	-	-	-	*	*	-	+	•		-
13	Grevillea diversifolia	-	-	-	*	*	-	+	-		-
56	Lepidosperma coangustatus/	-	-	-	*	*	-	+	-		-
-	scariosus										
88	Baumea ? vaginalis	-	-	-	*	*	-	+	-		
-	admica : vayinalis	-	-	-	*	-	-	+	1		

APPENDIX D4: SUMMARY OF INDICATOR SPECIES AND ASSOCIATED SPECIES IN R & G TYPES AND THEIR DERIVATIVES AT NORTH DANDALUP

Species Code	Species	G5	G6 WG	G7 RG		CR	TR	6T	RT	R
7	Eucalyptus wandoo									
65	Lepidosperma tetraquetrum	-	-	_	+	*	_	+	-	_
203	Cassytha racemosa	_	_	*	+	_	_	_	*	_
217	Acacia dentifera	_	_	-	+	_	_	+	-	_
413	Mirbelia dilatata	-	-	-	+	+	-	-	-	-
5	Eucalyptus patens		_	_	_	*	*	+		
81	Pteridium esculentum	-	-	-	-	*	+	-	-	-
56	Hovea chorizemifolia	-	-	-	-	+		-	-	-
2 9 8	Hibbertia pilosa	-	-	-	-	+	-	*	+	-
17	Persoonia longifolia	-	-	_	-	-	*	-		
23	Acacia urophylla	-	-	-	-	-	*	*	*	*
270	Tetratheca hirsuta	-	-	-	-	-	*	-	+	-
33	Chorizema ilicifolium		-	_	_	-	+	+		
34	Clematis pubescens	-	-	-	-	-	+	*	*	-
62	Lasiopetalum floribundum	-	-	-	-	-	+	-	-	-
67	Leptomeria cunninghamii	-	-	-	-	-	+	-	*	1
72	Leucopogon propinquus	-	- 1	-	-	-	+	-	-	٦
73	Leucopogon verticillatus	-	-	-	-	-	+	+	*	-
90	Xanthorrhoea gracilis	-	-	-	-	-	+	-	+	Н
180	Hakea amplexicaulis	-	-	-	-	-	+	-	-	-
236	Chorizema rhombeum	-	- 8	-	-	-	+	-	*	-
301	Hybanthus debilissimus	-	- i	-	-	-	+	-	-	-
127	Loxocarya ? flexuosa	-	_	-	-	-	-	+	-	-
177	Grevillea pilulifera	-	-	-	-	-	-	*	-	Н
238	Daviesia horrida	-	-	-	-	-	-	*	-	-
306	Pimelea imbricata var. piligera	_		_	_	_	_	Ŧ	_	
339	Xanthosia candida	_	_	_	_	_	_	+	_	
857	Opercularia echinocephala	_	_	-	-	_	_	+	_	
395	Brachycome iberidifolia	-	-	- 1	_	_	_	+	_	_
128	Daviesia cordata	-	-	-	-	-	-	+	-	-
60	Kennedia coccinea		_	_					 +	
63	Lepidosperma angustatum	-	_	_	_	-		_	+	
265	Boronia fastigiata	-	-	-	_	_	_	_	*	-
310	Pimelea sylvestris	-	_	_	_	_	-	-	*	_
153	Conostylis setigera	_	_	_		_		_		4

D12.

D13.



APPENDIX E1: SUMMARY OF IMPACTS AT THE LEVEL OF SITE-VEGETATION TYPES - MUNDARING

Level of Inundation	Types on Valley Floor, Depressions and Lower Slopes	Types on Intermediate Positions	Upper Slopes
Raising to SR	AQ-3	QZ-1	LG-1
C C	CQ-1	WG-2	M-2
	CY-2	WR-1	MG-1
	QC-1	ZQ-4	RG-1
	W-1		UG-2
	WQ-1		
	Y-1		
	YM-1		
	YQ-2		
To LO Level	W-1	LQ-1	L-1
	WQ-1	QM-1	LG-1
	WY-1	WG-1	M-2
	YC-1	WM-1	MG-1
	YQ-1	WR-1	RG-1
		YM-1	Z-1
To UO Level	AQ-2	CR-1	L-1
	Q-1	MQ-1	LG-1
	W-1	QR-1	LM-1
	WQ-1	0Z-1	M-5
	Y-1	WP-1	R-2
		WZ-1	RL-1
			Z-1
To ML Level	W-2	MY-2	MG-2
	WQ-1	PQ-1	RM-1
	Y-1	UQ-1	RZ-1
		WG-1	UG-1
		WM-1	Z-2
		WR-2	
		WZ-1	
		YM-1	

APPENDIX E1: SUMMARY OF IMPACTS AT THE LEVEL OF SITE-VEGETATION TYPES - MUNDARING

Level of Inundation	Types on Valley Floor, Depressions and Lower Slopes	Types on Intermediate Positions	Types on Steeper Mid and Upper Slopes
Above ML Level (AM)	WQ-1	QR-1 WG-2 WZ-1	G-6 GM-1 LG-1 MG-2 R-2 RG-3 UG-1 Z-2

APPENDIX E2: SUMMARY OF IMPACTS AT THE LEVEL OF SITE-VEGETATION TYPES - CANNING

Level of Inundation	Types on Valley Floor, Depressions and Lower Slopes	Intermediate Positions	Upper Slopes
Raising to SR	C-5	CR-3	 R-2
	CQ-1	DR-1	RG-2
	Q-3	RC-1	ST-1
		RQ-1	T-2
		WR-2	
To LO Level	C-1	CR-1	R-2
	Q-1	SW-1	RG-1
	W-1	WR-1	RS-1
			ST-1
			T-1
To ML Level	C-1	QS-1	R-2
	W-2	WP-1	RG-1
			SR-1
			ST-1
			T-1
Above ML Level		DR-1	R-3
(AM)		QS-1	RG-5
		WR-1	S-1
		WS-2	SP-1
			SR-5
			ST-10
			T-4

E2.

APPENDIX E3: SUMMARY OF IMPACTS AT THE LEVEL OF SITE-VEGETATION TYPES - SOUTH CANNING

. .

Level of Inundation	Types on Valley Floor, Depressions and Lower Slopes	Types on Intermediate Positions	Types on Steeper Mid and Upper Slopes
To LL Level	A-3	AS-1	
	AA-1	CR-1	R-5
	AB-1	CS-5	RT-1
	AC-3	QT-1	S-1
	AW-2	RQ-2	SP-1
	AX-6	TQ-1	ST-9
	C-2	WR-2	
	CQ-6	WS-5	
	Q-2	WT-1	
	W-7	M1-T	
	WC-2		
To LO Level	AB-2	WR-1	
	AC-1	WS-6	M-1
	AJ-1		MZ-1
	AX-2	WZ-5	0-2
	AY-1		P-1
	B-1		RS-1
	CW-2		RT-1
	CY-1		S-7
	Q-1		SP-7
	Q-1 ₩-4		ST-13
	WA-1		T-1
	WY-3		Z-2
	Y-1		ZS-4
			ZT-3
ML Level	AX-1	WS-1	H-1
	AY-1		P-1
	C-1		R-1
	CB-2		S-2
	CD-1		ST-4
	CE-1		SZ-2
	CY-1		T-1
	E-2		TZ-1
	WY-3		
	Y-2		Z-1

APPENDIX E3: SUMMARY OF IMPACTS AT THE LEVEL OF SITE-VEGETATION TYPES - SOUTH CANNING

Level of Inundation	Types on Valley Floor, Depressions and Lower Slopes	Types on Intermediate Positions	Types on Steeper Mid and Upper Slopes
Above ML Level	AY-1	EH-2	H-4
(AM)	E-1	HY-6	HG-2
. ,	WY-1	SD-1	HZ-2
	Y-4	WH-3	L-1
		WR-1	M-2
		WS-1	MG-3
			P-4
			PH-1
			R-4
			RT-2
			S-1
			SP-1
			ST-9
			SZ-2
			T-2
			TZ-2
			Z-3

E4.

E5.

APPENDIX E4: SUMMARY OF IMPACTS AT THE LEVEL OF SITE-VEGETATION TYPES - NORTH DANDALUP

Types on Valley Floor, Depressions and Lower Slopes	Types on Intermediate Positions	Types on Steeper Mid and Upper Slopes
C-1 CQ-3 D-1	CG-1 WG-4 WR-1	RS-1 ST-4 TR-1 UR-1
AC-1 CQ-3 D-3 Q-2 W-2	DS-1 QT-1 WS-3	OS-3 R-1 RT-1 S-4 SO-1 ST-5 T-1
C-1 Q-1	WD-2	0S-1 R-1 RT-1 ST-3 T-2
-	-	0-1 0S-2 RT-2 S-1 SP-3 ST-2 T-1
	Floor, Depressions and Lower Slopes C-1 CQ-3 D-1 AC-1 CQ-3 D-3 Q-2 W-2 W-2	Floor, Depressions Intermediate and Lower Slopes Positions C-1 CG-1 CQ-3 WG-4 D-1 WR-1 AC-1 DS-1 CQ-3 QT-1 D-3 WS-3 Q-2 W-2 C-1 WD-2

APPENDIX F :

EXAMPLE OF OUTPUT FROM PROGRAMME OMNIS

F1.	Cross Referencing of
	Sequence and Reverse.
F2.	Species Rate Summary Re Abundance of Species.
F3.	Species Occurrences Rep and Define their Ecolog
F4.	Species Flooding Impact of Inundation on Individ
F5.	Location Group Repo Geographical and Ecologi
F6.	Location Class Species I of Site-vegetation Types

E6.

of Survey Location to Computer

eport, Used to Establish Rarity or

eport, Used to Locate Rare Species gical Affinities.

Report, Used to Define the Impact idual Species.

ort, Used to Cross Reference gical Data.

Report, Used to Broaden Definition es.

APPENDIX F1 : EXAMPLE OF OUTPUT FROM PROGRAMME OMNIS CROSS REFERENCING OF SURVEY LOCATION TO COMPUTER SEQUENCE AND REVERSE

LOCATION TO SEQUENCE NUMBER

	LOCATION		
DAM	TRANSECT	SEGMENT	1
ND	1	A	
ND	1	A	
ND	1	A	
ND	1	B	
ND	1	В	
ND	1	В	
ND	2	A	
ND	2	A	
ND	2 2 2 2 2 2 2 3 3 3 3 3 3 3 3 3 3 3 3 3	A	
ND	2	в	
ND	2	в	
ND	3	A	
NĽ	3	A	
ND	4	Α	
ND	4	Α	
ND	4	A	
ND	4	Α	
ND	4	A	
ND	4	В	
ND	4	B	
ND	4	В	
ND	4	В	
ND	4	В	
ND	4	B	
ND	5 5 5	A	
ND	5	A	
ND		A	
ND	5	B	
ND	6	A	
ND	6	A	
ND	6	A	
ND ND	6	A	
	6	A	
ND	6	B	
ND	6	B	
ND ND	6 6	B B	
ND	6	B	
NL ²	0	D	

DISTANCE	SEQUENCE NUMBER
$\begin{array}{c} 0\\ 50\\ 100\\ 50\\ 100\\ 150\\ 0\\ 50\\ 100\\ 50\\ 100\\ 50\\ 100\\ 150\\ 200\\ 250\\ 0\\ 50\\ 100\\ 150\\ 200\\ 250\\ 300\\ 350\\ 0\\ 50\\ 100\\ 150\\ 200\\ 250\\ 0\\ 50\\ 100\\ 150\\ 200\\ 250\\ 0\\ 50\\ 100\\ 150\\ 200\\ 250\\ 300\\ 350\\ 400\\ 450\\ 500\\ 500\\ 100\\ 150\\ 200\\ 250\\ 300\\ 350\\ 400\\ 450\\ 500\\ 50\\ 100\\ 150\\ 200\\ 250\\ 300\\ 350\\ 400\\ 450\\ 500\\ 50\\ 100\\ 150\\ 200\\ 250\\ 300\\ 350\\ 400\\ 450\\ 500\\ 50\\ 100\\ 150\\ 200\\ 250\\ 300\\ 350\\ 400\\ 450\\ 500\\ 50\\ 100\\ 150\\ 200\\ 250\\ 300\\ 350\\ 400\\ 450\\ 500\\ 50\\ 100\\ 150\\ 200\\ 250\\ 300\\ 350\\ 400\\ 450\\ 500\\ 50\\ 100\\ 150\\ 200\\ 250\\ 300\\ 350\\ 400\\ 450\\ 500\\ 50\\ 100\\ 150\\ 200\\ 250\\ 300\\ 350\\ 400\\ 450\\ 500\\ 50\\ 100\\ 150\\ 200\\ 250\\ 300\\ 350\\ 400\\ 450\\ 500\\ 500\\ 200\\ 250\\ 300\\ 350\\ 400\\ 450\\ 500\\ 200\\ 250\\ 300\\ 350\\ 400\\ 450\\ 500\\ 200\\ 250\\ 300\\ 350\\ 400\\ 450\\ 500\\ 200\\ 250\\ 300\\ 350\\ 400\\ 450\\ 500\\ 200\\ 250\\ 300\\ 350\\ 400\\ 450\\ 500\\ 200\\ 250\\ 300\\ 350\\ 400\\ 450\\ 500\\ 200\\ 250\\ 300\\ 350\\ 400\\ 450\\ 500\\ 200\\ 250\\ 300\\ 350\\ 400\\ 450\\ 500\\ 200\\ 250\\ 300\\ 350\\ 400\\ 450\\ 500\\ 200\\ 250\\ 300\\ 350\\ 400\\ 450\\ 500\\ 200\\ 250\\ 300\\ 350\\ 400\\ 450\\ 500\\ 200\\ 250\\ 300\\ 350\\ 400\\ 450\\ 500\\ 500\\ 300\\ 350\\ 400\\ 450\\ 500\\ 500\\ 200\\ 250\\ 300\\ 350\\ 400\\ 450\\ 500\\ 500\\ 500\\ 500\\ 500\\ 5$	$ \begin{array}{r} 151\\ 152\\ 153\\ 154\\ 155\\ 156\\ 157\\ 158\\ 157\\ 158\\ 157\\ 158\\ 157\\ 158\\ 157\\ 160\\ 161\\ 162\\ 163\\ 164\\ 165\\ 166\\ 167\\ 168\\ 167\\ 168\\ 167\\ 168\\ 167\\ 170\\ 171\\ 172\\ 173\\ 174\\ 175\\ 176\\ 177\\ 178\\ 179\\ 180\\ 181\\ 182\\ 183\\ 184\\ 185\\ 186\\ 187\\ 188\\ 187\\ 188\\ 187\\ 190\\ 191\\ 192\\ 193\\ 194\\ 195\\ 196\\ 197\\ 200\\ 201 \end{array} $

-

APPENDIX F1 : EXAMPLE OF OUTPUT FROM PROGRAMME OMNIS CROSS REFERENCING OF SURVEY LOCATION TO COMPUTER SEQUENCE AND REVERSE

LOCATION TO SEQUENCE NUMBER

.

Dam	LOC TRANSECT	ATION SEGMENT	DISTANCE	SEQUENCE
ND	6	B	300	202
ND	6	В	350	202
ND	7	Α	50	203
ND	7	A	100	205
ND	7	A	150	205
ND	7	А	200	208
ND	7	А	250	208
ND	7	В	0	208
ND	7	В	50	210
ND	7	В	100	210
ND	7	В	150	212
ND	7	В	200	212
NL	7	B	250	213
ND	8	Α	0	214
ND	8	A	50	215
ND	8	Α	100	217
ND	8	В	50	218
ND	8	В	100	218
ND	9	A	0	220
ND	9	A	50	221
ND	9	A	100	222
ND	9	A	150	223
ND	9	A	200	224
ND	9	A	250	225
ND	9	A	300	226
NÐ	9	A	350	220
ND	9	в	50	228
ND	9	В	100	220
ND	9	в	150	230
ND	10	A	50	231
ND	10	A	100	232
ND	10	A	150	233
D	10	A	200	233

TOTAL NUMBER OF SEGMENTS = 84

APPENDIX F1 : EXAMPLE OF OUTPUT FROM PROGRAMME OMNIS CROSS REFERENCING OF SURVEY LOCATION TO COMPUTER SEQUENCE AND REVERSE

SEQUENCE NUMBER TO LOCATION

SEQUENCE	DAM	TRANSECT
151	ND	1
152	ND	î
153	ND	1
155	ND	1
155	ND	1
156	ND	1
158	ND	2
158	ND	
158	ND	2 2 2 3 3
160	ND	2
161	ND	2
162	ND	2
163	ND	3
164	ND	3
165	ND	3
166	ND	3
167	ND	з
168	NE	4
169	ND	4
170	ND	4
171	ND	4
172	ND	4
173	ND	4
173	ND	4
175	ND	4
175	ND	4
177	ND	4
178	ND	4
179	ND	4
180	ND	4
181	ND	4
182	ND	5
183	ND	5
185	ND	5
185	ND	5
185	ND	6
187	ND	6
188	ND	6
188	ND	6
190	ND	6
191	ND	6
192	ND	6
192	ND	6
194	ND	6
195	ND	6
195	ND	6
190	ND	6
197	ND	6
198	ND	6
		6
200	ND	
201 202	ND ND	6
202	ND	0

SEGMENT	DISTANCE
A	0
A	50
A	100
в	50
в	100
в	150
A	0
A	50
A	100
B	50 100
B A	0
A	50
A	100
A	150
A	200
A	250
A	0
A	50
A	100
A	150
A	200
A	250
A	300
A	350
в	0
в	50
В	100
B	150
B	200
B	250
A	0
A	50 100
A B	50
A	0
A	50
A	100
A	150
A	200
A	250
A	300
A	350
A	400
A	450
A	500
в	50
в	100
В	150
в	200
в	250
В	300

F4.

APPENDIX F1 : EXAMPLE OF OUTPUT FROM PROGRAMME ONNIS CROSS REFERENCING OF SURVEY LOCATION TO COMPUTER SEQUENCE AND REVERSE

.

SEQUENCE NUMBER TO LOCATION

. .

SEQUENCE	DAM	TRANSECT	SEGMENT	DISTANCE
203	ND	6	B	350
204	ND	7	Α	50
205	ND	7	Α	100
206	ND	7	A	150
207	ND	7	A	200
208	ND	7	A	250
209	ND	7	B	0
210	ND	7	B	50
211	ND	7	B	100
212	ND	7	B	150
213	ND	7	B	200
214	ND	7	B	250
215	ND	8	A	0
216	ND	8	Α	50
217	ND	8	A	100
218	ND	8	В	50
219	ND	8	B	100
220	ND	9	A	0
221	ND	9	A	50
222	ND	9	A	100
223	ND	9	A	150
224	ND	9	A	200
225	ND	9	A	250
226	ND	9	A	300
227	ND	9	A	350
228	ND	9	В	50
229	ND	9	В	100
230	ND	9	B	150
231	ND	10	A	50
232	ND	10	A	100
233	ND	10	A	150
234	ND	10	A	200

TOTAL NUMBER OF SEGMENTS = 84

APPENDIX F2 : EXAMPLE OF OUTPUT FROM PROGRAMME OMNIS SPECIES RATE SUMMARY REPORT USED TO ESTABLISH RARITY OR ABUNDANCE OF SPECIES

North Dandalup

DDE	ES SPECIE SCIENTIFIC NAME
-	Eucalyptus calophylla
1	Eucalyptus laeliae
-	Eucalyptus megacarpa
	Eucalyptus marginata
	Eucalyptus patens
	Eucalyptus wandoo
	Banksia grandis
	Banksia littoralis
	Banksia littoralis var. semi-nuda
-	Melaleuca preissiana
	Allocasuarina fraseriana
	Persoonia longifolia
	Persoonia elliptica
	Acacia alata
	Acacia extensa
-	Acacia preissiana
	Acacia urophylla
	Adenanthos bargbigera
26	Agonis linearifolia
27	Paraserianthes lophantha
28	Astartea fascicularis
29	Baeckea camphorosmae
31	Bossiaea ornata
32	Caustis dioica
33	Chorizema ilicifolium
34	Clematis pubescens
36	Dampiera alata
38	Daviesia decurrens
42	Grevillea bipinnatifida
43	Grevillea diversifolia
45	Grevillea wilsonii
48	Hakea lissocarpha
50	Hakea petiolaris
52	
	Hibbertia rhadinopoda
	Hibbertia commutata
-	Hovea chorizemifolia
	Hypocalymma angustifolium
	Hypocalymma cordifolium
60	
	Lasiopetalum floribundum
	Lepidosperma angustatum
	Lepidosperma tenue
65	
66	
67	
68	Pericalymma ellipticum
69	Leucopogon capitellatus
71	Leucopogon nutans
72	Leucopogon propinquus Leucopogon verticilatus

		OCCURR	ENCES		
RATE-1	RATE-2	RATE-3	RATE-4	RATE-5	TOTAL
1	7	29	20	21	78
4	. 4		1	1	10
-	_	1	1	1	3
5	5	8	10	39	67
2	6 1	4	5	3	20 1
1	2	8			11
1	1	0			2
1	•				1
				1	1
2	1	1	1		5
9	10	1			20
3 2	3	1	2		3 8
1	14	3	2		20
•	• •	1	-		1
3	19	10	3	1	36
2	8	1		_	11
	_	4	4	3	11
	2	,			2 9
1 4	1 3	6 2	1 6		15
3	14	15	5		37
5	1		•		1
1	ī	5	1		8
1	9	7	2		19
1	9	5	1		16
4	3	_			7
2		3			5
3 1	1	1 4	8 2		13 7
4	6	21	6		37
i	-	1	_		2
	5	17	26	2	50
3	6	8	2		19
4	13	1	1		19
8	3	1 12	5		12 25
2	6 1	12	5	1	4
5	10	1	1 1 5	•	17
1	4	2	5	5	17
3	7	4	3		17
	15	15	5		35
	2	4	3		9
1	3	5	2		11
2	19	4		1	25 1
2	15	16	7		40
2	6	3			11
6	7	3			16
1	11	7	3		22
5	22	22	11		60

F5.

F6.

APPENDIX F3 : EXAMPLE OF OUTPUT FROM PROGRAMME OMNIS SPECIES OCCURRENCE REPORT USED TO LOCATE RARE SPECIES AND DEFINE THEIR ECOLOGICAL AFFINITIES

SPECIE	SPECIE	SPECIE		1.00	ATION	
ODE	SCIENTIFIC NAME	RATE	Dam	TRANSECT		DISTANCE
2	Eucalyptus laeliae	2	ND	3	A	. 0
		5	ND	3	A	50
		2	ND	3	A	
		4	ND	3	A	100
		1	ND	3		200
		1	ND	4	A	250
					A	0
		2	ND	4	A	50
		2	ND	4	A	100
		1	ND	4	A	150
		1	ND	4	A	200
3	Eucalyptus megacarpa	3	ND	1	A	0
		4	ND	1	Α	50
		5	ND	2	A	õ
,	Eucalyptus wandoo	2	ND	3	A	o
0	Banksia littoralis	1	ND	7		
		2		7	B	0
		2	ND	8	A	0
	Banksia littoralis var. semi-nuda	1	ND	9	A	0
	Melaleuca preissiana	5	ND	10	A	50
	Allocasuarina fraseriana	4	ND	1	B	50
		1	ND			
		1		1	B	100
		-	ND	5	A	0
		2	ND	9	A	300
		3	ND	9	A	350
1	Persoonia elliptica	1	ND	4	в	150
		1	ND	4	B	250
		1	ND	6	Ă	450
	Acacia alata	_				
1	nualia alala	3	ND	1	A	0
		4	ND	1	A	50
		2	ND	4	В	0
		2	ND	5	Α	0
		1	ND	6	Α	0
		2	ND	9	A	0
		1	ND	9	B	150
		4	ND	10	Ã	50
1 4	Acacia preissiana	з	ND	10	A	200
7 F	Paraserianthes lophantha	-	A UP:	-		
. r	a ase tenthes ruphantha		ND ND	8 8	A A	0
		٤		D	м	v
1 F	Astartea fascicularis		ND	1	Α	0
			1.175	-		~
		2	ND	2	A	0

APPENDIX F4 : EXAMPLE OF OUTPUT FROM PROGRAMME OMNIS SPECIES FLOODING IMPACT REPORT USED TO DEFINE THE IMPACT OF INUNDATION ON INDIVIDUAL SPECIES

ħ	NORTH DANDALUP: IMPACT INNUNDATION TO L.). LEVEL
SPECIE	SPECIE	OCCURRENCES
CODE	SCIENTIFIC NAME	
1	Eucalyptus calophylla	47
2	Eucalyptus laeliae	5
3	Eucalyptus megacarpa	1
4	Eucalyptus marginata	41
	Eucalyptus patens	12
	Banksia grandis	5
10	Banksia littoralis	2
11	Banksia littoralis var. semi-nuda	1
13	Melaleuca preissiana	1
15	Allocasuarina fraseriana	2
	Persoonia longifolia	10
18	Persoonia elliptica	1
	Acacia alata	5
20	Acacia extensa	12
	Acacia preissiana	1
23	Acacia urophylla	22
24	Adenanthos bargbigera	2 8
26	Agonis linearifolia	2
27	Paraserianthes lophantha	2 6
28		13
	Baeckea camphorosmae	24
31		1
	Caustis dioica	6
33		7
34		11
36	Dampiera alata	2
38		2
42		9
43		28
48		1
50		31
52	Hibbertia hypericoides	10
53		10
54		8
56		16
57		4
58		7
60		4
62	Laslopetatum floribundum	16
63		22 7
64	I	7
65		14
66	Leptocarpus Coangustatus Leptomeria cunninghamii	23
67		6
69		9
71 72		12
73		35
75) Nati Uzamia (1997 - 1	

F7.

F8.

APPENDIX F4 : EXAMPLE OF OUTPUT FROM PROGRAMME OMNIS SPECIES FLOODING IMPACT REPORT USED TO DEFINE THE IMPACT OF INUNDATION ON INDIVIDUAL SPECIES

76 Melaleuca viminea 1 77 Mesomelaena tetragona 15 78 Patersonia occidentalis 2 79 Patersonia rudis 2 80 Phyllanthus calycinus 24 81 Pteridium esculentum 6 83 Petrophile striata 2 84 Sphaerolobium medium 7 87 Synaphea petiolaris 8 88 Trymalium ledifolium 12 87 Trymalium floribundum 12 90 Xanthorrhoea gracilis 21 91 Xanthorrhoea preissii 40 92 Cheilanthes austrotenuifolia 3 101 Tetrarrhena laevis 2 107 Gahnia trifida 1 110 Lepidosperma gracile 13 111 Lepidosperma leptostachyum 2 114 Lepidosperma pruinosum var. rigidulum 1 125 Loxocarya aspera 1 126 Loxocarya fasciculata 11 127 Loxocarya ? flexuosa 3 133 Lomandra haemaphrodita 1 135 Lomandra preissii 2 136 Lomandra purpurea 1 137 Lomandra sonderi 2 139 Agrostocrinum scabrum 7 140 Borya sphaerocephala 2 141 Caesia parviflora 1 142 Laxmannia sessiflora 1 144 Thysanotus dichotomous 3 145 Thysanotus multiflorus 1 146 Thysanotus patersonii 7 147 Thysanotus thyrsoideus 2 148 Tricoryne elatior 2 149 Burchadia umbellata 4 150 Conostylis aculeata 8 152 Conostylis serrulata 2 153 Conostylis setigera 12 154 Conostylis setosa 15 155 Haemodorum laxum 4 167 Thelymitra crinita 21 172 Dryandra nivea 24 177 Grevillea pilulifera 13 180 Hakea amplexicaulis 14 183 Hakea stenocarpa 6 185 Hakea undulata 1 186 Isopogon asper 6 188 Isopogon sphaerocephalus 7 202 Ranunculus colonorum 3 203 Cassytha racemosa 13 204 Drosera gigantea 1 206 Drosera menziesii 1 214 Billardiera varifolia 3

APPENDIX F4 : EXAMPLE OF OUTPUT FROM PROGRAMME OMNIS SPECIES FLOODING IMPACT REPORT USED TO DEFINE THE IMPACT OF INUNDATION ON INDIVIDUAL SPECIES

217	Acacia dentifera	2
218	Acacia divergens	2
220	Acacia ephedroides	1
221	Acacia lateriticola	24
224	Acacia nervosa	11
227	Acacia pulchella	16
229	Acacia stenocarpa	2
235	Chorizema dicksonii	3
236	Chorizema rhombeum	14
238	Daviesia horrida	3
247	Gompholobium marginatum	13
248	Gompholobium polymorphum	2
249	Gompholobium preissii	1
251	Gompholobium ? venustum	4
252	Hovea trisperma	2
253	Jacksonia alata	1
255 257	1	
265	Boronia fastigiata	10
269	Eriostemon spicatus	7
270	Tetratheca hirsuta	11
273	Comesperma ciliatum	2
277	Poranthera microphylla	2
278	Stackhousia huegelii	5
280	Tripterococcus brunonis	2
281	Dodonaea ceratocarpa	4
290	Thomasia paniculata	2
292	Hibbertia amplexicaulis	14
294	Hibbertia huegelii	1
298	Hibbertia pilosa	9
301	Hybanthus debilissimus	2
305	Pimelea ciliata	10
306	•	3
	Pimelea preissii	3
	Pimelea suaveolens	5
310	Pimelea sylvestris	1
	Calothamnus quadrifidus	2
314	Darwinea citriodora	7
315	Darwinea aff. citriodora	6
316	Darwinea thymoides	1
324	Melaleuca scabra	2
336	Platysace compressa	1
337	Platysace tenuissima	1 3
339 340	Xanthosia candida Andersonia lehmanniana	1
340 341		7
341 345	Astroloma pallidum Logania serpyllifolia	2
345 348	Hemigenia incana	2 2
349	Hemigenia ramosissima	1
357	Opercularia echinocephala	3
358	Opercularia vaginata	1
360	Isotoma hypocrateriformis	2
361	Lobelia alata	1
365	Dampiera linearis	15
	- 1	

APPENDIX F4 : EXAMPLE OF OUTPUT FROM PROGRAMME OMNIS SPECIES FLOODING IMPACT REPORT USED TO DEFINE THE IMPACT OF INUNDATION ON INDIVIDUAL SPECIES

LOCATION GROUP REPORT, USED TO CROSS REFERENCE GEOGRAPHICAL

372 Scaevola striata								
374 Levenhookia pusilla	21							
377 Stylidium amoemum	2		GROUP	SEQUENCE			CATION	
380 Stylidium bulbiferum	14			NUMBER	DAM	TRANSECT	SEGMENT	DISTANCE
381 Stylidium calcaratum van satesau	7							
/·	12		Q	204	ND	7	A	50
	3		Q	205	ND	7	Α	100
386 Stylidium junceum	9		ŭ					
387 Stylidium lineatum	2			locations	in the	acoup =	2	
395 Brachycome iberidifolia	2		Number of	IULALIUNS	TH CHE	gi oup -	-	
397 Craspedia sp. (A)	1					-		50
400 Helipterum cotula	2		QT	160	ND	2	B	50
406 Senecio hispidulus	1		QT	206	ND	7	A	150
407 Senecio leucoolossus	1							
	1		Number of	locations	in the	group =	2	
412 Pentapeltis peltigera	15		Number of	1020010112		3. =F		
413 Mirbelia dilatata				010	ND	7	a	50
414 Neurachne alopecuroidea	5		R	210	ND		B	50
415 Lechenaultia biloba	11		R	218	ND	8	В	50
416 Astroloma ciliatum	8							
417 Cyathochaeta avenacea	11		Number of	locations	in the	group =	2	
418 Pterostvile vittata	5					- 1		
	1		RG	163	ND	3	A	50
	27		RG	164	ND	3	A	100
421 Drosera erythrorhiza	1				ND	3	A	200
422 Dianella revoluta			RG	166		3	Â	250
423 Comesperma virgatum	2		RG	167	ND	د	н	200
424 Kennedia prostrata	3							
425 Hakea trifurcata	10		Number of	locations	in the	group =	4	
	5							
	3		RS	221	ND	9	A	50
429 Anigozanthos manglesii	5			~~ -				
431 Sowerbaea laxiflora	J						1	
432 Dryandra bipinnatifida	4		NUMBER OF	locations	in the	group -	1	
433 Haemodorum paniculatum	3					_		100
434 Brunoniana australis	4		RT	211	ND	7	В	100
436 Andersonia aristata	1		RT	212	ND	7	В	150
	1		RT	213	ND	7	В	200
	1		RT	219	ND	8	В	100
438 Baumea ? vaginalis	3					_		
443 Opercularia hispidula	4			locations	in the		4	
401 Moss	0		Number of	· IOCACIUNS	TH CHE	a aroup -	-	
452 Parmelia	3							150
	1		S	156	ND	1	В	150
			S	185	ND	5	В	50
Total number of anni-			S	224	ND	9	A	200
Total number of species impacted = 195			- c	225	ND	9	Α	250
			5	226	ND	9	A	300
			5			ó	Δ	350
			S	227	ND	7		100
			S	229	ND	9	B	100
			Number o	f locations	in the	e group =	7	
		_						
		5	SO	192	NĽ	6	А	300
			Number o	f locations	; in th	e group =	1	
			00	153	ND	1	A	100
			SP		ND		В	100
			SP	155	NĐ	1	D	100
			Number o	f locations	s in th	e group =	2	

APPENDIX F5 : EXAMPLE OF OUTPUT FROM PROGRAMME OMNIS AND ECOLOGICAL DATA

F11.

-

APPENDIX F6 : EXAMPLE OF OUTPUT FROM PROGRAMME OMNIS LOCATION CLASS SPECIES REPORT USED TO BROADEN DEFINITION OF SITE-VEGETATION TYPES

ND: TYPE CQ/ 157,176,182,209,215,220.

	/	210,220.
SPE(COI	U LUIE	OCCURRENCE
1	Eucalyptus calophylla	
3	3 Eucalyptus megacarpa	5
4	Eucalyotus marginata	1
5	Eucalyptus patens	2
	Banksia littoralis	5
11	Banksia littariis	2
15	Banksia littoralis var. semi-nuda	1
19	Allocasuarina fraseriana Acacia alata	1
20	Acacia extensa	3
22	Acacia extensa	1
26	Acacia urophylla	1
27	The second structure and second	6
	The set remunes i bonantes	2
28	The sea rastitularie	5
33	Chorizema ilicifolium	.)
36	Dampiera alata	
43		1
48	Hakea lissocarpha	6
52	Hibbertia hypericoides	1
56	Hovea chorizemifolia	1
58		1
60	Kennedia coccinea	2
63	Lepidosperma angustatum	1
64	Ledidosperma tenue	1
65	Lepidosperma tetraquetrum	1
66	Leptocarpus coangustatus / scariosu	6
69	Leucopogon capitellatus	
75	Macrozamia riedlei	1
80	Phyllanthus calycinus	4
81	Pteridium esculentum	1
89	Trymalium floribundum	4
91	Xanthorrhoea preissii	6
	Pridosoppa lasta i	1
	Lepidosperma leptostachyum	1
	Loxocarya ? flexuosa	1
	Thysanotus dichotomous	1
	Thysanotus patersonii	1
	Tricoryne elatior	1
	Conostylis aculeata	1
77 (Grevillea pilulifera	1
14 1	Sillardiera varifolia	
17 4	Acacia dentifera	1
18 4	Acacia divergens	1
21 A	Acacia lateríticola	2
27 A	cacia pulchella	1
38 D	aviesia horrida	1
i7 0	xylobium linarifolium	1
ю т	homasia paniculata	1
8 H	libbertia pilosa	2
	imelea ciliata	2
	arwinea citriodora	2
		2

APPENDIX F6 : EXAMPLE OF OUTPUT FROM PROGRAMME OMNIS LOCATION CLASS SPECIES REPORT USED TO BROADEN DEFINITION OF SITE-VEGETATION TYPES


315	Darwinea aff. citriodora	1
339	Xanthosia candida	1
380	Stylidium bulbiferum	1
412	Pentapeltis peltigera	2
413	Mirbelia dilatata	3
414	Neurachne alopecuroidea	1
431	Sowerbaea laxiflora	1
438	Baumea ? vaginalis	3
443	Opercularia hispidula	1
451	Moss	1

Total number of species in class = 59

F12.

.

F13.





APPENDIX G :

APPENDIX G : EXAMPLE OF OUTPUT FROM PROGRAMME EXCEL IMPACT OF INUNDATION DAM: NORTH DANDALUP TRANSECT 8 240 Ð 230 HEIGHT ABOVE SEA LEVEL 220 210 200 190 180 170 100 0 DISTANCE ALONG TRANSECT (M)

USED TO REFINE ECOLOGICAL RELATIONSHIPS AND IMPACT OF INUNDATION







APPENDIX G : EXAMPLE OF OUTPUT FROM PROGRAMME EXCEL USED TO REFINE ECOLOGICAL RELATIONSHIPS AND IMPACT OF INUNDATION

ND 8

Sequence Number for location Dam	1 219 ND	9 218 ND	3 21 ND		
Transect	-			ND	ND
Segment	B	, c B	-		B 8
Distance	100	-	, A _	A	A
Bearing) 50	
Topographical Position		266			
Topographical Steepness	4	-		-	
Rock Outcrop Composition	2			-	-
Rock Dutcrop Extent	2	_	_		•
Soil Colour	1	•	-	-	
Soil Texture	4				45
	- 36				
Tree Canopy Height Tree Density	2			1	1
	3	-	1	1	1
Condition of Yegetation Cause of Disturbance	3		2		2
Time since disturbance	5	-	5		3
Class	4	-	4	1	1
	RT		CQ	Т	T
Code Species Scientific Name	***·	***	ŦŦŦ	***	****
	0	0	2	0	0
,	0	0	4	0	0
27 Paraserianthes lophantha	0	0	2	0	0
28 Astartea fascicularis	0	0	3	0	0
43 Grevillea diversifolia	0	0	4	0	0
56 Hovea chorizemifolia	0	0	3	Ō	Ō
65 Lepidosperma tetraquetrum	0	0	4	Ō	ŏ
66 Leptocarpus coangustatus / scariosu:	0	Ō	3	ŏ	ŏ
111 Lepidosperma leptostachyum	0	Õ	2	õ	Ő
150 Conostylis aculeata	Ō	Ō	2	ŏ	õ
214 Billardiera varifolia	Ō	Ō	Ť	, O	Õ
218 Acacia divergens	Ō	Õ	4	0	Õ
5 Eucalyptus patens	ō	3	5	0	0
20 Acacia extensa	õ	ž	0	4	0
89 Trymalium floribundum	Õ	ō	4	3	
203 Cassytha racemosa	õ	Ő	-		0
221 Acacia lateriticola	0		0	1	0
298 Hibbertia pilosa	0	0	1	2	0
305 Pimelea ciliata	0	0	2	3	0
377 Stylidium amoemum		1	2	0	0
412 Pentapeltis peltigera	0	0	0	3	0
423 Comesperma virgatum	0	0	2	2	0
81 Pteridium esculentum	0	0	0	1	0
4 Eucalyptus marginata		0	2	2	4
9 Banksia grandis	3	0	0	5	5
17 Persoonia longifolia	0	0	0	2	3 2
23 Acacia urophylla	0	0	0	1	
	2 2	0	0	4	4
P and a second	2	0	0	3	3
	2	0	0	0	2
	0	0	0	2	3
62 Lasiopetalum floribundum	0	0	0	5	4
57 Leptomeria cunninghamii	0	0	0	0	2
59 Leucopogon capitellatus	3	2	0	2	2
72 Leucopogon propinquus	0	0	0	0	1

APPENDIX G : EXAMPLE OF OUTPUT FROM PROGRAMME EXCEL USED TO REFINE ECOLOGICAL RELATIONSHIPS AND IMPACT OF INUNDATION

ND 8

G3.