
### Introduction to the Department of Conservation and Land Management



### Organisation Structure



# Parks and Visitor Services Division

#### **Parks Policy and Services:**

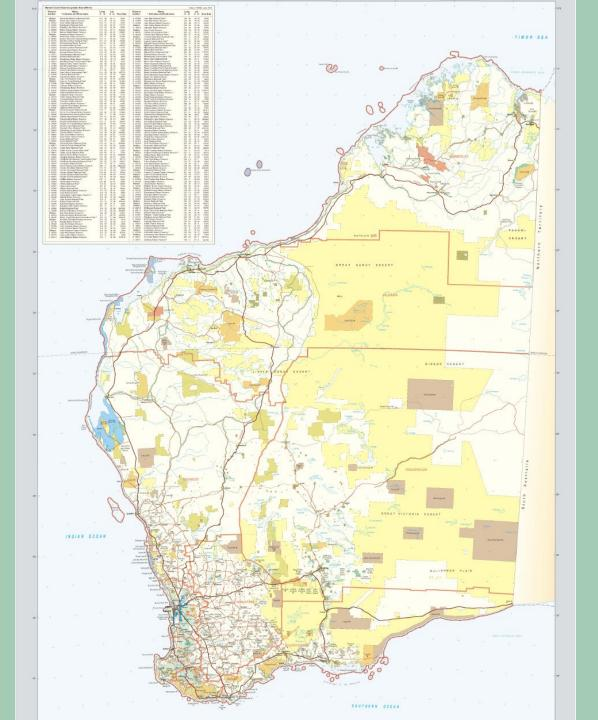
- Property and Policy
- Tourism and Marketing
- Research and Information
- Land and External Funding
- Administration and Finance
- Output Coordination
- Indigenous Heritage

# Parks and Visitor Services Division

#### **Visitor and Regional Services:**

- Management Planning
- Recreation and Landscape
- Interpretation and Visitor Information
- Community Involvement
- Tracks and Trails

### CALM Estate



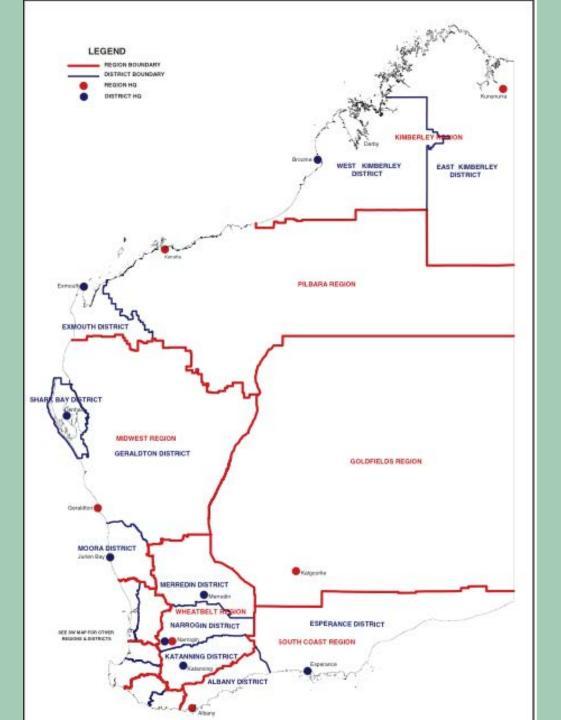
# Named Crown Reserves greater than 2000ha

Reserve number	Name * indicates unoffical name	Lon		Lat. d m	Area (ha)	Reserve number	Name * indicates unoffical name	Lo		Lat d m	Area (ha
Multiple	Alexander Morrison National Park	115		30 4 33 19	8500 3250	A 47886	Lake Mur National Park *	116		34 33	
Multiple A 30192	Arthur River Nature Reserve Avon Valley National Park	117	25	31 37	4370	A 31880 C 32339	Lake Muir Nature Reserve Lake Shaster Nature Reserve	120	43	34 29	
A 31809	Badgingarra National Park	115	26	30.27	13110	Multiple	Lake Varley Nature Reserve	118		32 42	
C 42720 A 26808	Baladjie Lake Nature Reserve * Barlee Hange Nature Reserve	118	54	23 17	8920	C 19214	Lakeside Timber Reserve Lane Poole Reserve	121	34	30 48	2390
A 11648	Barrow Island Nature Reserve	115	23	20 47	104540 23480	Multiple A 46231	Laterite Conservation Park*	116		33 12 14 57	51640 12190
Multiple	Beaumont Nature Reserve *		43	33 38	11760	A 46233	Lawley River National Park*	125		14 42	
C 24496 A 24869	Beekeepers Nature Reserve *	115	0	29 44	67900	Multiple	Leeuwin Naturaliste National Park	115		34 20	18880
A 47670	Bernier And Done Islands Nature Reserve Blackwood River National Park *	119	21	24 59 34 64	9720 20480	A 42032 C 26666	Lesuour National Park Lupton Conservation Park *	115		30 8	27240 9330
C 41806	Boonanaming Nature Reserve *	115	55	31 14	9250	A 34604	Mangkili Claypan Nature Reserve	124	15	25 23	3640
A 35004	Boorabbin National Park	120	7	31 14	26000	Multiple	Millstream-Chichester National Park	117		21 35	
A 47665 C 27872	Boorara-Gardner National Park* Boothendarra Nature Reserve	116		34 45	11010 2080	A 47669 A 37883	Milyeannup National Park.* Mirina National Park.*	128	39 46	34 08 15 48	18890 2070
Multiple	Boyagin Nature Reserve	116	53	32 28	4970	A 46232	Mitchell River National Park.*	125		14 55	115320
A 47671	Boyndaminup National Park *		33	34 30	5440	A 14429	Mollerin Nature Reserve *	117		30 31	8540
A 47956 A 29019	Bramley National Park * Broakaway Ridgo Nature Reserve	115		33 56 33 13	3890	A 39826 C 28462	Monadnocks Conservation Park Moore River National Park	116		32 25 31 5	15420 17250
C 43101	Brooking Gerge Conservation Park *	125	30	18 0	7970	C 41830	Moore River Nature Reserve *	115		31 10	
C 19825	Bullock Holes Timber Reserve	121	48	30.31	13230	A 41051	Mount Augustus National Park	116	49	24 18	9170
A 20063	Burdett South Nature Reserve * Burma Boad Nature Reserve	122	12	33 32	4470	A 40837 A 47888	Mount Frankland National Park Mount Frankland North National Park *	116		34 46 34 39	22050
A 26663 A 26161	Camel Lake Nature Reserve	115	58	26 57 34 17	3210	A 47889	Mount Frankland South National Park.*	116		34 48	
C 46122	Cane River Conservation Park*	115	33	22 09	147570	A 47891	Mount Lindesay National Park *	117		34 47	39540
A 47884	Canning National Park.*		07	32 07	2490	C 36208	Mount Manning Range Nature Reserve	119		29 50	190120
C 24618 Multiple	Capamauro Nature Reserve Cape Arid National Park	115	28	29 54 33 47	4890 279380	A 47890 A 47880	Mount Roe National Park *	117		34 42	
Multiple	Cape Le Grand National Park	122	9	33 56	31800	A 31428	Mundaring National Park * Mungaroona Range Nature Reserve	118		21 34	
A 27288	Cape Range National Park	113	54	22 9	47660	A 31799	Muntz Nature Reserve *	122	49	33 34	3628
A 28250	Carlyam Nature Reserve	117	27	29 59	2720	Multiple	Nambung National Park	115		30 34	18360
A 31764 A 19210	Cheadanup Nature Reserve Cheddarcooping Nature Reserve *	120	39	33 30 54	6810 5260	C 28558 A 34720	Namming Nature Reserve Neale Junction Nature Reserve	115		30 57 28 19	5430 723070
A 28396	Chinocup Nature Reserve	118	25	33.26	18830	C 34776	Neendojer Rock Nature Reserve *	119		31 53	
Multiple	Coblinine Nature Reserve	117	45	33 38	4170	C 31781	Nilgen Nature Reserve	115		30 58	
A 35104	Golfier Range National Park	118	16	24 36	235160	A 20336	North Karlgarin Nature Reserve North Tarm Book Nature Reserve	118		32 59	
G 41933 G 19640	Coomailo Nature Reserve Coonana Timber Reserve	115	55	30 14	8810 37060	A 29857 A 27632	Nuytsland Nature Reserve	118 126		32 8	625340
A 26793	Corackerup Nature Reserve *	118	40	34 11	4330	C 31967	Ord River Nature Reserve	128	20	15 4	79840
A 29993	Coulomb Point Nature Reserve	122	16	17 17	28680	A 41010	Owingup Nature Reserve *	117		35 0	2460
A 47885 Multiple	Dalgarup National Park * D'Entrecasteaux National Park	116	7	32 58 34 45	2380	A 29880 C 42155	Pallanip Nature Reserve Parry Lagoons Nature Reserve	119		33 12 15 35	4190 36110
C 41831	De La Poer Range Nature Reserve		42	27 26	74840	A 38004	Peak Charles National Park	121	6	32 54	39960
C 43099	Devonian Reef Conservation Park *	125	7	17 39	41370	A 47881	Pickering Brook National Park.*	116	06	32.03	6340
B 34944 Multiple	Dolphin Island Nature Reserve Dongolocking Nature Reserve	116	51	20 29 33 10	3200 2640	A 25210 A 34605	Pinjarrega Nature Reserve Plumndge Lakes Nature Reserve	115		29 31	18220
A 36128	Dragon Rocks Nature Reserve	119	2	32 45	32200	A 34605 A 18987	Porongurup National Park	117		34 40	308090 2620
A 35918	Dragon Tree Scak Nature Reserve *	123		19 40	17730	C 27164	Prince Regent Nature Reserve	125		15.25	
A 31302	Drovera Cave National Park	115	5	30 13	2680	C 39898	Pumululu Conservation Reserve	128		17 19	79800
A 32853 C 28664	Drysdale River National Park Dumbleyung Lake Nature Reserve	126	36	15 10 33 19	445260	A 33842	Pumululu National Park Quarram Nature Reserve	128		17 27 35 0	239720
B 36957	Dundas Nature Reserve *	122	34	32 28	780680	A 30491	Queen Victoria Spring Nature Reserve	123		30 23	
C 36445	Dunn Rock Nature Reserve	119	28	33 21	27350	C 25506	Quindrup Nature Reserve*	116		34 24	2650
C 19845 A 47877	Emu Rooks Timber Reserve Easter National Park *	123	11	30 50	8190 2990	A 34607	Rudall River National Park Scabill Tember Reserves	122	35 13	22 25	
V 395500	Eucla National Park *	128	57	31 41	3500	C 19621 A 25373	Scahill Timber Reserve Scott National Park	115	14	31 8	3270
Multiple	Fitzgerald River National Park		50	34 0	329680	C 42749	Soott Reef Nature Reserve *	121	54	14.5	11680
A 42471 A 27023	François Peron National Park	113		25 43 32 57	52590	Multiple A 40836	Serpentine National Park*	116		32 21	4360
C 43100	Frank Hann National Park Geikie Gorge Conservation Park*	125	42	18 3	67550 5330	Multiple	Shannon National Park South Eneables Nature Reserve	116		29.59	52600 7910
A 28401	Geitie Gorge National Park	125	43	18 4	3140	C 36053	Southern Boekeepers Nature Reserve *	115		30 25	10810
A 34606	Gibson Desert Nature Reserve		29	24 55	1842860	Multiple	Stirling Range National Park	117		34 21	
C 46127	Gingilup Stramps Nature Reserve Goldfields Woodlands Conservation Park *	116	36	34 19	4330 33110	A 32590 A 25711	Stokes National Park Tann Rock Nature Reserve	121		33 49	2010
A 46126	Goldfields Woodlands National Park *	120	25	31 09	84610	Multiple	Tathra National Park	115		29 49	4320
A. 35637	Goongamie National Park		31	30 0	60400	C 42758	Tent Island Nature Reserve *	114		22 1	2020
A 30490 A 47664	Great Victoria Desert Nature Reserve		5	29:36	2495780 19380	A 47879	Tone-Perup Nature Reserve *	116		36 10	55940
A 47664 A 47663	Greater Beedelup National Park." Greater Dordagup National Park."	115		34 21 34 29	6410	C 40628 Multiple	Toolonga Nature Reserve Tomdirrup National Park	114	53	26 46 35 5	404560 3940
A 47878	Greater Hawke National Park *	116	04	34.33	14000	C 27985	Truslove Townsite Nature Reserve*	121	44	33 22	6070
A 47662	Greater Kingston National Park *	116		34 06	21000	Multiple	Tuart Forest National Park	115		99 97	2050
A 47661 A 30583	Greater Preston National Park * Griffiths Nature Reserve *	116	5	33 33	12670 5420	Multiple A 27956	Tutanning Nature Reserve Two Peoples Bay Nature Reserve	117	20	32 33 34 58	2310 4740
A 32549	Harris Nature Reserve	118		32 51	3600	A 25798	Unicup Nature Reserve	116		34 21	3300
A 47882	Helena National Park *	116	18	32 07	12260	Multiple	Urawa Nature Reserve	115	37	28 17	8760
C 23527	Helms Arboretum*	121		33 43	3750	C 19764	Wallaby Rocks Timber Reserve	122		30 50	
A 47668 C 41865	Hilliger National Park Indiana Spring Nature Reserve	115	19	26 41	2630	Multiple A 35752	Walpole-Nomalup National Park Walyahmoning Nature Reserve	116		35 0	19450 20930
A 47686	Jane National Park*		14	34 35	6860	G 31875	Wanagarren Nature Heserve	115		38 45	10990
A 40156	Jerdacuttup Lakes Nature Reserve *	120	18	33 55	7580	C 36388	Wandana Nature Resenre	115	16	28 7	54820
C 24049	Albadji Naturo Reserve	119	44	31 36	208870	A 47883	Wandoo National Park *	116		32 03 27 19	
A 7537 A 27004	John Forrest National Park Kalbarri National Park	116	15	31 52 27 44	2680 183000	A 30897 Multiple	Wanjami Nature Reserve Warren National Park	120		34 30	53250 2980
C 33300	Kambalda Nature Reserve	121	34	31 11	3680	Multiple	Watheroo National Park	115	52	30 20	44470
C 19211	Kangaroo Hitts Timber Beserve	121	3	31 0	3120	Multiple	Waychinicup National Park *	118	22	34 52	3980
A 30082	Kanjini National Park	118	12	22 40	627440 2006000	A 46213 A 98177	Wellington National Park West Cape Howe National Park *	116		33 21 35 6	16790
A 36936 Multiple	Karrous Hill Nature Reserve * Kan Rock Nature Reserve *	117	98	29 58 33 32	309880	A 26177 A 47887	Whicher National Park *	115		35 6 33 46	8340
A 42474	Kennedy Range National Park	115	3	24 35	141660	A 47687	Wiltshire - Butler National Park	115	30	34 01	11650
A 46235	King Leopold Ranges Conservation Park*	125	13	17 06	392100	A 31107	Windjana Gorge National Park	124		17.25	2130
Multiple	Kondinin Salt Marsh Nature Reserve	118	23	32 35	2210	C 29806	Wotto Nature Reserve Yakongo National Park	115		29.43 32.55	
C 31128 A 34522	Kundip Nature Reserve * Lake Ace Nature Reserve	120	13	33 43 32 59	2170 2390	G 19212	Yalari Timber Reserve	121	21	31 6	13090 6100
C 24789	Lake Campion Nature Reserve	118	25	31 7	10750	A 9968	Yanchep National Park	115	41	31 33	2888
A 21253	Lake Gounter Nature Reserve	118	50	32.25	3330	C 38283	Yardanogo Nature Reserve	115	4	29 24	6590
Multiple	Lake Huristone Nature Reserve	119	24	32 38	5000	Multiple	Yeal Nature Reserve *	115		31 24	
		119	31	32 58	40100	C 41936	Yellowdine Nature Reserve *	119		31 17	32800
A 38422 C 28073	Lake King Nature Reserve Lake Legue Nature Reserve	115	9	29 51	5040	Multiple	Yenyening Lakes Nature Reserve	117	15	32.13	3100

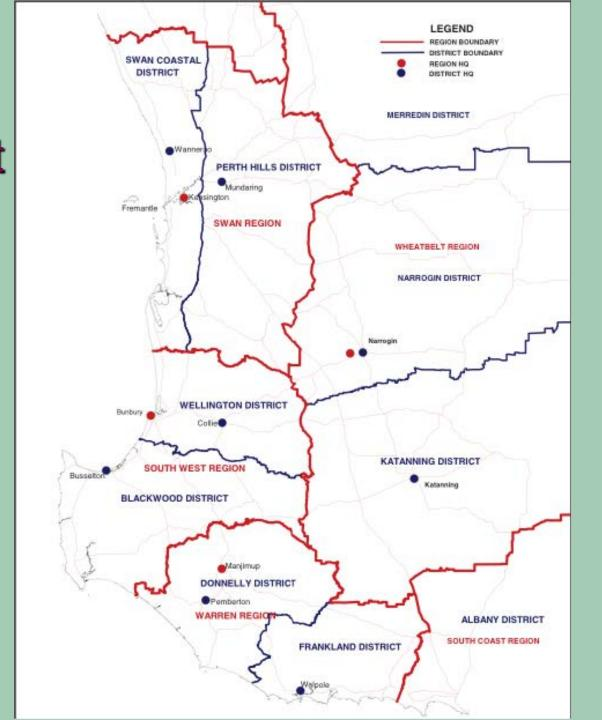
#### **CALM** Estate

- National Parks
- Conservation Parks
- Marine Parks
- Marine Management Areas
- State Forest & Timber Reserves
- Nature Reserves (Marine & Terrestrial)
- 5(1)(G) & 5(1)(H) Reserves
- Management Areas (Sect.16 & 16A)
- Other Reserves, Leasehold, Freehold land

Region
and
District
Boundaries



South - West
Region
and
District
Boundaries



# Land Management Planning The CALM Act

Corporate Plan

Regional Management Plan

Area Management Plan

Issue Plan

**Operational Plan** 

### Corporate Plan

Strategic Directions, Objectives and Strategies

Outputs:

Sustainable Forest Management

Parks and Visitor Services


Nature Conservation

### Corporate Plan

#### Strategic Directions, Objectives and Strategies

Achieve Outputs by:

- Conserving Biodiversity
- Creating sustainable community benefits
- Maintaining community involvement and support
- Improving the way we do business




#### Visits (millions) 1999 - 2005

From 2004 - 2005 Annual Report

# Controlling Bodies

ConservationCommission

Marine Parks and Reserves Authority



### WELCOME

# PARKS & VISITOR SERVICES STRATEGIC & BUSINESS DIRECTIONS



Tracy Shea
Coordinator, Visitor and Regional Services

#### OUTPUT

## Parks and Visitor Services

#### OUTCOME

 Community enjoyment and appreciation of parks, wildlife and the natural environment without compromising conservation and management operations.




#### TWO COMPONENTS

- People experiencing, enjoying and therefore appreciating and valuing the wildlife and natural environment.
- 2. People being given the opportunity to be meaningfully engaged and involved in maintaining biodiversity through contributing to management.

#### WHAT'S BEEN HAPPENING

- Over 25 million hectares of lands and waters (17 million in 1985).
- Creation of 36 new national parks and nature reserves, and 10 new conservation parks promised under the Governments Old Growth Forest policy.
- Parks and reserves increasingly valued for economic and social contribution, eg Bibbulmun Track; Tree Top Walk.



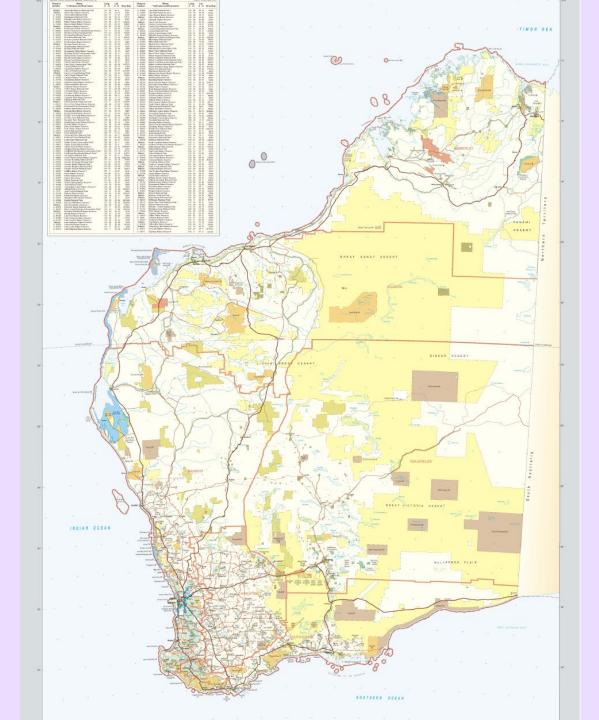
#### WHAT'S BEEN HAPPENING

- Increase in area of marine parks and reserves.
- Increased focus on management planning.
- Dramatic increase in visitation over a decade, up to 10.9 million visits (doubling over decade).
- Dramatic increase in number of volunteers and their support.
- High level of satisfaction of visitors about the job we are doing.

#### WHAT'S BEEN HAPPENING


- Establishing a research base:
  - Nature Based Tourism and Recreation Research Committee; plus
  - joined Cooperative Research Centre on Nature Based (Sustainable Tourism).
- Have identified a way forward for meaningful indigenous involvement in management subject to consultation.
- Expanded Aboriginal training and employment programs.
- Have established a system of strategic planning and forward estimates with integration between outputs.
- Have embraced the wider use of technologies and approaches to increase our capacities, eg VISTAT, RATIS.

### CALM Estate



#### **GROWTH IN RESERVES**

25.4 million hectares of the State's lands and waters






#### **GROWTH IN VISITORS**

Nearly 11 million visits in 2004/05



#### **GROWTH IN REVENUE**





#### **VOLUNTEERS**

A total of 7,600 registered volunteers and 444,000 hours contributed in 2004/05



#### ISSUES

- Budget, capital and recurrent.
- Management responsibilities increasing.
- Role in resolving planning issues.
- Joint management outcomes / reliant on external processes.

#### **CURRENT GOVERNMENT PRIORITIES**

#### Protecting old-growth forests:

new national parks (creation and development);

Walpole Wilderness;

beneficial outcomes from expenditure planning and developing new parks.

#### Indigenous involvement:

employment and social outcomes based on meaningful role in management.

#### Community involvement


an underpinning of direct and meaningful involvement of the community – a new "culture".

#### BUSINESS FOCUS 2005/06

Management planning Indigenous liaison Access Facility development Community involvement Facility maintenance New parks Revenue generation and management RATIS

Resource protection

### Organisation Structure



# Parks and Visitor Services Division

#### Parks Policy and Services:

- Tourism and Marketing
- Research and Information
- Land and External Funding
- Administration and Finance
- Indigenous Heritage

# Parks and Visitor Services Division

#### Visitor and Regional Services:

- Property and Policy
- Management Planning
- Recreation and Landscape
- Interpretation and Visitor Information
- Community Involvement
- Tracks and Trails

# We thank you and wish you many great adventures with



#### WELCOME

## Campground Host Information and Training Days



Tracy Shea
Coordinator, Visitor and Regional Services
Parks and Visitor Services Division
Department of Conservation and Land Management



Lorna Glen Station Bunkhouse


Year	Number of Volunteers	Hours Contributed
1998/99	2,400	108,634
1999/00	3,600	121,000
2000/01	4,499	190,000
2001/02	5,683	217,000
2002/03	5,160	264,000
2003/04	6,100	355,000
2004/05	7,600	444,000





Camping at the Hills Forest Discovery Centre





Lucky Bay - Cape Le Grand National Park





Hamersley Ranges in Karijini National Park





Mt Chance on the Bibbulmun Track





Nanga Campsite in Lane Poole Reserve

### We thank you and wish you many great adventures as a



#### Campground Host

