
Waterbird and Invertebrate Monitoring of the Warden and Gore Wetlands in November 2009 and February 2010



Adrian Pinder[#], David Cale[#], Anna Leung[#] and Stuart Halse^{*}

- # Science Division, Department of Environment and Conservation, Western Australia.
- * Bennelongia Pty. Ltd. 5 Bishop Street, Jolimont, Western Australia.

July 2010



Department of Environment and Conservation

CONTENTS

CONTENTS	. 1
INTRODUCTION	. 2
Warden system wetlands	. 2
Gore system wetlands	. 4
Climate in 2009-2010	. 4
METHODS	. 5
Waterbird surveys	. 5
November 2009 ground counts	5
November 2009 aerial counts	. 6
February 2009 ground counts	6
February 2010 aerial counts	. 7
Invertebrate sampling locations	. 7
Water chemistry	
Invertebrate sampling methods	. 8
Invertebrate sample processing	
Estimation of invertebrate biomass	. 9
Micro versus macro-invertebrates	10
Invertebrate identifications	
RESULTS AND DISCUSSION	10
Water chemistry	10
Waterbirds	11
2009 survey data	12
Patterns in waterbird diversity and abundance 2006-2010	14
Waterbird species of note	23
Invertebrate communities	25
Species richness in 2009	25
Invertebrate taxa collected in 2009	
Wetland invertebrate communities in 2009	28
Wetland invertebrate communities 2006 to 2009	32
Comments on aquatic invertebrate sampling methods	39
SUMMARY AND RECOMMENDATIONS	39
ACKNOWLEDGEMENTS	41
REFERENCES	41

Appendices

Appendix 1. Wetlands surveyed for waterbirds in the Warden and Gore systems in 2009/10.

Appendix 2. Aerial photos showing wetlands and wetland suites.

Appendix 3 (excel file). Ground counts of waterbirds for individual wetlands and suites for 2009/10.

Appendix 4 (excel file). All waterbird data for 2006 to 2010. Excel spreadsheet as electronic attachment.

Appendix 5. Aquatic invertebrate data for six wetlands sampled in October 2009.

INTRODUCTION

This report presents the fifth and sixth round of waterbird surveys of the Lake Warden and Lake Gore wetland systems, following on from the surveys between October 2006 and November 2008 (Halse 2007; Bennelongia 2008ab and 2009). We also present results of a third round of invertebrate sampling of selected Warden system wetlands, following sampling in 2006 and 2007 by Cook *et al.* (2007) and Cook and Farrell (2008). The aims of these monitoring programs have been to:

- Evaluate the ongoing value of these wetland systems as habitat for waterbirds, especially in relation to their status as Wetlands of International Importance.
- Monitor the diversity and abundance of aquatic invertebrates, particularly in relation to physical and chemical conditions, in the Warden system.
- Monitor the effects of the engineering intervention (drainage of water from Wheatfield to the ocean via Bandy Creek) to reduce the depth of the central complex of the Warden wetlands (Wheatfield to Windabout).

Warden system wetlands

Detailed descriptions of the Lake Warden and Lake Gore wetland systems, their biodiversity values and landscape settings are provided in DEC (2009ab). The Lake Warden system consists of three main wetland complexes, described in the draft Lake Warden Recovery Catchment Recovery Plan (2005-2030) as follows:

The eastern suite includes Ewans Lake, Mullet Lake and Station Lake. Neridup Creek and Bandy Creek flow into this suite at Ewans Lake. The surface water transported by these creeks flows from Ewans Lake into Mullet Lake and into Station Lake via a braided network when water levels reach 6.4 mAHD. Once Station Lake fills to an AHD depth of 4.4 meters it outflows to the Bandy Creek Weir at 1.27m AHD and into the Southern Ocean. Average water depths in the eastern suite of wetlands have doubled since 1985 (CALM Science Depth Data).

The central suite includes Lake Wheatfield, Woody Lake and Lake Windabout. Coramup Creek flows directly into this suite at Lake Wheatfield. The surface water transported by Coramup Creek flows from east to west through this suite by flowing from Lake Wheatfield directly into Woody Lake via a well defined channel. Once Woody Lake fills to an AHD depth of 4.3 meters it flows into Lake Windabout. At an AHD of 4.5 meters, Lake Windabout will overflow a natural high point down through culverts under the Esperance Coolgardie Highway (4.05 m AHD) into Lake Warden (which is in the western wetland suite). Once Lake Wheatfield fills to an AHD depth of 4.8 meters it will outflow over a natural high point to the east through culverts under Fisheries Road (4.26m AHD) down to the Bandy Creek Weir.

The western suite includes Pink Lake and Lake Warden. Pink Lake has no inflow creeks from the surrounding catchment and no surface water connectivity with Lake Warden. Monjimup, Buckenerup and Melijinup Creeks flow directly into Lake Warden and contribute about 5 per cent of the total surface flows that enter the entire LWWS. Lake Warden receives inflows from Lake Windabout when the depth of the latter exceeds than 4.5 meters AHD but the direction of water movement can reverse when depth in the whole Warden to Wheatfield system exceeds 4.8 metres and Wheatfield overflows to the east.

A major threatening process in the Lake Warden system is the increased volumes of water delivered to the wetlands by a number of creek systems (and lesser groundwater inputs) following extensive land clearing in the catchment. Increased lake depth has resulted in extensive death of fringing vegetation and greatly reduced shorebird habitat (DEC 2009a; unpublished Draft Recovery Plan for the Warden Recovery Catchment; Robertson et al. 2005). To ameliorate this problem for the central suite of wetlands a pipeline was installed to drain excess water from Lake Wheatfield into Bandy Creek. The 2009/10 waterbird and invertebrate surveys are the first since the pipeline began operating in May 2009. At the time of the October 2009 invertebrate sampling and the November 2009 waterbird surveys, depth at Lake Wheatfield was about 1.6 metres (Figure 1), which is not much lower than the average for these months in the last decade $(1.7 \pm 0.23 \text{ m}, \text{ calculated from } 2001 \text{ to } 2008 \text{ data})$. However, in February 2010 Lake Wheatfield had fallen to 0.8 metres, which is the lowest depth for this lake since February 2004. It should be noted, however, that summer rainfall was particularly low (38.5 mm) in $2009/10^1$ and this may have contributed to low water depth at Wheatfield. Summer rainfall was also low in 2004/5 (19.6 mm) and that summer saw lake depth fall to about the same as February 2010 (Figure 1).

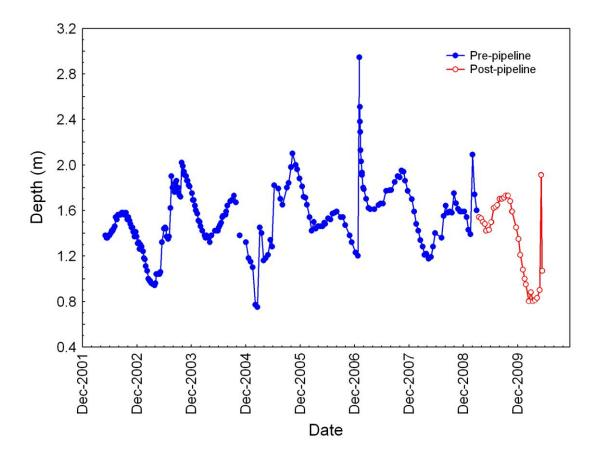


Figure 1. Depth of Lake Wheatfield measured from the depth gauge from May 2002 to May 2010.

¹ December to February rainfall measured at the Bureau of Meteorology weather station 009789.

Gore system wetlands

Lake Gore is a large (740 ha) semi-permanent lake fed primarily by flow down the Dalyup River which enters the lake on its eastern side. Several intermittently inundated lagoons are connected to the Dalyup River near the inlet and elongate interdunal wetlands lie parallel to the eastern shore of Lake Gore. Some flow also reaches Lake Gore from the Coobidge Creek catchment via smaller basins such as Carbul and Kubitch Lakes and associated flats to the west. Overflow from the Gore and the Coobidge wetlands flows into a large complex of seasonally inundated flats, lagoons and channels (the "Kubitch to Quallilup flow-through") and some eventually flows into Quallilup Lake. In exceptionally wet years this system can also feed westwards into Barker inlet 12 km to the west. Land clearing in the Dalyup and Coobidge catchments has resulted in increased volumes of water reaching the Gore system wetlands, resulting in death of fringing vegetation. For further information see DEC (2009b).

Climate in 2009-2010

Figure 2 shows rainfall during the southern Australian 2009 wet season, illustrating average to below average rainfall across most of Australia including the south-west. Most of northern Australia had below average rainfall during this time. During the 2009/10 summer (Figure 3), almost the whole of Western Australia had average to below average rainfall, whereas much of central and inland eastern had above average rainfall.

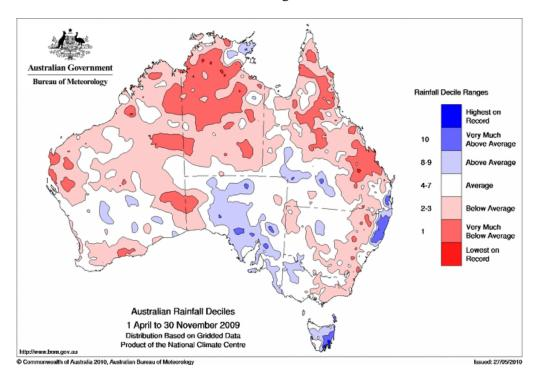


Figure 2. Rainfall deciles for the southern wet season (1 April to 30 November 2009).

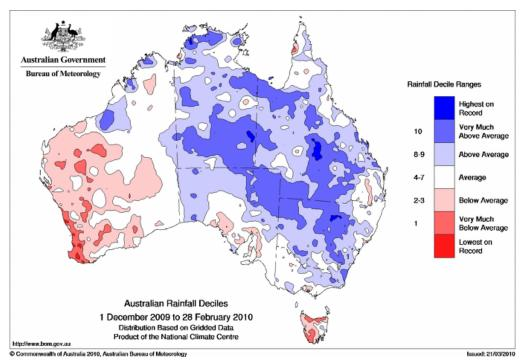


Figure 3. Summer rainfall (1 December 2009 to 28 February 2008).

METHODS

Waterbird surveys

Two waterbird surveys were undertaken, in November 2009 and February 2010. Ground counts (on foot or by boat) were made at 54 and 51 separate wetland areas in November 2009 and February 2010 respectively, within 19 wetland suites (Appendices 1 and 2). Only the Merrivale wetlands north of the Ewans-Station Lake suite were not surveyed during 2009/10. In February 2010, 33 wetlands were dry. Of these, 26 were visited on foot to determine presence of waterbirds and the other 7 (Six Mile Hill Suite plus Pink Lake) were seen to be dry from the air and not visited. Of the 26 dry wetlands that were visited, only Station Lake had any waterbirds. Most of the satellite wetlands around Lake Gore (and included in the count for Lake Gore in November 2009) were dry in February 2010. All counts were undertaken by David Cale and Adrian Pinder, assisted by John Lizamore, Kimberley Oswald and Laurent Marsol.

November 2009 ground counts

The Neridup and Bandy Creek suites, plus Ewans Lake, Mullet Lake and the Gun Club wetland were surveyed on November 19th. The Wheatfield to Windabout lake system was surveyed by boat with two observers (contributing to a single count) on November 20th, with most of the small satellite wetlands visited on foot from the main wetland during the boat survey. A few satellite lakes in this chain, plus Station Lake and the North Windabout and North Wheatfield Suites were surveyed on foot by a separate single observer on the same day (mostly) or the following day (one of the Woody Suite wetlands). Lake Warden and the eastern part of the Burkenup Complex were surveyed by boat with two observers (contributing to a single count) on the November 21st, with three satellite wetlands surveyed

on foot during the boat survey. The Six Mile Hill Suite was also surveyed on foot by one observer on November 21st and Pink Lake was partly surveyed (from 4 vantage points on the shore) by two observers on the same day. The Lake Gore system was surveyed by two teams of two observers, each team contributing to one count (team 1 surveying the Lake Gore Suite plus Kubitch, Gidong and Carbul lakes and team 2 surveying Lake Quallilup and the Kubitch-Quallilup flow-through system).

November 2009 aerial counts

The aerial survey in November was treated as a training exercise by the novice counters (AP and DC). This, together with windy conditions (30 knot winds) and technical problems with tape recorders meant that the data are of low value and are not presented. All of the species recorded from the air were also seen on the ground.

February 2009 ground counts

All of the Neridup and most of the Bandy Creek suite wetlands were dry. The single inundated Bandy Creek wetland and Ewans Lake were counted on February 22nd. Mullet Lake was partially counted on the 22nd but dusk prevented a full count. This wetland was fully surveyed on the 23rd February, with a re-survey of Ewans Lake immediately afterwards because of the possibility of overnight bird movements between the two wetlands. Station Lake was also surveyed on foot on the 23rd February. On the same day, the Wheatfield to Windabout system was surveyed by boat with two observers (contributing to a single count) on February 23rd, with the satellite wetlands visited on foot by the same observers. Lake Warden and the eastern part of the Burkenup Complex were surveyed by boat with two observers (contributing to a single count) on February 24th, with four satellite wetlands surveyed on foot. The North Windabout Suite was also surveyed on foot on the 24th and the Six Mile wetlands were dry (as seen from the air). The Lake Gore system was surveyed on February 25th by two teams of two observers, each team contributing to one count (team 1 surveying the Lake Gore Suite plus Kubitch and Carbul lakes and team 2 surveying Lake Ouallilup and the Kubitch-Quallilup flow-through system). Lake Gore was too shallow to survey by boat so it was counted by two observers (contributing to a single count) by walking around parts of the lake and spotting from additional vantage points (Figure 4). This involved walking around the south-eastern (south of the Dalyup River inlet) and southern shores of the lake, parts of the western shore and spotting from the north of the lake (near the corner of McCalls Road). Little bird movement was observed during the survey so double-counting was not considered a problem. The Kubitch-Quallilup flow-through was surveyed by boat as much as possible but the upper channel was surveyed on foot after conditions became too shallow for boating.



Figure 4. Aerial photograph of Lake Gore showing area of shoreline from which the waterbird ground survey was undertaken.

February 2010 aerial counts

An aerial survey of the entire Warden and Gore systems (excluding the Neridup and Bandy Creek wetlands because they were dry) was undertaken on February 24th. Conditions were very still. A Cessna 206 aircraft was used (piloted by Lindsay Joyce of Albany Air Charter), flying at up to 80 knots. One hour and 45 minutes were spent counting over the two systems. The largest wetlands (Warden, Pink, Gore and Quallilup) were counted by circling the wetland (usually twice) in both clockwise and counter-clockwise directions on the lake side of the shore-line. Additional transects were then flown across these large wetlands to ensure waterbirds in the lake centres were counted. Two anti-clockwise circuits and one clock-wise circuit were flown at Lake Gore. Suites of smaller wetlands were counted by flying 1 to 5 transects, usually repeated to pick up additional species or confirm counts.

Invertebrate sampling locations

The sites sampled in 2009 (Table 1) match those sampled in 2006 and 2007 by the Centre for Excellence in Natural Resource Management (CENRM) (Cook *et al.* 2007, Cook and Farrell 2008) except for the following:

Lake Wheatfield. This wetland was sampled at the two sites (SPM005A and SPM005B) usually sampled for the State Salinity Strategy wetland monitoring program (see Cale *et al.* 2004). One of these sites (SPM005A) is in the same location as the CENRM site Whe_1. The CENRM sites Whe_2 (lake centre) and Whe_3 (in the Wheatfield to Woody flow-through channel) were not sampled, although SPM005B is on the western shore only about 150 metres from Whe_3.

Woody Lake. This is an addition to the sampling program, with 2 sites (Woo_1 and Woo_2). Site 1 was just south of the Wheatfield to Woody Channel on the south-eastern shore and site 2 was on the north-eastern shore.

This is an addition to the sampling program, with 2 sites (Win_1 and Win_2). Site 1 was near the boat ramp in the south-east bay. Site 2 was in the next bay to the north (i.e. the easternmost of the two northern bays).

Lake Warden. The site in the middle of the lake (War_3) was not sampled.

Wetland Name	Sompling site	Northing	Facting	Sampled in		
wettand Ivalle	Sampling site	Northing	Easting	2006	2007	2009
Ewans Lake	Ewa_1	6259419	0404098	•	•	•
	Ewa_2	6259358	404224	•	•	•
Station Lake	Sta_1	6259170	0402547	•	•	•
	Sta_2	6259112	0402504	•	•	•
Lake Wheatfield	Whe_1 (=SPM005A)	6258941	400862	•	•	•
	Whe_2	-	-	•	•	
	Whe_3	-	-	•	•	
	SPM005B (near Whe_3)	6258598	0400376			•
Lake Warden	War_1	6257459	0396950	•	•	•
	War_2	6257549	396860	•	•	•
	War_3	-	-	•	•	
Woody Lake	Woo_1	6257878	0399842			•
	Woo_2	6758201	0399624			•
Windabout Complex	Win_1	6257962	0398493			•
	Win_2	6258392	0398460			•

Table 1. Wetland locations sampled for invertebrates 2006 to 2009.

Water chemistry

At each location sampled for invertebrates, pH, temperature and electrical conductivity were measured in-situ using a calibrated meter (WTW multi 340i). Water samples were taken for the determination of nutrients (total nitrogen, total dissolved nitrogen, total phosphorus, total dissolved phosphorus), turbidity and total dissolved solids. Chlorophyll 'a', 'b', 'c' and phaeophytin 'a' were measured from phytoplankton retained on glass-fibre paper after filtering at least 500 ml of water. Notes were also made on sediment composition and cover of emergent and submerged macrophytes and benthic detritus.

Invertebrate sampling methods

Two invertebrate samples were collected at each sampling location: one 'benthic' sample collected using a 250 μ m mesh net to sample all habitats within wadeable depth (e.g. open water, sediments, detritus, submerged vegetation and streambed of flowing areas, where present), and one 'plankton' sample collected using a 50 μ m mesh net to sample the water column and submerged vegetation in the same area as the first sample. Each sample involved sweeping for a total of 50 m (not usually contiguous). The benthic sample was preserved in 100% ethanol and the plankton sample in 4% buffered formalin.

Invertebrate sample processing

Each benthic sample was passed through a stack of 3 sieves with mesh sizes of 2.0 mm, 0.5 mm and 0.25 mm. Each plankton sample was passed through a stack of 3 sieves with mesh

sizes of 2 mm, 0.09 mm and 0.053 mm. The contents of each sieve were sorted and counted separately in water using a stereo dissecting microscope at a magnification of up to 184x. The entire contents of each sieve were examined and representative specimens of all observed species removed. For the less abundant animals (fewer than ~ 100 animals) all animals were counted (and generally most were removed). For abundant animals, each sieve fraction was subsampled with a sample-splitting jug which divided the sample into consecutive halves and all individuals from within a sub-sample were counted. Sub-sampling fractions were normally 1/4 to $1/16^{th}$, though extremely abundant rotifers were sub-sampled at fractions of up to $1/256^{th}$ (e.g. the >30000 *Hexarthra* in the Lake Warden plankton samples). The contents of each sieve size were subsampled separately and to different degrees as required. Chironomid and copepod abundance at the species level was estimated by multiplying total abundance by the proportional representation of species amongst the individuals removed from the sample (i.e. species were not counted separately during sorting).

Estimation of invertebrate biomass

To enable comparison of biomass estimates with those presented in Cook *et al.* (2007) and Cook and Farrell (2008), we have used the same estimates of invertebrate dry weights, except that we had to weigh our own palaemonid prawns since these were not collected in 2006 or 2007. These weights, presented in Table 2, are based on dry weight measurements for larger invertebrates and length-weight relationships for smaller taxa: see Cook and Farrell (2008) for methods. All specimens within a group (e.g. all beetles or all cladocerans) are assumed to weigh the same, so biomass values should be seen only as very rough estimates. Total biomass per sample (benthic and plankton combined) was divided by the length of sweep netting. For the latter, one benthic sample (coarse mesh net) and one plankton sample (fine mesh net) were together counted as 50 metres of sampling, so two sites sampled at a wetland is 100 m of sampling. Note that the y-axes of biomass graphs in Cook *et al.* (2007) and Cook and Farrell (2008) are biomass per metre of sampling, not biomass per m² of lake bed and that the value for Wheatfield in 2006 is wrong (it should be 2/3rds of this value as it was divided by 2 samples not 3).

Invertebrate group	Individual dry
	weight (g)
Rotifers	0.00000325
Copepods, Oribatid mites, Cladocerans and Collembolans	0.000104
Mytilocypris ostracods	0.00133
Other ostracods	0.000443
Palaemonetes prawn	0.0261
Gastropods	0.01016
Bivalves	0.00607
Isopods	0.01157
Amphipods	0.001043
Beetles	0.00532
Diptera, Lepidopterans, Annelids and Nematodes	0.000539
Hemipterans	0.00532
Trichopterans	0.035547
Odonates	0.00702

Table 2. Dry weights of individual specimens of invertebrates.

Micro versus macro-invertebrates

Micro-invertebrates are defined as rotifers, protozoans, ostracods, copepods and cladocerans. Macro-invertebrates are all other taxa.

Invertebrate identifications

Invertebrates were identified using published keys where available or by comparison with specimens from previous projects whose identity has been confirmed by relevant taxonomic experts. Chironomids were cleared and mounted in euparyl, representative copepods and ostracods were dissected and mounted in CMCP or polyvinyl lactophenol. Rotifers were either mounted in Kaiser's glycerin jelly (loricate taxa) or were dissolved in 10% sodium hypochlorite for examination of the trophi (non-loricate taxa). Oligochaetes were examined in glycerol or were stained in Grenacher's Borax Carmine and mounted in Permount. Harpacticoids were mostly not identified but will be in due course.

RESULTS AND DISCUSSION

Water chemistry

Water chemistry data for October 2009 are presented in Table 3 and

Table 4. All wetlands were saline, but salinity varied greatly between wetlands. Lake Warden had the highest salinity (61 g/L, 8140 mS/m) and the Woody to Wheatfield main waterbodies were the lowest (7.1 to 9.4 g/L, 1100 to 1800 mS/m). Ewans Lake and Station Lake had intermediate salinities (15 and 17 g/L, 2400 and 2750 mS/m, respectively). These EC measurements closely match those taken by the DEC Esperance office. Since the latter is the most consistent measure of salinity across the period in question the DEC Esperance measurements are used when comparing invertebrate data across years. In October 2009 conductivity in all wetlands was higher than in October 2007 but lower than in October 2006.

All wetlands were alkaline (8.4 to 9.4), as in 2006 and 2007 (8.3 to 8.6 and 8 to 9.3 respectively). Turbidity was generally very low, albeit higher in Wheatfield (30 NTU) and were generally lower than those measured in 2006 and 2007. However, the laboratory measured turbidity in 2009 is not directly comparable to the field measured turbidity in 2006 and 2007 because of the time between sample collection and analysis.

Total phosphorus (TP) concentrations were at or below detectable limits (10 µg/L), except at Windabout where TP was 160 µg/L. The latter is 2.5 times the interim trigger values suggested for south-western Australian wetlands in ANZECC/ARMCANZ (2000) and comparatively high for these wetlands. Total phosphorus values have been measured at Station Lake, Lake Wheatfield and Lake Warden since 1991 by Lane (2008), as reported in DEC (2009a). For Station Lake TP has varied between <10 and 50 µg/L, for Wheatfield the range is <10 to 240 µg/L and for Lake Warden the range is 10 to 140 µg/L. Total filterable (= soluble) P in Windabout was 40 to 50 µg/L which is much higher than the interim trigger value of 30 µg/L. Total nitrogen concentrations were mostly < 2000 µg/L and well within the ranges of values recorded for Warden wetlands since 1995 by Lane *et al.* (2008) e.g. ~500 to 4500 µg/L in Station Lake and ~500 to 3400 µg/L for Wheatfield. Lake Warden had much higher TN concentrations than the other wetlands but these were also within the ranges recorded for this lake in the past (3000 to 8200 µg/L). Nitrogen concentrations are frequently

elevated in highly saline lakes in south-western Australia (Pinder *et al.* 2004). Chlorophyll concentrations (indicative of phytoplankton growth) were generally at or below detectable limits but high at Windabout (19 μ g/L) and moderately high in Wheatfield (11 μ g/L). At Wheatfield Lake site 1 there was a bloom of algae secreting a gelatinous substance which made the water quite viscous. Nutrient and chlorophyll concentrations were not measured in 2006 and 2007.

SiteCode	Site name	Date	Subsite	Water Temperature	Field Conductivity	Field Conductivity (DEC Esperance) for nearest date	Field Salinity	TDS	рН
				°C	(mS/m)	(mS/m)	g/L	g/L	
WRP003	Ewans	26/10/2009	Ewa_1	20.5	2390	2210	14.4	15	8.9
	Lake	20,10,2000	Ewa_2	20.2	2410	2210	14.6	-	8.8
WRP005	Station	26/10/2009	Sta_1	17.7	2750	2650	-	17	8.9
	Lake	20,10,2000	Sta_2	18.4	2750	2000	-	-	8.8
WRP009	Woody	27/10/2009	Woo_1	21.9	1178	1137	6.8	7.1	9.2
	Lake	21/10/2000	Woo_2	19.8	1179	1101	6.7	-	9.1
WRP007	Wheatfield	27/10/2009	Whe_1	20.4	1261	1215	7.3	7.9	9.4
	moduloid	21710/2000	Whe_2	19.8	1251	1210	7.2		9
WRP010	Windabout	27/10/2009	Win_1	22.8	1565	1509	9.2	9.4	8.9
		2	Win_2	21.4	1602		9.4	-	8.9
WRP013	Lake	26/10/2009	War_1	21.1	8140	7750	-	61	8.4
	Warden		War_2	21.1	8140		-	-	8.5

SiteCode	Site name	Date	Turbidity	Nitrate	Total N	Total soluble N	Total P	Total soluble P	Total chlorophyll
			NTU	µg/L	µg/L	µg/L	µg/L	µg/L	µg/L
WRP003	Ewans	26/10/2009	<0.5	<10	1200	1200	<10	10	<1
	Lake	20,10,2000	-	<10	-	830	-	10	1
WRP005	WRP005 Station Lake	26/10/2009	<0.5	10	1800	830	<10	10	<1
		20/10/2003	-	<10	-	640	-	10	<1
WRP009	WRR000 Woody	/ 27/10/2009	1.1	40	1600	1600	<10	10	<1
Lake	Lake		-	50	-	1100	-	10	<1
WRP007	07 Wheatfield 2	27/10/2009	30		-	1300	-	<10	<1
		21/10/2000			-	1400	-	10	11
WRP010 Windabout	Vindabout 27/10/2009	2	10	6700	1800	160	40	<1	
	Windabout	2.,	-	10	-	1200	-	50	19
WRP013	Lake	26/10/2009	<0.5	10	6200	5000	<10	<10	7
	Warden	20,10/2000	-	<10	-	5200	-	10	7

Waterbirds

Appendix 3 contains all of the ground count data for all individual wetlands for the 2009/10 surveys. Aerial data are not included as the aerial counts were made per suite rather than per

wetland. Appendix 4 contains all of the waterbird survey data (aerial and ground) between October 2006 and February 2010 for each suite.

2009 survey data

November 2009.

In the Lake Warden and Lake Gore systems, totals of 9809 individuals of 45 species and 7906 individuals of 32 species were recorded respectively during ground counts in November 2009. Although this is based on ground counts only, and may therefore be an overestimate due to bird movements between wetlands, all of the main central wetlands (Wheatfield to Windabout) plus Station Lake were counted on one day, as were the Neridup, Bandy Creek, Ewans and Mullet wetlands and the entire Gore/Quallilup wetlands. The survey included the first records of Marsh Sandpipers (from Lake Warden) and Grey Plovers (from a Bandy Creek wetland and Lake Mullet) in the 2006-2010 monitoring program. Jaensch *et al.* (1988) reported six records of Marsh Sandpipers in the Warden system during summer and autumn between 1982 and 1986 and Grey Plovers twice in Mullet Lake in summer 1983. Sacred Kingfishers were not listed as waterbirds in other recent surveys even when observed, but 2009/10 records are listed in Appendices 3 and 4.

In the Warden system, highest counts were on Mullet Lake (2732, mostly Australian Shelducks and Pacific Black Ducks), Station Lake (1934, mostly Black Swans, Banded Stilts and Australian Shelducks), the Windabout Suite (1134, mostly Shelducks, Grey Teals and Whiskered Terns) and the Wheatfield Suite (987, mostly Shelducks, Eurasian Coots and Black Swans).

The most abundant non-waders in the Warden system were Shelducks (2755), Grey Teals (1262), Pacific Black Ducks (1354) and Black Swans (1430). Other relatively abundant species were Hoary-headed Grebes (423), Eurasian Coots (410), Chestnut Teals (243) and Pink-eared Ducks (253). Most of the 930 waders were Banded Stilts (440) and Red-necked Avocets (200), but Common Greenshanks (103) and Red-necked Stints (69) were also common.

In the Gore system, Lake Gore (including the lower Dalyup River and associated wetlands) and the Kubitch to Quallilup flow-through had similar numbers of birds (4002 and 3577 respectively). Quallilup Lake had far fewer birds (332). Kubitch Lake was notable for the presence of 207 Hooded Plovers, which is by far the highest count of this species for the present monitoring program. The most abundant non-waders in the Gore system were Australian Shelducks (4649), Hoary-headed Grebes (664), Little Black Cormorants (492) and Black Swans (254). Of the waders, Banded Stilts were most abundant (550), but Red-necked Avocets (215) and Hooded Plovers (213) were also numerous.

February 2010

February 2010 counts for the Warden system totalled 4778 individuals of 26 species from the air and 6396 individuals of 45 species from the ground. The 427 Red-necked Stints (mostly at North-Windabout and Mullet Lake) were not seen from the air and ground counts were also higher for Common Greenshanks, Red-necked Avocets, Black-fronted Dotterels and Red-capped Dotterels, with the aerial count of 169 unidentified waders only partially accounting for these. Counts of some duck species were also higher on the ground, particularly Shelducks, Chestnut Teals (counted with Grey Teals from the air) and Pink-eared Ducks. Other significant differences between aerial and ground counts in the Warden system were greater numbers of Yellow-billed Spoonbills and White-faced Herons on the ground and more terns and grebes seen from the air (the latter the reverse of the usual bias towards fewer grebes seen from the air). If it is assumed that grebes, musk ducks and waders were more accurately counted on the ground and that other species were more accurately counted from

the air, then the total count for the Warden system would be 5396 individuals, though this would exclude some of the rarer species seen only from the ground. The total species richness for the Warden wetlands in February was 45, which is the same as for November 2009.

The records of Pectoral Sandpipers (from Windabout Lake, but also in Quallilup in the Gore system) in February 2010 are tentative: they may have been mis-identified Sharp-tailed Sandpipers. Jaensch *et al.* (1988) recorded Pectoral Sandpipers twice in autumn 1985 at Lake Warden so their presence in 2010 is not unreasonable, but they are difficult to tell apart and Sharp-tailed Sandpipers are the more common species. Also, the Godwits (from Mullet and Ewans lakes in February 2010) were only seen from a distance and not in flight. There is a chance these were Black-tailed Godwits, although both species were recorded by Jaensch *et al.* (1988).

In the Warden system, highest February total counts were on Lake Warden (1690 from the air, 1773 on the ground, mostly Musk Ducks, Black Swans, Hoary-headed Grebes and Rednecked Avocets). Other high counts were at Windabout Lake (1000 from the air, 1474 on the ground, mostly Black Swans, Grey and Chestnut Teals and Australian Pelicans) and at Ewans Lake (503 from the air, 808 on the ground, mostly Grey Teals).

The most abundant non-waders in the Warden system were Grey Teals (about 1000), Black Swans (about 930), Musk Ducks (about 400), Hoary-headed Grebes (at least 400), Pelicans (about 200) and Coot (200-300). Other relatively abundant species were White-faced Heron, Pink-eared Ducks and Australian Shelducks. Of the waders, Banded Stilts (200), Red-necked Avocets (300) and Red-necked Stints (427) were most abundant, but there were also reasonably high numbers of Common Greenshanks, Black-winged Stilts, Black-fronted Dotterels and Red-capped Plovers. A significant result is the 10 species of waders present in the Wheatfield to Windabout complex, with 8 of these occurring in Lake Wheatfield alone.

In the Lake Gore system, February counts totalled 3125 individuals of 18 species from the air and 8751 individuals of 29 species from the ground. Counts of some species were similar from the air and ground (346 versus 332 Black Swans, 1269 versus 1377 Shelducks and 95 versus 109 Great Egrets) but for most species ground counts were higher. For some diving species that are difficult to count from the air, the greater ground counts are not unusual (1511 versus 146 Hoary-headed Grebes and 130 versus 1 Musk Ducks). The largest differences were for Banded Stilts and Red-necked Avocets on Lake Gore (just over 1000 of each from the ground versus 423 Banded Stilts and no Red-necked Avocets from the air, although some of the birds identified as stilts were probably avocets) and Little Black Cormorants and Grey Teals from the Kubitch-Quallilup flow-through (947 cormorants on the ground versus 250 from the air and 609 Grey Teals on the ground versus 10 from the air).

Some additional birds may have moved onto Lake Gore during the two days between the aerial count and the ground count, but bird behaviour may also be part of the explanation of higher ground counts. The water level in Lake Gore was too low to survey the lake by boat, so surveys were done by walking around segments of the wetland and then spotting from additional access points. Care was taken to take account of waterbird movements during the survey and little movement seemed to be occurring, but it is possible that some double counting occurred. Also, during the ground count, the stilts and avocets were highly scattered over large areas of the wetland and were feeding in water up to about the birds' breasts, with just the upper body and heads visible. This made counting difficult from the ground and if the birds were behaving similarly during the aerial count we might not have seen many of them from the air, especially if the place was not close enough to make them take flight.

The Little Black Cormorants in the flow-through were mostly roosting and even the boat did not cause many to take to the wing. Most would not therefore have been seen from the air. Presumably the Grey Teals were also largely hidden within the dense stands of dead trees rather than out in the open or flying. There was probably some movement of Little Black Cormorants between the aerial and ground counts, with 199 seen on Lake Gore from the air but only 10 from the ground, whereas at Quallilup none were seen from the air but 172 were seen during the ground count two days later. The flow-through system is also very complex and difficult to survey in its entirety from the air, so particular sections can be missed.

Overall, the ground count of 8751 birds is likely to have been more accurate than the aerial count in the Lake Gore/Quallilup system for the reasons noted above – there were certainly many more than 3000 birds present in this system.

Patterns in waterbird diversity and abundance 2006-2010

Lake Warden system

The number of waterbird species using the Warden system during surveys has remained remarkably constant since October 2007, varying by only two species (43 to 45) between surveys over this time (Figure 5). Richness was lower in October 2006 when only 35 species were recorded, with lower richness of most groups, but especially waders. Also, kingfishers were included in counts of waterbirds in previous surveys.

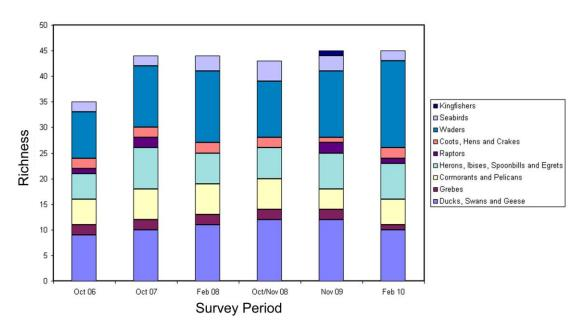


Figure 5. Species richness by major waterbird group between October 2006 and February 2010. Richness combined from aerial and ground counts.

In total, 61 waterbird species have been recorded from the Warden system across the six surveys since October 2006. Figure 6 shows how frequently these species have been recorded, e.g. 15% of species (yellow segment) have been recorded during only two of the surveys. About half of the species (51%) have been recorded during five or six of the surveys, with the rest fairly evenly divided among those recorded during 1, 2, 3 or 4 surveys.

Wetlands in the Mullet Lake and Lake Warden nature reserves were surveyed in the 1980s as part of a study of waterbird usage in south-west nature reserves, summarised in Jaensch *et al.* (1988). The seven largest Warden system wetlands (excluding Pink Lake) were surveyed over seven years: Ewans, Station, Mullet, Woody, Wheatfield, Windabout and Warden. During those surveys, ten species were counted that haven't been seen in the Warden system during

the more recent surveys. These are Pacific Herons, White-winged Black Terns, Fairy Terns, Clamorous Reed Warblers, Black-tailed Godwits², Broad-billed Sandpipers, Long-toed Stints, Whimbrels, Terek Sandpipers and Red Knots. An additional four species (not seen during the 1980s surveys or during the current monitoring) have been seen at the Warden wetlands during other surveys (DEC 2009): Cattle Egrets, Purple Swamp Hens, Spotless Crakes and Sanderlings. These records bring the total waterbird species list for the Warden system to 76.

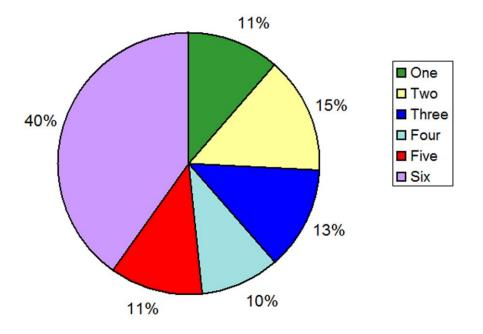


Figure 6. Frequency of occurrence of waterbird species in Warden wetlands. Colours indicate the number of surveys in which waterbirds have been recorded and the percentage values indicate the proportion of waterbirds.

Most of the additional shorebird species were only rarely encountered and in low numbers. The exception was the Red Knots which was recorded on 11 occasions at four wetlands (Warden, Station, Windabout and Ewans) and up to 60 individuals at a time (Jaensch et al. 1988), although this migratory species is generally uncommon in the south-west. Many of these extra species tend to be coastal shorebirds rather than inland species and the proximity of the Warden wetlands to the coast means they are occasionally seen around the lakes. It is possible that these shorebirds still use the Warden wetlands but have simply not been detected recently, though this seems unlikely for the Red Knots. The recent survey program has involved about 239 wetland surveys (6 surveys with an average of about 40 individual wetlands/survey), compared to 254 wetland surveys during the 1980s (12 wetlands counted an average of about 21 times each), so it might be expected that we would have detected these rarer species had they still been present in the system. However, our surveys have been restricted to one or two surveys a year and it may be that the more frequent surveys of the 1980s work (albeit at a smaller number of wetlands) were more likely to detect these very rare species. On the other hand, given the reduced area of exposed shores and extensive death of riparian vegetation, it may not be a coincidence that most of the 'missing' species are riparian species (Swamphens, Spotless Crakes and Clamorous Reed Warblers) or shorebirds.

² But Bar-tailed Godwits identified in February 2010 from Mullet and Ewans lakes may have been Black-tailed Godwits. Nonetheless, neither species have been recorded prior to February 2010 in the current monitoring program.

The number of ducks, geese and swan species at Lake Warden has varied between nine and twelve, with the least frequently observed being Blue-billed Ducks and Wood Ducks. Cape Barren Geese are usually restricted to the Golf Club Lawns at Windabout but were recorded at Pink Lake on one occasion. Swans are always present and other duck species have been recorded on all occasions or were absent only once. Abundance of all species varies greatly between surveys, with no single species consistently more abundant than the rest.

Hoary-headed Grebes are always present and Great Crested Grebes were absent only in February 2010. Abundance of the former has varied between just over 100 to about 600 whereas Great Crested Grebes have reached only 66 individuals (in February 2008). Usually four cormorant species are present, although Pied Cormorants were absent in October 2006, November 2009 and February 2010. Little Black Cormorants are always the most abundant (up to 400) but up to 163 Little Pied Cormorants have been observed during a single survey. Pelicans are also almost always present in low to moderate numbers (<200) in the Warden system but were absent in November 2009. Of the eight Herons, Ibises, Spoonbills and Egrets, most are always present, although Little Egrets are rarer and have been recorded only three times. Glossy Ibis are also usually absent or rare but 85 were present in October 2007. Straw-necked Ibis and/or Yellow-billed Spoonbills are usually the most abundant of this group, although only a single individual of the former was observed in February 2010. On that occasion a higher than normal number of White-faced Herons was observed (106).

The two wetland associated raptors present in the Warden system (White-bellied Sea Eagle and Swamp Harrier) have each been recorded in 50% of surveys. The White-bellied Sea Eagle has only been observed over the Wheatfield to Windabout suite, no doubt reflecting the presence of large fish in these now permanent lakes.

Eurasian Coots are always present. Black-tailed Native Hens and Spotted Crakes may be more prevalent than the data suggests, but their secretive nature means they are not always seen. They tend to be irruptive species, present in moderate numbers for a while then disappearing.

Wader species composition has been much more variable. The number of wader species has varied between 9 (October2006) and 17 (February 2010), with 21 recorded in total. The February 2010 count is three species higher than the next highest wader richness of 14 in February 2008. Only six waders have been recorded in all six surveys. These are Common Greenshanks, Common Sandpipers, Black-winged Stilts, Red-necked Avocets, Red-capped Plovers and Hooded Plovers). Of these, only the Common Sandpiper is an international migratory species. Other common species are Red-necked Stints (a migratory species), Banded Stilts and Masked Lapwings. Nine species have only been recorded once or twice: Bar-tailed Godwits, Marsh Sandpipers, Wood Sandpipers, Ruddy Turnstones, Pectoral Sandpipers (a vagrant)³, Curlew Sandpipers, Grey Plovers, Banded Lapwings and Greater Sand Plovers. Large numbers of the latter occur in north-western Australia but few travel much further south. The Ruddy Turnstones and Greater Sand Plovers are coastal shorebirds and generally rarer on inland wetlands. Most of these nine species were also uncommon and in low abundance during the 1980s surveys reported on by Jaensch et al. (1988), with the exception of the Curlew Sandpipers for which several counts of more than 50 individuals were made (maximum 230). Greater Sand Plovers were not recorded at all during those earlier counts.

The engineering intervention to reduce lake depths in the Wheatfield to Windabout system is partly aimed at creating more exposed beach and shallow wading zones for waders, so wader richness and abundance will be an indicator of the success of this intervention. Wheatfield,

³ Possibly mis-identified Sharp-tailed Sandpiper

Woody and Windabout lakes had 0 to 4 species of waders (excluding lapwings) per count between October 2006 and November 2009 and 0 to 8/count in the 1980s. In February 2010 10 species of waders were observed in this complex (or 9 if the Pectoral Sandpipers were actually Sharp-tailed Sandpipers), all of which occurred in the main lake bodies and some of which also occurred in satellite wetlands. Of these, 8 occurred in Lake Wheatfield, 4 occurred in Woody Lake (plus 1 in a satellite) and 5 occurred in Windabout Lake (plus 1 in a satellite).

Between 4 and 59 individual waders were recorded in these three central lakes (and their satellite wetlands) between October 2006 and November 2009 (average 20). These figures were calculated using the highest count from either aerial or ground survey at each wetland suite. The most abundant species were Black-fronted Dotterels (maximum 14 in February 2008) and Greenshanks (maximum 39 in February 2008). In February 2010 148 individual waders were counted from the three main waterbodies alone, the most abundant being Black-fronted Dotterels (40) and Greenshanks (62), but there were also 19 Black-winged Stilts and 11 Common Sandpipers. Greatest abundance was in Windabout Lake (67 individuals).

This increase in both richness and abundance in the Wheatfield to Windabout wetlands may be a response to the greater areas of exposed shoreline. The installed drainage system undoubtedly contributed to lower water depths in these central wetlands but it should be noted that the 2009/10 summer was the second driest (32.8 mm) in the last 10 years in Esperance⁴. This low rainfall may also have contributed to the lower water depths in these wetlands in February and to complete drying in many of the smaller wetlands in the region, such as the Bandy Creek and Neridup suites. Drying of these outlying lakes may have contributed to higher wader diversity and abundance in the Wheatfield to Windabout wetlands.

Surveys in coming years will determine whether the higher wader richness and abundance in February 2010 is a one-off result (perhaps related to rainfall) or reflects a change to lake ecology, as a result of reducing water levels, that has been the aim of management.

Abundance of waterbirds has varied greatly in the larger Lake Warden system in the current monitoring program, with counts varying from about 15000 in February 2008 to about 4000 (in November 2008) (Figure 7). Ducks and swans have always been numerically dominant, although at times there has been significant numbers of waders, particularly Banded Stilt in October 2007 and February 2008.

Interpreting waterbird abundance data is notoriously difficult due to local, regional and even national and international movement of individuals. As a general pattern, Australian resident waterbirds in the south-west tend to be dispersed across the region in winter as temporary waterbodies fill, then congregate on remaining permanent wetlands as others dry during summer. This pattern can be modified by longer distance continental migration to take advantage of large flood events in inland and northern Australia (such as in Lake Gregory, Lake Eyre and Fortescue Marsh). Counts in any one year are thus inadequate to provide a complete picture of usage patterns. For this reason, Bennelongia (2009) advocated that waterbirds in the Lake Warden and Gore systems should be monitored in blocks of at least three years so that they are likely to be counted under a range of climatic scenarios.

Between Oct/Nov 2007 and February 2008 waterbird numbers in the Warden system rose from about 11335 to 14473 (aerial counts), which seems to fit the pattern of waterbirds concentrating on more permanent wetlands in the south-west during summer. The south-west had below average winter and spring rainfall in 2007 and about average (i.e. low) summer rainfall in 2008. The increase in waterbird abundance was mostly in the numbers of ducks: especially Musk Ducks, Pacific Black Ducks and Grey Teals. However, the increase in these species was partially offset by significantly reduced numbers of Australian Shelducks and

⁴ December to February rainfall measured at the Bureau of Meteorology weather station 009789.

Hardheads suggesting movement out of the Warden system over summer, after the spring moult. These species that declined in numbers over summer do not seem to have simply moved to the Gore wetlands: there was also a significant decline in Shelduck numbers in the Gore system over the same period and Hardheads were not recorded in the Gore system during either season. Whiskered Terns seem to have left Warden wetlands completely over summer (130 were present in spring but none were seen in February).

There were less obvious changes in numbers of waders over the 07/08 summer, but most species occur in low numbers making changes difficult to assess. Some increase in wader numbers would be expected as additional migratory shorebirds arrive, as was observed for Red-necked Stints. Red-necked Avocets increased from tens to hundreds across the system and Black-fronted Dotterels were absent in Oct/Nov 2007 but present in February 2008.

The average to below average rainfall in most of Western Australia in winter/spring 2009 and summer 2009/10 (Figure 2 and Figure 3) led us to expect a similar increase in numbers of waterbirds using the Warden and Gore wetlands between November 2009 and February 2010. Instead, there was a decline in total waterbird abundance in the Warden wetlands over summer. Species with greatest declines were Black Swans, Shelducks and Pacific Black Ducks. The number of Shelducks also declined in the Gore wetlands (see below) but this was not the case for Pacific Black Ducks (which always have low abundance in the Gore system) and Black Swans. There were increases in some less abundant species over summer, including Pelicans and Musk Ducks, some migratory waders (Curlew Sandpipers, Red-capped Plovers) and the non-migratory Black-fronted Dotterels. As for 2007/8, Whiskered Terns were common in spring 2009 (160 on Windabout Lake) but absent in February 2010.

Bennelongia (2009) advocated that monitoring should be resumed for a similar period (of three years) if major anthropogenic change is expected and that "Useful information about trends in waterbird use of the Lakes Warden and Gore systems will not be possible until the second three years of monitoring is undertaken". For the Warden system, the 2009/10 monitoring should be seen as the start of a three year period of monitoring (i.e. comprehensive surveys in November and February) to assess whether the drainage scheme to reduce water levels in the Wheatfield to Windabout wetlands has affected waterbird diversity and abundance. For this reason we have not attempted a detailed comparison of the 2009/2010 data with the 2006 to 2008 data.

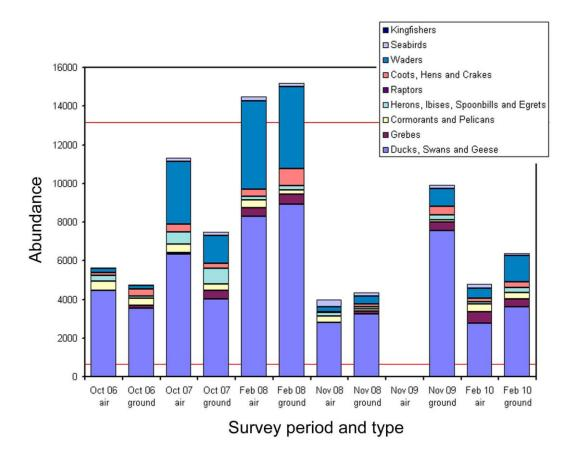


Figure 7. Waterbird abundance (aerial and ground counts) in the Warden system by major waterbird group between October 2006 and February 2010. Horizontal red lines are the 90% confidence limits from the 2006 to 2008 data.

Bennelongia (2009) calculated the 90% confidence interval for total spring aerial abundance for the 2006 to 2008 surveys at Lake Warden. This interval (692 to 13111: red lines on Figure 7) is the range within which total counts would be expected to lie assuming no change in the ecological character of the wetlands. Total abundance recorded in spring 2009 was well within this range: similar to the counts in Oct/Nov 2007 and higher than those for October 2006 and November 2008. However, the 90% confidence interval is very wide, reflecting the small number of surveys and high variability between years. It would thus be unwise to rely too heavily on this interval to judge whether there has been a change in total waterbird abundance.

Lake Gore system

Unlike the Warden system, the number of species recorded using the Lake Gore system has varied substantially (Figure 8). Aerial counts have recorded between 18 (February 2010) and 26 (February 2008) species. The low aerial richness in February 2010 was undoubtedly due, in part, to the inexperience of the counters. Ground counts in November 2009 and February 2010 revealed the presence of 32 and 29 species respectively; the higher richness values (compared to 2006 - 2008) being due to a wider range of waders seen on the ground.

The total number of waterbird species recorded at Lake Gore since October 2006 is 45, which is much lower than for the Warden wetlands. Only one of these species, the Pacific Gull, recorded in November 2009 and February 2010, has not been observed at the Lake Warden wetlands during the current monitoring program. This marine species is common on Esperance beaches and its absence from the Warden system reflects habitat preference.

An additional 13 species were recorded by Jaensch *et al.* (1988) from Lake Gore, of which nine were shorebirds. These were Australian Wood Ducks, Australasian Shovelers, Black-tailed Native Hens, Fairy Terns, Curlew Sandpipers, Red Knots, Great Knots, Sanderlings, Ruddy Turnstones, Greater Sand Plovers, Lesser Golden Plovers and Black-tailed Godwits. Interestingly, three of these shorebirds are the same as those also absent from Warden in recent years (Sanderlings, Red Knots and Black-tailed Godwits). The Department of Environment and Conservation (2009b) also list Pacific Herons from the Gore wetlands, bringing the total to 59 species. Most surveys in the current monitoring program have been aerial only, so some of these 14 additional species may have been present but not counted, especially the shorebirds.

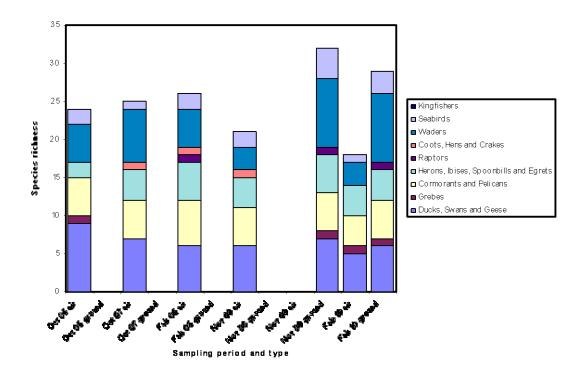


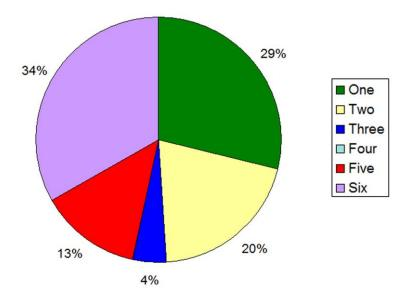
Figure 8. Species richness in the Gore system by major waterbird group between October 2006 and February 2010. Aerial and ground counts shown separately.

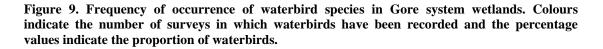
Forty-seven percent of species recorded in the Gore system were counted during all six surveys (Figure 9), which is close to the 51% of species recorded during all surveys in the Warden system. However, the proportion of species recorded during only 1 or 2 surveys in the Gore wetlands (49%) was twice that for the Warden system (26%), reflecting the greater variability in composition in the Gore wetlands.

Swans were always present in the Gore wetlands and the number of duck species ranged from 5 (on most occasions) to 8 in October 2006 (when only Freckled Ducks, Wood Ducks and Blue-billed Ducks were absent). Freckled Ducks and Wood Ducks have not been recorded during any of the surveys and Blue-billed Ducks, Australian Shovelers and Pink-eared Ducks were rarely seen and not abundant when present. Blue-billed Ducks and Wood Ducks have a general preference for low salinity waters so their absence is not surprising. These two species were each recorded only once in very low numbers during the 1980s surveys (Jaensch *et al.* 1988).

Grebes have rarely been observed in the Gore wetlands during the current monitoring program, despite apparently suitable habitat for Hoary-headed Grebes in the large open and saline Lake Gore. This observation is almost certainly an artefact of a lack of ground survey between October 2006 and November 2008. Hoary-headed Grebes are difficult to spot from the air because of their small size and habit of diving as the aircraft approaches. They were commonly recorded during the 1980s surveys, with up to 1000 counted during a single count and 346 were counted during the Salinity Action Plan survey in 1998 (Halse *et al.* 2004). In February 2010 146 Hoary-headed Grebes were seen from the air on Lake Gore whereas ten times this number were counted from the ground two days later. Three Great Crested Grebes were seen on Lake Gore in October 2006.

Pelicans were present on the Gore wetlands during all six surveys, as were Darters and most of the cormorants (the exception being Pied Cormorants seen only in February 2008 in the Kubitch-Quallilup flow-through). Normally four or five of the ciconiiformes (herons etc.) have been recorded per survey, except for October 2006 when only Australian White Ibis and White-faced Herons were seen. The latter is the only species in this group to have been counted on all occasions. The Little Egrets has not been recorded in the Gore wetlands during these surveys and the Nankeen Night Herons, Glossy Ibis and Straw-necked Ibis have only been recorded once each.





Swamp Harriers were only seen once (2 individuals in February 2008 over the Dalyup wetlands) and the White-bellied Sea Eagle twice (1 at Quallilup Lake in November 2009 and 1 over the flow-through in February 2010).

Of the 13 waders recorded since 2006, only Common Greenshanks and Red-necked Avocets have been seen on all occasions and half have only been seen only once or twice. However, the low number of records of most waders reflects a lack of ground counts prior to 2009.

In four of the six surveys total abundance on the Gore wetlands has been 8000 to 10000 birds. The spring and summer counts of 2007/8 were much higher at just over 14000 birds. These two high counts were very similar but the species contributing to this abundance differed

between seasons. In October 2007, ducks and swans made up 90% of abundance whereas in February 2010 ducks and swans made up only 48% of abundance and had much reduced actual abundance (Figure 10). Most of the remaining February 2010 abundance was made up by waders (35%), mostly Banded Stilt in the Kubitch-Quallulup flow-through. The numbers of ducks using the Gore wetlands declined by about 50% over summer in both 2007/8 and 2009/10. The decline was entirely in the numbers of Shelduck. In spring, large numbers of Shelducks congregate on Lake Gore and the Kubitch-Quallilup flow-through wetlands to moult and then, evidently, disperse to other wetlands, leaving reduced numbers in February. These birds seem to move away from the Esperance area since a similar pattern of decline over summer occurred in both of these years in the Warden wetlands. The numbers of some less numerous ducks did increase significantly over summer in 2007/8 and 2009/10: Chestnut Teals and Grey Teals in both years, Australasian Shovelers in 2007/8 and Musk Ducks in 2009/10. Numbers of some other non-waders also tended to increase over summer, especially Little Black Cormorants, which increased from 160 to 1488 between October and February 2007/8 (aerial counts) and from 272 to 1372 over the same months in 2009/10 (ground counts), with most of these observed in the flow-through system.

Banded Stilts increased in numbers significantly over summer in the Gore wetlands (50 to 3860 in 2007/8 and 423 to 1080 in 2009/10). Red-necked Avocets increased from 215 in November 2009 to 1061 in February 2010 (entirely in Lake Gore) but remained constant at around 500 birds in 2007/8.

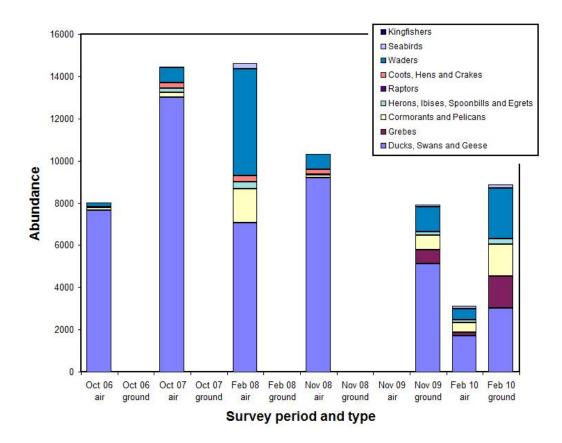


Figure 10. Waterbird abundance (aerial and ground counts) in the Gore system wetlands by major waterbird group between October 2006 and February 2010.

Waterbird species of note

Hooded Plover

Totals of 219 and 15 individuals were counted in November 2009 and February 2010 respectively across the Warden and Gore systems (Table 5). Only a few wetlands have had Hooded Plovers during the 2006-2010 monitoring, with multiple records for Station Lake, Pink Lake and the North Windabout Suite. Pink Lake may have had more Hooded Plover in November 2009 than was actually seen since it was only surveyed from a few spot points. This lake was dry and not surveyed by us in February 2010, although Birds Australia counted 17 individuals at this lake on 5 March 2010. Station Lake was also dry but had 11 Hooded Plovers in February 2010. During the 1980s surveys (Jaensch *et al.* 1988) Lake Warden and Station Lake were the sites at which Hooded Plovers were most frequently observed (with 539 birds present on Warden in April 1988). Ewans, Racecourse, Mullet and Windabout lakes had Hooded Plovers less frequently and usually in lower numbers. A count of 607 at Lake Warden was recorded in 1998 (DEC 2009a, K. Read pers. comm.⁵) and 60 were recorded on Station and Mullet lakes in February 2003 by Clarke and Lane (2003). High numbers of Hooded Plovers are unlikely to be present on Lake Warden while lake depths remain as high as they have been over the last decade (see Lane *et al.* 2009).

The record of 207 Hooded Plovers on Kubitch Lake in November 2009 represents a significant proportion of the total numbers counted in Western Australia during dedicated late summer Hooded Plover surveys by Birds Australia over the last decade (367 to 730). It is also one of the largest individual counts in recent years. The count certainly constitutes more than 1% (> 60 individuals) of the estimated total population of this species. The Lake Gore wetlands have supported up to 1600 Hooded Plovers in the past (DEC 2009a).

Survey	Wetland system	Wetland	Number
February 2010	Warden	Station Lake	11
		Lake Warden	4
November 2009	Warden	Station	1
		North Windabout	4
		Pink Lake	1
	Gore	Carbul Lake	6
		Kubitch Lake	207
November 2008	Warden	Pink Lake	4
February 2008	Warden	Pink Lake	8
October 2007	Warden	Pink Lake	6
October 2006	Warden	Station Lake	3
		North Windabout	2
		Burkenup Suite	2

Table 5. Records of Hooded Plovers in the Warden and Gore wetland systems during the 2006 to 2010 monitoring program.

Chestnut Teal

The numbers of Chestnut Teal on the Warden system wetlands were 243 and 329 in November 2009 and February 2010 respectively. In the Gore system counts were 36 and 430 for the same surveys. Other surveys since 2006 have counted between 121 and 873 Chestnut Teals in the Warden system and between 2 and 1001 in the Gore system. In the Warden

⁵ Ken Read, Esperance Bird Observers Group.

wetlands, Chestnut Teal occur most reliably and in greatest numbers on the main lakes in the Wheatfield to Windabout chain, plus Ewans Lake, but most of the larger wetlands have up to a few dozen Chestnut Teals on occasion. In the Gore system, highest numbers tend to be found on Lake Gore itself, with lesser numbers on the flow-through and very few on Quallilup Lake and the Dalyup wetlands.

In spring 2008 a National Waterbird Survey counted waterbirds at just over 4103 wetlands across Australia (including most of the wetlands considered to be important waterbird habitats) and another 837 were surveyed at the same time for other projects⁶. This survey counted almost 11000 Chestnut Teals, although this is certainly an underestimate of the continental populations, with south-west WA populations alone estimated at 5000 to 40000 in the 1988/9 to 1991/2 annual waterfowl counts (e.g. Halse *et al.* 1990, 1995). In any case counts in both the Warden and Gore wetlands occasionally represent at least 1% of the State, if not the Australian, populations.

Cape Barren Goose (south-western)

This subspecies is a casual visitor to areas along the coast between Bremer Bay and Cape Arid but primarily inhabits islands along the south coast, especially the Recherche Archipelago. In the Warden system it is usually observed on the southern edge of Windabout Lake on the Golf Course where counts have ranged from 1 to 43 individuals. Several were seen in this location but not counted in November 2009 and 6 were present in February 2010. Two geese were seen at Pink Lake in February 2008 but none have been seen in the Gore system.

Pink-eared Ducks

A larger than average number of Pink-eared Ducks were counted on the Warden wetlands in 2009/10, with about the same number present in November 2009 (253, mostly on Station, Wheatfield and Windabout) as in February 2010 (264, mostly on Wheatfield, Woody and Windabout). Counts of this species in Warden wetlands have ranged from 0 to 130 between 2006 and 2008, although 290 were counted at Warden wetlands by Clarke and Lane (2003). During surveys in the 1980s a maximum of 12 Pink-eared Ducks were recorded in the Warden wetlands (Jaensch *et al.* 1988). Pink-eared Ducks have rarely been observed on the Gore wetlands: 10 were counted in the flow-through system in October 2006 and up to 60 were observed at a time in the 1980s.

Spotless Crake

Bennelongia (2008b) highlighted the occurrence of six Spotless Crakes at Wheatfield Lake and two at Windabout in February 2008, noting that this species didn't appear to have been observed previously at Wheatfield. A survey for the State Salinity Strategy in April of the same year recorded two individuals in April 2008 (DEC unpublished data) and four were counted at Windabout Lake in February 2008. None were recorded in the Warden system during the 1980s surveys and none have been recorded in the Gore wetlands.

Curlew Sandpipers

This species has been recorded in both of the summer counts in the Warden wetlands (February 2008 and February 2010). In February 2008 210 were recorded on Station Lake while in February 2010 3 were recorded on Mullet Lake and about 25 were recorded on the North Windabout wetlands. The global population is estimated to be around 180000, which is a decline from previous counts of 250000 (Bamford *et al.* 2008) and counts in Victoria, South Australia, Tasmania and Western Australia have all declined over the last 20 years (Gosbell and Clemens 2006 and the website below⁷. During the (Jaensch *et al.* (1988) Curlew

⁶ http://www.wetrivers.unsw.edu.au/docs/rp_nws_home.html

⁷(http://www.environment.gov.au/cgibin/sprat/public/publicspecies.pl?taxon_id=856#population_infor mation)

Sandpipers were commonly observed and sometimes in high numbers on Lake Warden (up to 220) and Station Lake (up to 230) and less commonly on some other wetlands (especially Ewans and Mullet lakes. This species was also frequently encountered at Lake Gore, including one record of 600 individuals in October 1983.

Invertebrate communities

Species richness in 2009

A total of 86 species of aquatic invertebrate were recorded in October 2009 from the six wetlands studied. Reducing the dataset to be comparable with the 2006 and 2007 data (i.e. excluding Woody and Windabout, using comparable taxonomic resolution and including only the $< 250 \ \mu m$ fraction from the plankton sample) the total richness for 2009 is 54 species. This compares to 44 species in 2006 and 41 in 2007.

The total species list for the six wetlands as a result of all three years sampling is now 92. Species recorded in 2006 and 2007 but not in 2009 are the beetles *Antiporus gilberti*, springtails (Hypogasturidae), velvet water bugs (Hebridae, genus *Hebrus*), the damselfly *Austrolestes analis* and tallitrid (paramelitid?, see below) amphipods. Cook and Farrell (2008) also record the beetles *Berosus discolor* and *Sternopriscus multimaculatus* but these are probably adult forms of the *Berosus* and *Sternoproscus* larvae recorded in 2009. Recent examination of the ostracods listed by Cook and Farrell (2008) has shown that they are the same species as collected in 2009, despite differences in the names used.

Invertebrate taxa collected in 2009

Protozoans. Protozoans are often very diverse and abundant in freshwater, but in these salt lakes very few species were collected. *Lesquerusia* secrete bead-like particles to form a spiral shaped case whereas *Centropyxis* primarily make a case from adhered detritus. The *Lesquerusia* and *Centropyxis* were only found in Lake Wheatfield, where salinity was lowest, whereas ciliate protozoans were present in Lake Wheatfield and Lake Warden. At Lake Wheatfield they were very abundant at site 1 on the southern shore, probably feeding on the algal bloom or secretions from the algae.

Cnidaria (jellyfish and hydroids). *Cordylophora* hydroids were present at site 2 of Lake Wheatfield but are difficult to detect in samples so may have been more widespread.

Turbellaria (**flatworms**). The two specimens from Station Lake probably belong to a group commonly known as microturbellaria (for their very small size). It is not possible to identify these flatworms as properly fixed specimens and specialist techniques and knowledge are required.

Nematodes (**roundworms**). These are generally abundant in most wetlands and were collected in all samples, although abundance varied considerably. There are undoubtedly numerous species but, as for flatworms, specialist knowledge and (preferably) live specimens are required for identification.

Rotifers. Rotifers are tiny animals (mostly < 0.5 mm), very diverse in freshwater and a few, such as those collected in this study, are halophilic. The *Hexarthra* species is undescribed but common in south-west salt lakes. It is related to *Hexarthra fennica* but with an extra pair of teeth (8 on each side of the trophy rather than 7). There is a suite of *Brachionus* species related to *Brachionus plicatilis* around the world, including some undescribed species known

only from south-west WA to date (Mills 2008). The specimens from the Warden wetlands include more than one species, possibly including a previously unrecognised species (Russell Shiel, University of Adelaide pers. comm.). For this report they have been lumped as *Brachionus plicatilis sensu lato* until they are better resolved. These were one of the most abundant animals collected in 2009, with tens to hundreds of thousands per sample in Woody and Windabout Lakes. The algal bloom at Whe_1 may have been the reason that rotifers were absent from that site: rotifers would find it particularly difficult to swim through the viscous water created by the alga.

Gastropods. *Coxiella* snails are salt lake specialists and possibly more diverse in southern Western Australia than elsewhere. There appear to be more than one species of *Coxiella* present in these lakes, but the taxonomy of this genus is in needs of revision and they are difficult to distinguish. Some of them may belong to the subgenus *Coxiellada* but we were not sufficiently confident to attempt species separation. There tends to be a high degree of variability within many snails, partly depending on water chemistry and growth rates. The other gastropod present was the hydrobiid *Ascorhis occidua*, which is known only from coastal wetlands and inlets around the south-western Australian coast (Ponder and Clark, 1988). These are easily mistaken for *Coxiella* as they have similar morphology and live in coastal salt lakes and estuaries. *Coxiella* were only recorded from the eastern three wetlands (Ewans, Station and Wheatfield) whereas *Ascorhis* was more widespread, occurring in Ewans, Wheatfield, Woody and Windabout. Gastropods in the Lake Warden samples were all dead prior to collection (shells only) whereas they were present as live animals in that lake in both 2006 and 2007. Large population crashes seem common for *Coxiella* in temporary salt lakes.

Bivalves. Sphaerid clams are common in streams, ponds and almost any permanent or semipermanent water. These appear to belong to the genus *Pisidium*.

Clitellata (leeches and oligochaetes). Leeches are very rare in saline water and only one very immature specimen was found in this study (from Woody Lake). Oligochaetes are also usually depauperate in non-marine saline water, but *Paranais litoralis* inhabits moderately saline coastal wetlands and marine littoral habitats. Lake Warden was too saline for this species but it did occur in Ewans, Wheatfield and Woody lakes. Enchytraeid oligochaetes are also common in saline wetlands and occurred in Station, Wheatfield and Windabout.

Polychaetes (bristle worms). Some polychaetes, such as capitellids (which are primarily marine) will colonise near-coastal saline waters and move upstream in saline rivers. However, the undescribed *Manayunkia* is a species that only inhabits salt lakes of inland and coastal south-western Australia. This undescribed species, first collected by Pinder *et al.* (2004), only occurred only in Station Lake during this study and these are the first records from the Warden system. The nearest other records are in salt lakes of Beaumont Nature reserve, northeast of Esperance and in a salt lake within Helms Arboretum north of Esperance.

Acarina (water mites). Water mites are very rare in saline waters. Oribatids are one of the exceptions, though they are difficult to identify. These were present only in Lake Wheatfield. Mesostigmata are also fairly common in saline water, but some records may be terrestrial specimens that have fallen or been washed into the lake, as is probably the case for the single specimen from Station Lake.

Cladocera (water fleas). Water fleas are not very diverse in saline waters and in this study occurred only in the lower salinity Wheatfield, Woody and Windabout Lakes. These were a species that belongs to the *Daphnia carinata* complex and *Macrothrix breviseta*. The former is a very widespread complex of very similar species yet to be formally distinguished. These are normally considered to be freshwater species but there are many records in south-western Australia from brackish to mildly saline water.

Ostracods (seed shrimps). Ostracods are fairly diverse in mildly saline waters. Most of the species collected from these wetlands are halophilic (meaning that they prefer saline waters) but *Sarscypridopsis aculeata* and *Candonocypris novaezelandiae* are freshwater species with limited salt tolerance. *Sarscypridopsis* occurred only at the lower salinities in Ewans, Woody and Wheatfield lakes and *C. novaezelandiae* was restricted to the lowest salinity at Lake Wheatfield. Some ostracods (*Reticypris clava, Mytilocypris mytiloides, Diacypris spinosa* and *Leptocythere lacustris* were amongst the most abundant species in this study. *Diacypris compacta* was present only in the higher salinity Lake Warden. All of these species are common in south-west WA salt lakes and most occur across southern Australia. Reexamination of ostracods collected during the 2006 and 2007 sampling show them to be the same species as collected in 2009, but they were not all formally identified in the 2006 and 2007 reports so the names used in the earlier reports are different.

Copepoda. Copepods are split into three suborders (Calanoida, Cyclopoida and Harpacticoida). The only calanoid species present was *Gladioferens imparipens*, which is common in estuarine and near coastal saline habitats of sourthern and eastern Australia and New Zealand. Three species of halophilic Cyclopoida were present: Halicyclops sp. 1 occurred in Ewans, Station and Wheatfield lakes, Apocyclops dengizicus occurred only in Lake Warden and Mesocyclops brooksi was rare in both Wheatfield and Woody lakes. Halicyclops sp. 1 has a lower salinity tolerance (generally restricted to 35 g/L or lower) whereas Apocyclops dengizicus regularly occurs over 50 g/L (Pinder et al. 2005). At least two species of harpacticoid copepod were present: Onychocamptus bengalensis and Nitocra 'sp. 4². These were both present in both of the Lake Wheatfield sites and in Station Lake site 1. However, these are very time consuming and difficult to identify and most specimens are recorded only as "Harpacticoida" for the time being. Onychocamptus bengalensis is widely distributed in brackish to saline coastal wetlands and is not restricted to Australia. The distribution of Nitocra "sp. 4" is uncertain, but in WA it is known from brackish waters between the Warden system and the Murchison River. Several other harpacticoids have been recorded from Lake Wheatfield in the past and may have been collected during this study.

Juvenile copepods are known as nauplii and very juvenile specimens cannot be placed into a suborder. For this reason all nauplii were counted separately.

Amphipoda. Amphipods are not very diverse in inland waters of south-western Australia. *Austrochiltonia subtenuis* is tolerant of a particularly wide range of salinities, though is less common at salinities over 100 g/L, and was present in all wetlands except for Lake Warden. Amphipods of the family Tallitridae are normally thought of as being terrestrial but were collected by Cook *et al.* (2007) from Station Lake. DEC has mistakenly identified amphipods from Lake Wheatfield as tallitrids in the past, but comparison with voucher material identified by independent amphipod experts has shown them to be *Melita kauerti* (Paramelitidae).

Isopods. All oniscoid isopods occurring in south-west WA salt lakes used to be called *Haloniscus searlei*. However, it is now known that WA specimens of this species may belong to a number of species related to, but not the same as, *H. searlei*, which is now thought to be restricted to south-eastern Australia (Cooper *et al.* 2008). *Haloniscus* were present only in Station Lake. Sphaeromatid isopods are largely marine/estuarine but occur in near coastal saline lakes. These occurred in Ewans, Wheatfield and Woody lakes in low abundance.

Decapoda. Decapods include crabs and yabbies, but in these lakes *Palaemonetes australis* was the only representative. These prawns, which are related to the northern Australian Cherubin, occurred only in Windabout and Wheatfield lakes. They are generally restricted to salinities less than 20 g/L.

Coleoptera (beetles). Not many beetles inhabit salt lakes, but some, such *Necterosoma penicillatus* and *Berosus discolor*, are characteristic of moderately saline waters. Cook and Farrell (2008) recorded the latter whereas we only collected *Berosus* larvae which cannot be identified to species. Other beetles collected by ourselves and/or Cook and Farrall (2008) belong to *Sternopriscus*, *Antiporus*, and *Enochrus*. These have a preference for freshwater but are tolerant of mild salinity to some extent.

Diptera (flies). Dipterans were the most diverse group, with several families represented. Since these are present in wetlands only as larvae most cannot be identified beyond family level, with the significant exception of the chironomids (non-biting midges). Ephydrids are commonly known as brine flies because they are common in salt lakes. The two species recognised in 2009 are probably the same as forms recorded quite commonly in the Wheatbelt. Tipulidae (crane fly) "species J" is a form that has not been recorded previously in DEC wetland projects but that is not to say that it is rare.

Hemiptera (water bugs). Only three species of hemipterans were collected in 2009: *Micronecta robusta, Anisops thienemanni* and *Diaprepocoris barycephala*. The first two are very common and widespread, but have limited salt tolerance, so were restricted to Wheatfield and Woody lakes in 2009. *Micronecta robusta* was restricted to Lake Wheatfield in 2006 and was absent entirely in 2007. *Anisops thienemanni* was not listed in the 2006 and 2007 lists but it may be equivalent to Notonectidae sp. F of Cook and Farrell (2008). The *Diaprepocoris* is less common and in the south-west is largely restricted to freshwater wetlands of the higher rainfall areas, so its presence in Woody and Windabout is surprising.

Odonata (damselflies and dragonflies). These are uncommon in the Warden wetlands. *Austrolestes annulosus* is he most salt tolerant odonate in Western Australia and occurred only in Station and Ewans lakes. The related *Austrolestes io* is less salt tolerant and occurred only in Wheatfield Lake site 2 in 2009. *Austrolestes annulosus* has also occurred in Wheatfield Lake (in 2006) and A. io has occurred in Station Lake in 2007. A third species, *Austrolestes analis* occurred in Wheatfield and Ewans Lake in 2006. These species are all damselflies. Dragonflies have only been collected as unidentifiable juveniles in Wheatfield in 2009.

Trichoptera (caddisflies). Most caddisflies are restricted to freshwaters but *Symphitoneuria wheeleri* is a salt water specialist, occurring in mildly saline rivers and lakes along the south-coast of WA and costal south-eastern South Australia. This species occurred in Station and Ewans Lake in 2006 and 2009. *Notalina spira* is less tolerant of salinity and only occurred in Wheatfield in 2006 and Wheatfield and Woody in 2009. Specimens of *Oecetis*, which cannot be identified to species at present, occurred only in Windabout Lake in 2009 and Ewans Lake in 2006 and 2007.

Wetland invertebrate communities in 2009

Figure 11 shows invertebrate composition in the six lakes sampled in 2009 by taxonomic group. Lake Wheatfield had highest richness with 44 species, Ewans, Woody and Windabout also had relatively high richness (34 to 38 species), Station Lake a little lower (28 species) and lake Warden had the lowest with 14 species. At the higher taxonomic level shown in Figure 11 the wetlands had fairly similar composition, with dipterans, and/or ostracods tending to have the greatest number of species, but most groups were represented in most wetlands. Lake Warden had a much simpler community, with only six groups represented, reflecting the much higher salinity in that wetland.

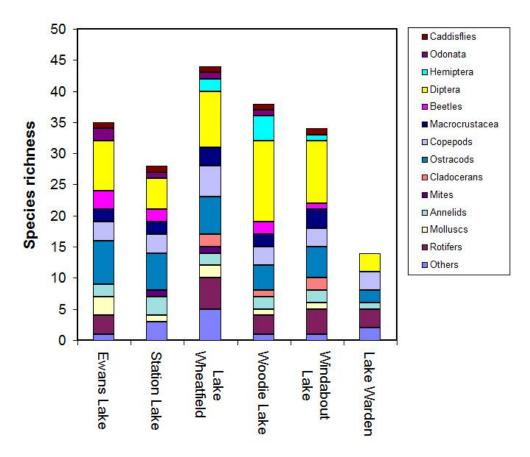


Figure 11. Species richness by taxonomic group of the Warden system wetlands sampled in October 2009.

Ewans Lake. Thirty five species of invertebrate were collected from Ewans Lake in 2009, with dipterans and ostracods being the richnest groups (Figure 11). Ewans Lake was the only location at which the rotifers *Notholca salina* and *Colurella uncinata*, beetles *Necterosoma penicillata* and *Enochrus* and *Pisidium* clams were collected in 2009 (Appendix 4), though these are common species in the south-west and all except the *Notholca* have been recorded in Warden system wetlands previously.

Station Lake. Twenty eight species were collected at Station Lake in 2009 (Figure 11). Overall species composition was very similar to Ewans Lake, with over a third of species being either dipterans or ostracods. Station Lake site one was the only location at which the endemic salt lake polychaete *Manayunkia* and the salt lake isopod *Haloniscus* were collected (Appendix 4). *Manayunkia* has not been collected previously in the Warden system wetlands, although it is possible that some of the 'oligochaetes' collected in 2006 and 2007 from Station Lake were polychaetes. *Capitella* polychaetes, which are marine worms, were also most abundant in Station Lake, possibly because of the direct connection to the ocean via Bandy Creek.

Lake Wheatfield. This lake had the highest species richness (44) but lowest total abundance in 2009 (Figure 14). As for other wetlands sampled in 2009, dipterans and ostracods were the most species rich groups, but rotifers and copepods were richer here than in other wetlands. This wetlands was also the only one to have the protozoans *Centropyxis* sp. and *Lesquereusia* sp., the copepod *Nitocra* sp. 4 and some insects (e.g. the damselfly *Austrolestes io* and chironomid *Kiefferulus intertinctus*), though the latter have been found in low abundance at some other wetlands in the system in other years. These insects are generally widespread in

the south-west, but the *Nitocra* seems to be a fairly uncommon brackish water specialist and the *Lesquereusia* may be a species not previously recorded in Western Australia.

Lake Warden. Fourteen species were collected from Lake Warden in 2009, with richness not dominated by any one group (Figure 11). Both collecting sites had almost identical species composition, with the exception of the rotifer *Brachionus rotundiformis*, ephydrids (brine flies) and *Culicoides* (biting midges) present only at site 1 (Appendix 4). Several species with preferences for higher salinities were present only in Lake Warden (or were much more abundant in this lake), including *Hexarthra* cf. *fennica*, *Apocyclops dengizicus*, *Diacypris compacta* and *Tanytarsus barbitarsus*. All of these are widespread in salt lakes of southwestern Australia.

Figure 12 shows abundance of invertebrates by taxonomic group for the six wetlands sampled in 2009, with values for the two sites at each wetland summed. Sweep net sampling is not a suitable method for estimating abundance or biomass, so values in Figure 12 and Figure 13 and values for 2006 and 2007, should be used only for rough comparisons between these wetlands and years rather than absolute estimates of abundance or biomass per unit area (see Discussion). Station Lake and Windabout Lake had the highest abundance, Ewans and Woody had intermediate abundance and Warden and Wheatfield the lowest. Composition by abundance varied greatly between the six wetlands. Copepods were dominant or co-dominant at most wetlands, except at Warden and Wheatfield, representing 85% of abundance in Ewans. Rotifers were very abundant at Woody, Windabout and Warden and ostracods were co-dominant at Station Lake. Abundance at Wheatfield was more evenly distributed across ostracods, copepods and nematodes, but there were also relatively high numbers of cladocerans and dipterans.

Figure 13 shows estimates of relative biomass for the six wetlands sampled in 2009 (summed across samples and divided by sampling effort measured as metres of sampling). Biomass varied greatly between wetlands. Station Lake had much higher biomass than the other five wetlands due to high abundance of two of the larger species (amphipods and gastropods) compared to other wetlands, and very high abundance of ostracods. Gastropods also contributed significantly to biomass at Ewans Lake and Wheatfield Lakes, but at Ewans, Windabout and Woody it was copepods that made the greatest contribution to biomass. While rotifers were frequently very abundant they contributed little to biomass because of their very small size, other than at Lake Warden which had very high numbers of the rotifer *Hexarthra* cf. *fennica*. Overall, molluscs, copepods, ostracods, amphipods and rotifers contributed most to biomass in 2009. These groups were also the largest contributors at Lake Wheatfield in both those years.

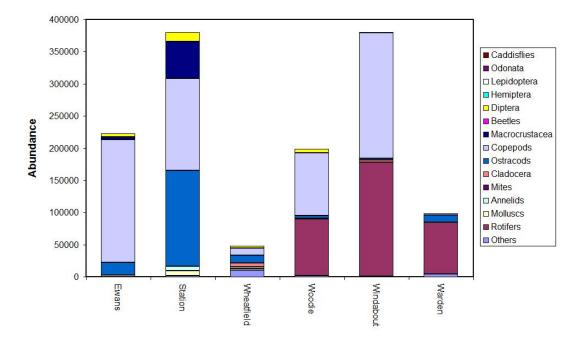


Figure 12. Abundance of aquatic invertebrates in the higher level taxonomic groups collected by all four samples per wetland in 2009. For compatibility with 2006 and 2007 datasets, abundance excludes larger individuals collected in the plankton net (those retained on a 250 µm mesh sieve).

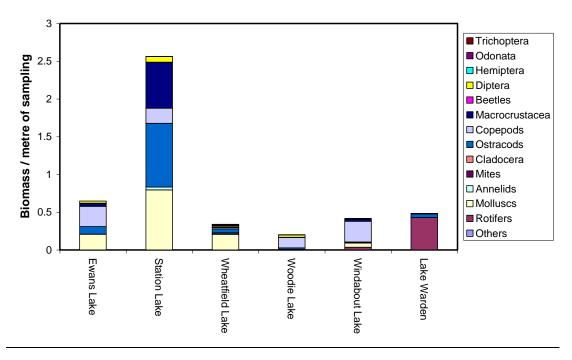


Figure 13. Estimation of biomass of aquatic invertebrates in the higher level taxonomic groups collected by all four samples per wetland in 2009. For compatibility with 2006 and 2007 datasets, biomass excludes larger individuals collected in the plankton net (those retained on a 250 μ m mesh sieve).

Wetland invertebrate communities 2006 to 2009

Figure 14 and Figure 15 show richness of invertebrates in the four wetlands sampled in all three years (for each sample and for samples combined) plus conductivity for the period July 2006 to November 2009. To match the taxonomic scope and resolution of the 2006-7 data, the richness values for 2009 are reduced by 1) ignoring taxa only found in the >250 μ m fraction of the plankton sample, 2) lumping some species into higher level groups (cladocerans, ceratopogonids, calanoid, harpacticoid and cyclopoid copepods and annelids) and 3) excluding rotifers and protozoans.

Figure 17 shows biomass of micro-invertebrates and macro-invertebrates in the six lakes between 2006 and 2009. The more saline wetlands (Ewans, Station and Warden) had consistently higher biomass compared to the three wetlands in the Wheatfield to Windabout suites. Only at Lake Wheatfield is biomass consistently dominated by macro-invertebrates. At other wetlands there was a more even split between micro- and macro-invertebrates or micro-invertebrates were always dominant (Lake Warden). Plots of abundance have not been produced because some of the 2006 and 2007 micro-invertebrate data have not yet been obtained from CENRM (biomass values for these years are estimated from the graphs provided in Cook *et al.* (2007) and Cook and Farrell (2008).

There has been considerable inter-annual variation in the richness, composition and abundance of the aquatic invertebrate communities within these wetlands over the three years of sampling. An analysis of the extent to which this biotic variability is related to variation in measured environmental variables is yet to be undertaken, but species richness, at least, does not appear to be strongly related to salinity. Several more years of data and modelling and multivariate analyses will be required to quantify fauna-environment relationships, as is proving to be the case for wetlands monitored for the State Salinity Strategy (e.g. Cale *et al.* 2010). Analysis of changes in community composition is hindered by incomplete identifications (copepods, cladocerans, rotifer, ceratopogonid, ostracods) for the 2006 and 2007 invertebrates. These specimens should be re-examined and fully identified to bring the 2006 and 2007 data up to 2009 taxonomic resolution, rather than undertaking analyses of community composition at a lower resolution.

*Ewans Lake.*_Richness in 2009 (as scaled down for compatibility) was about the same as in 2006, with both these years somewhat higher than in 2007 (Figure 14). There appears to be a weak inverse relationship between conductivity and richness, but little relationship would be expected over this narrow range of salinities and the apparent relationship is probably an artefact of having only three data points. In 2006, calanoid copepods (probably *G. imparipens*) and the amphipod *A. subtenuis* were most abundant. Calanoid copepods were also abundant in 2007 but *A. subtenuis* and the ostracod *D. spinosa* were the most abundant species. In 2009 calanoid (*G. imparipens*) and harpacticoid (*O. bengalensis*) copepods plus ostracods (mostly *L. lacustris* and *R. clava*) were the most abundant taxa, with relatively few *D. spinosa* or *A. subtenuis*. In all three years there has been a tendency for site 1 to have much higher numbers of the most abundant species than site 2. Biomass varied between 0.65 g/m and 1.2 g/m over the three sampling events and was lowest in 2009 (Figure 17). In 2006 amphipods and the ostracod *Mytilocypris mytiloides* accounted for almost all of the biomass whereas in 2009 it was snails (*Coxiella/Coxiellada*) with a smaller proportion accounted for by ostracods and amphipods.

Station Lake. Richness in 2009 was 24% higher than in 2006 and 62% higher than in 2007, despite very similar salinities across the three sampling events (Figure 14). In 2006, the amphipod *A. subtenuis* and some ostracods (especially *D. spinosa* and *M. mytiloides*) were most abundant, but total abundance and biomass was quite low. Abundance was more than twice as high in 2007 but with the same species dominant. In 2009 abundance was higher again, but with copepods (mostly juveniles), *A. subtenuis* and several ostracods (including *M.*

mytiloides, D. spinosa and *R. clava*) most abundant. Increasing biomass over 2006 to 2009 (Figure 17) reflected abundance, but with amphipods and gastropods contributing most to biomass in 2006 and these species plus some ostracods contributing most to biomass in 2009.

Lake Wheatfield. Lake Wheatfield had the highest invertebrate richness of all of the lakes for all three years. Richness (as reduced for data compatibility) was higher in 2009 than in both 2006 and 2007 (Figure 14), despite similar conductivities in all three years. In 2006 oligochaetes (probably including polychaetes) were by far the most abundant taxa (mainly at site 1), although there were also significant numbers of chironomids (mainly at site 3) and calanoid copepods were relatively abundant at all sites. Calanoid and cyclopoid copepods were much more abundant than any other species in 2007 and total abundance was more than twice that recorded in 2006. In 2009 total abundance was between the 2006 and 2007 values but was more evenly distributed across several dominant taxa, especially the harpacticoid copepod O. bengalensis, ostracod L. lacustris, nematodes and cladoceran Daphnia carinata (Appendix 4). Lake Wheatfield had consistently low biomass compared to Ewans, Station and Warden lakes, but was similar to the other two wetlands in the interconnected Wheatfield to Windabout wetland complex. Biomass was 2.5 times higher in 2009 than in 2007 and 4.5 times higher than in 2006.

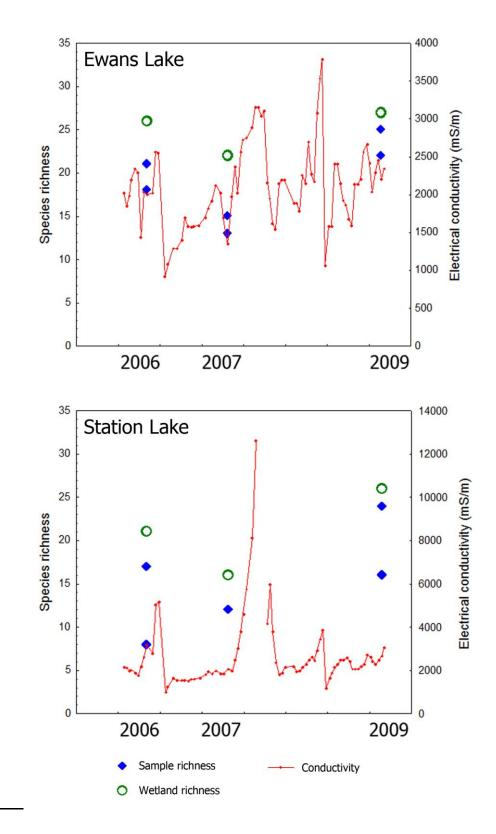


Figure 14. Species richness (per sample and total for wetland) and conductivity (red line) in Ewans Lake and Station Lake for the period 2006 to 2009.

The higher richness for Lake Wheatfield in 2009 in Figure 15 contrasts strongly with results from the State Salinity Strategy (SSS) wetland monitoring project, for which Lake Wheatfield has been monitored every two years since 1997. Data from the SSS project (which uses a finer taxonomic resolution for some groups) suggests that total invertebrate richness was actually lower in 2009 than in any of the other six sampling events during the previous decade including 2007 (Figure 16). The SSS data shows that total invertebrate richness at Lake Wheatfield has been between 52 and 61 for most of the last 12 years, with two exceptions. Sixty nine species were recorded in 1999, with rotifers making up most of the additional richness. By contrast, richness was relatively low in 2009 data was used for both the current project and the SSS study, but it was cut down for Figure 15 to match the lower taxonomic resolution used in the CENRM reports.

In 2007, invertebrate sampling at Lake Wheatfield for both projects (SSS and the current project) occurred during the same week in October and largely in the same locations (except that one less sample was collected for the SSS project). However, total richness obtained in 2007 by Cook and Farrell (2008) from 3 samples was 20 species whereas 53 were recorded for the SSS project from 2 samples. Using the same taxonomic scope and resolution as Cook and Farrell (2008) the SSS richness for 2007 would be 41 species.

Lake Warden. Richness in 2009 was slightly higher than in 2006 but was 50% greater than in 2007. Conductivities at the time of sampling were not significantly different across the 3 years. The site within Lake Warden that had lowest richness in 2007 was site 3 (centre of the lake), which was not sampled in 2009. "Cyprididae sp. A" (which was mostly a combination of *Reticypris clava* and *Diacypris compacta*) accounted for over 90% of individuals in 2006. (excluding rotifers if collected). A greater range of species were abundant in 2007, especially calanoid copepods and several ostracods (identity uncertain), and total abundance was an order of magnitude higher (>13000/m) than in 2006 (~1500/m). Abundance appears to have been lower (~1000/m) in 2009, with the rotifer *Hexarthra* cf. *fennica* most abundant (although rotifer data was not available for 2006 and 2007 at the time of writing this report). The very high abundance of calanoid copepods (*Gladioferans imparipens*) in 2007 is reflected in the very high biomass values for that year in Figure 17. This was the highest biomass recorded for any wetland for the three years of sampling.

Although there is clearly some variability between years, there is little in the results to date to suggest any directional trends in the aquatic invertebrate communities. Lake Wheatfield appears to have had lower invertebrate richness in 2009 than in any of the six previous sampling occasions since 1997 (based on the State Salinity Strategy monitoring). Sampling in coming years will determine whether this is an anomaly or something more persistent. Biomass in Wheatfield and Station Lake has increased between each of the three consecutive sampling events whereas there is no such trend for Ewans and Station lakes. For all four of the lakes with three years of data, richness was lower in 2007 than in 2006, but returned to higher levels in 2009. However, trends in community composition, richness, abundance or biomass would be very difficult to detect over only three sampling rounds at four wetlands.

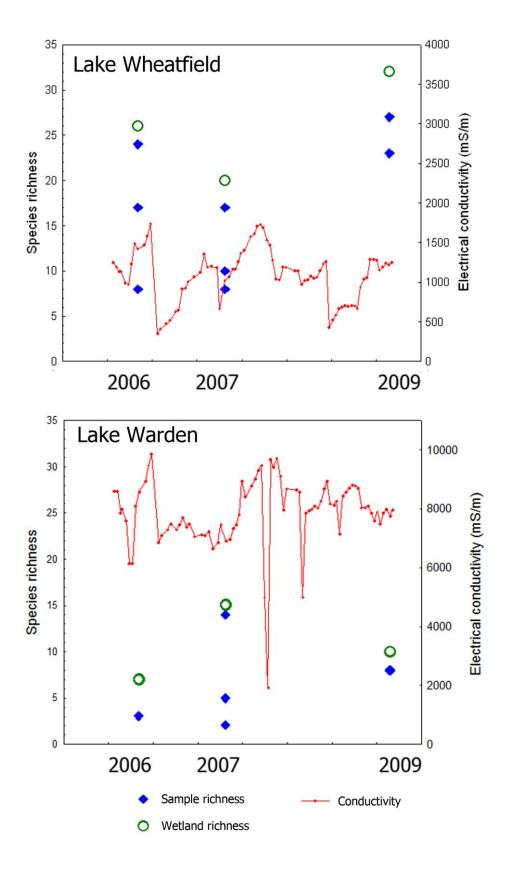


Figure 15. Species richness (per sample and per wetland = samples combined) and conductivity (red line) in Lake Wheatfield and Lake Warden for the period 2006 to 2009.

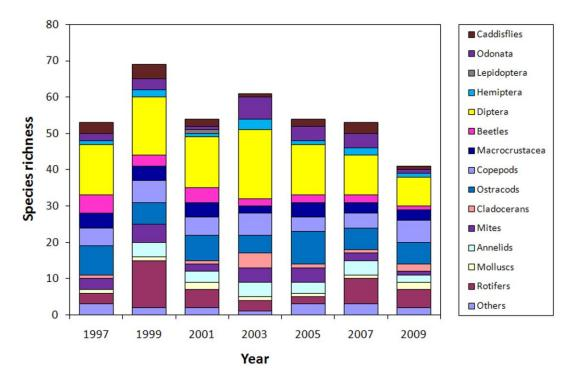


Figure 16. Richness and composition by major taxonomic group (excluding protozoans) for Lake Wheatfield 1997 to 1999. Data from the State Salinity Strategy wetland monitoring project.

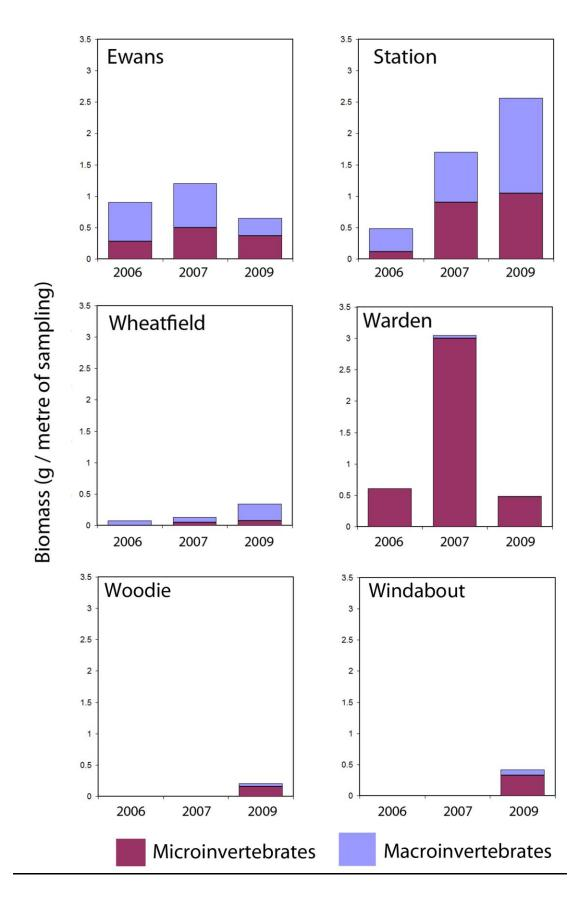


Figure 17. Estimated biomass for all six wetlands 2006 to 2009. Biomass excludes larger individuals collected in the plankton net (those retained on a 250 μ m mesh sieve).

Aquatic invertebrate sampling methods

Sweep netting is best suited for determining species richness and presence/absence of species and has been shown to be an adequate method for this purpose (e.g. Halse *et al.*, 2002, Pinder *et al.* (2010). Counting of individuals collected in a sweep net sample does provide an indication of the abundance of species in relation to one another (i.e. which are more abundant and which are rarer – assuming that all are equally collectable with the method). However, sweep net sampling is not a quantitative method, i.e. it is unsuitable for determining abundance or biomass per unit area of lake bed or volume of water. It is prone to differences in operator technique and, in any case, does not collect all (or probably even most) invertebrate specimens over the 'area' sampled. If all that is required is an indication of relative abundance and biomass in the wetlands then the current method of sweep netting is perhaps suitable. However, abundance and biomass then needs to be expressed as per sample or per unit of sampling effort, as in this report. If more quantitative estimates of biomass are required (e.g. to estimate absolute food resource availability for waterbirds) then a more quantitative technique, such as water column/sediment cores and/or plankton traps, needs to be employed.

SUMMARY AND RECOMMENDATIONS

- The present waterbird survey program addresses knowledge gaps and biological monitoring requirements identified in the Ecological Character Descriptions for the Lake Warden and Lake Gore Ramsar sites (DEC 2009ab). In particular, it addresses gaps in knowledge of waterbird usage over time and in knowledge of ecological water requirements of the biota. For the 2009/10 surveys of waterbirds using the Warden and Gore wetland systems we employed the same methods as used for surveys between 2006 and 2008, except that no useful aerial count data were obtained in November 2009. For the Warden wetlands approximately 10000 (ground counts) and 5500 (ground/aerial combined) waterbirds were counted in November 2009 and February 2010 respectively. For the Gore wetlands, 8000 to 9000 waterbirds (based on ground counts) were counted in each season. Overall, the number and diversity of waterbirds counted in 2009/10 is within the range of counts made in recent years for both systems.
- The total number of waterbird species recorded in the Warden and Gore wetlands during the current monitoring programme (2006 to 2010) is now 61 and 45 respectively, bringing the total number of species known to have occurred in these systems since the early 1980s to 76 and 59 respectively.
- Altered hydrology, especially elevated lake depths, and consequent reduced areas of shorebird habitat, is one of the main threats to the Lake Warden system identified in the Ecological Character Description (DEC 2009a). A drainage program to reduce depth in the central suite of the Warden wetlands (Wheatfield to Windabout) began operating in early 2009. By February 2010 the depth in Lake Wheatfield had fallen to the second lowest level since weekly to fortnightly depth monitoring began in 2002, although low summer rainfall may have contributed to the low depth. The occurrence of 10 wader species in this complex in February 2010 compared to a maximum of four species in 2006-2009 surveys, is significant, irrespective of the cause the low lake depths. Wader abundance in these wetlands was also much higher in February 2010 than for other recent counts.
- The November 2009 and February 2010 surveys should be seen as the first year of a post-drainage monitoring program that should extend until at least 2011/12. Two

more spring/summer surveys will also provide additional baseline data for other wetlands in the Warden system. The latter is important should the engineering works be expanded in the future (e.g. to Lake Warden). Additional surveys of the Gore wetlands will also provide refined estimates of current usage. Unless major management actions are planned in the Gore system in the near future, surveys at Gore need not be as frequent as are required in the Warden wetlands. However, simultaneous surveys in both systems can help to interpret fluctuations in numbers using either system.

- To further improve understanding of changes in waterbird numbers and diversity in the Warden and Gore system wetlands we recommend that a detailed review be undertaken of all available waterbird data.
- Sampling of invertebrates using the same taxonomic scope and resolution as for the 2006 and 2007 sampling suggests that Wheatfield and Station lakes had slightly higher invertebrate richness in 2009 than in previous years. The value of using a finer taxonomic resolution is shown by data from the State Salinity Strategy, which indicates the converse pattern for Lake Wheatfield: 2009 invertebrate richness being lower than in previous years. Richness in Lake Warden and Ewans Lake was about the same as in previous years.
- The total number of invertebrates recorded from the Warden wetlands in the current monitoring program is now 92 species. Overall, the fauna is typical of mildly to moderately saline wetlands in south-western Australia, comprising a mix of widespread halotolerant or halophilic species. Almost all species present are very widespread in the inland south-west and many have even larger ranges. Mildly saline wetlands along the Western Australian south coast tend to have a combination of inland water species plus some species that are more coastal or near coastal in distribution, such as *Palaemonetes* shrimps, *Paranais* oligochaetes, *Ascorhis* snails and capitellid polychaetes. This coastal element appears to be particularly well represented in the Warden wetlands. Significant new records are the hemipteran *Diaprepocoris barycephala*, which is not usually recorded this far east in Western Australia, and the polychaete *Manayunkia* n. sp., which has not previously been recorded in south coast wetlands (although is quite common in the inland south-west).
- Aquatic invertebrates are an integral biological component of the Warden wetland system. In addition to their intrinsic value as a major element of aquatic biodiversity, they are critical to processes such as sediment biogeochemistry, nutrient and carbon cycling and controlling phytoplankton. Invertebrates also constitute the primary food resource for most of the waterbirds that give these wetlands international significance. Monitoring invertebrate communities is therefore an important component of adaptive management in the Warden wetlands, as recognised in the ECD for these wetlands (DEC 2009a). However, monitoring aquatic invertebrates needs to be targeted and provide useful information that can inform management.
- We suggest a two-pronged approach to aquatic invertebrate monitoring in the Lake Warden system:
 - 1. Continued monitoring of aquatic invertebrate community composition at selected wetlands. This will provide greater understanding of changes in the invertebrate fauna in relation to hydrology, salinity and other factors, including responses to present and future management actions. Priorities should be to monitor responses to the effects of the present drainage system in the Lake Wheatfield to Windabout suite and to collect additional baseline

data for wetlands that may be affected by any extension of the engineering works (e.g. Lake Warden).

2. Quantitative determination and monitoring of waterbird (especially wader) invertebrate food resources. The engineering solution to reduce lake depths in the Wheatfield to Windabout wetland suite is expected to expand wader habitat (especially exposed beaches and shallow water zones). The extent to which this increases the abundance (if not the diversity) of waders is also dependant on the amount of aquatic invertebrate food resources. Existing aquatic invertebrate monitoring is adequate for species composition monitoring but inadequate to provide consistent information on changes in abundance and biomass of aquatic invertebrates. For the latter we recommend randomised, properly replicated fixed area sampling, such as the use of combined sediment/water column coring.

The balance between these two approaches will be determined by availability of resources and priorities for management. We suggest that the second approach is a priority since it directly relates to the main biodiversity asset (waterbirds) that the current management program is trying to recover.

ACKNOWLEDGEMENTS

Barbara Cook and Geraldine Janicke (Centre for Excellence in Natural Resource Management, UWA Albany) provided data and details of the methods used to sample, process and analyse data for invertebrates in 2006 and 2007. They also provided their ostracod voucher collection so we could cross check identifications. John Lizamore (DEC Esperance) arranged all the logistics and support during our time in Esperance and, together with Laurent Marsol and Kimberley Oswald (DEC Esperance), assisted with waterbird surveys. John also provided very useful comment on an earlier version of this report. Russell Shiel (University of Adelaide) helped with identifications of cladocerans and rotifers. Melita Pennifold (DEC, Woodvale) assisted with polychaete identifications. Ken Read of the Esperance Bird Observers Group provided counts of Hooded Plovers and other waterbird species for the south coast region. This work was funded by South Coast NRM and the Lake Warden Natural Diversity Recovery Catchment program.

REFERENCES

- Bamford M., Watkins, D., Bancroft, W. Tischler, G. and Wahl, J. (2008). Migratory Shorebirds of the East Asian - Australasian Flyway: Population estimates and internationally important sites. [Online]. Canberra, ACT: Department of the Environment, Water, Heritage and the Arts, Wetlands International-Oceania. Available from: <u>http://www.environment.gov.au/biodiversity/migratory/publications/shorebirds-eastasia.html.</u>
- Bennelongia (2008a). *Waterbird Monitoring of the Lake Warden and Lake Gore Wetland Systems, October 2007.* Report prepared for SCRIPT and Department of Environment and Conservation.

- Bennelongia (2008b). Waterbird Monitoring of the Lake Warden and Lake Gore Wetland Systems, February 2008. Report prepared for Esperance Regional Forum.
- Bennelongia (2009). Waterbird Monitoring of the Lake Warden and Lake Gore Wetland Systems, November 2008. Report prepared for Esperance Regional Forum.
- Cale, D.J., Lyons, M., McCormick, C., Pinder, A. and Walker, C. (2010). *State Salinity Strategy Wetland Monitoring Report: Lake Eganu 1998 to 2007.* Department of Environment and Conservation, Perth.
- Clarke, A.G. and Lane, J.A.K. (2003). A Waterbird Census of Selected Wetlands Along the Coastal Margine of the Esperance District, Feb-Mar 2003. Department of Environment and Conservation, Perth.
- Cook, B.A., Macgregor, C.J. and Janicke, B.G. (2007). *Lake Warden Wetland System: Monitoring of Aquatic Invertebrates in 2006.* Report No CENRM050. Centre for Excellence in Natural Resource Management, University of Western Australia.
- Cook, B.A. and Farrell, C. (2008). *Lake Warden Wetlands System: Monitoring of Aquatic Invertebrates in 2007.* Report No CENRM064. Centre for Excellence in Natural Resource Management, University of Western Australia.
- Cooper, S.J.B., Saint, K.M., Taiti, S., Austin, A.D. and Humphreys, W.F. (2008). Subterranean archipelago: mitochondrial DNA phylogeography of stygobitic isopods (Oniscidea: Haloniscus) from the Yilgarn region of Western Australia. *Invertebrate Systematics* **22**: 195-204.
- Department of Environment and Conservation (2009a). *Ecological Character Description of the Lake Warden System Ramsar Site: A Report by the Department of Environment and Conservation.* Prepared by G. Watkins, Department of Environment and Conservation, Perth.
- Department of Environment and Conservation (2009b). *Ecological Character Description of the Lake Gore Ramsar Site: A Report by the Department of Environment and Conservation.* Prepared by G. Watkins, Department of Environment and Conservation, Perth.
- Geering, A., Agnew, L., Harding, S. (2007). *Shorebirds of Australia*. CSIRO Publishing, Victoria.
- Gosbell, K. and Clemens, R. (2006). Population monitoring in Australia: some insights after 25 years and future directions. *Stilt*. **50**: 162-175.
- Halse, S.A., Cale, D., Jasinska, E.J. and Shiel, R.J. (2002). Monitoring change in aquatic invertebrate biodiversity: sample size, faunal elements and analytical methods. *Aquatic Ecology* 36: 395-410.
- Halse, S.A. (2007). A waterbird Census of the Lake Warden and Lake Gore Wetland Systems, October 2006. Department of Environment and Conservation, Western Australia.
- Halse, S.A., Jaensch, R.P., Munro, D.R. and Pearson, G.B. (1990). Annual waterfowl counts in south-west Western Australia: 1988/89. Technical Report No. 25. Department of Conservation and Land Management, Perth. 43p.

- Halse, S.A., Lyons, M.L., Pinder, A.M. and Shiel, R.J. (2004). Biodiversity patterns and their conservation in wetlands of the Western Australian wheatbelt. *Records of the Western Australian Museum* Supplement 67: 337-364.
- Halse, S.A., Pearson, G.B., Vervest, R.M. and Yung, F.H. (1995). Annual waterfowl counts in south-west Western Australia 1991/92. *CALM Science* **2**: 1-24.
- Jaensch, R.P., Vervest, R.M. and Hewish, M.J. (1988). Waterbirds in Nature Reserves of South-western Australia 1981-1985: Reserve Accounts. Royal Australasian Ornithologists Union Report No. 30.
- Kingsford, R.T. and Porter, J.L. (2009). *National Waterbird Survey preliminary results: Waterbird distribution and abundance. Milestone 14 September 2009.* The University of New South Wales, Sydney.
- Lane, J.A.K. (2008). Lake Warden Wetlands Depth, pH, Salinity, Phosphorus and Nitrogen Raw Data set 1979 - 2007 for the South West Wetland Monitoring Program. Department of Environment and Conservation, Western Australia.
- Mills, S. (2006). Investigations of the Brachionus plicatilis species complex, with particular reference to southwest Western Australia. PhD thesis, The University of Western Australia.
- Pinder, A.M., Hales, S.A., Shiel, R.J. and McRae, J.M. (2004). Aquatic invertebrate assemblages of wetlands and rivers of the wheatbelt region of south-western Australia. *Records of the Western Australian Museum* **Supplement 67**: 7-37.
- Pinder, A.M., Halse, S.A., McRae, J.M. and Shiel, R.J. (2005). Occurrence of aquatic invertebrates of the Wheatbelt region of Western Australia in relation to salinity. *Hydrobiologia* **543**: 1-24.
- Pinder, A.M., Halse, S.A., Shiel, R.J. and McRae, J.M. (2010). An arid zone awash with diversity: patterns in the distribution of aquatic invertebrates in the Pilbara region of Western Australia. *Records of the Western Australian Museum* **Supplement 78**.
- Robertson, D., Massenbauer, T. and Raper, G.P. (2005). Spatial water balance modelling for targeted perennial planting in south Western Australia. *MODSIM Conference Proceedings*, Melbourne.

Appendix 1. Wetlands surveyed for waterbirds in the Warden and Gore systems in 2009/10

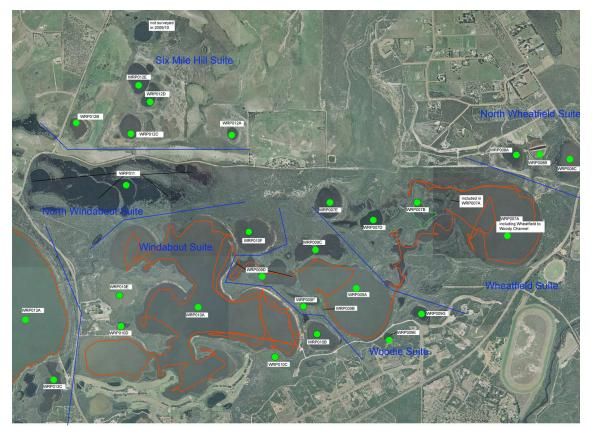
Wetland Suite Code	Wetland Suite Name	Wetland	Location	Nov-09	Feb-10
WRP001	Neridup Suite	Α	large southern lake with two basins	19/11/2009	DRY
		В	medium sized central eastern lake	19/11/2009	DRY
		С	medium sized central western lake	19/11/2009	DRY
		D	small lake just above WRP001C	19/11/2009	DRY
		E	small northern-most lake	19/11/2009	DRY
WRP002	Bandy Creek Suite	A	south-eastern lake	19/11/2009	DRY
		B	south-western lakes and adjacent areas	19/11/2009	22/02/2010
		C	eastern lake closest to track	19/11/2009	DRY
		D	lake between C and D	19/11/2009	DRY
		E	north-western most lake close to Merivale Road	19/11/2009	DRY
WRP003	Ewens Lake	A	includes large wetland areas to north and north-west of Ewans that are connected to Ewans, but didn't get into the southern-most eye-shaped section in 2009	19/11/2009	22/02/2010 and 23/02/2010
WRP004	Mullet Lake	Α	includes pans to north of main lake	19/11/2009	23/02/2010
WRP005	Station Lake	Α	flats to south of main lake	20/22/2009	DRY
		В	main lake	20/22/2009	DRY
		С	overflow areas to east of main lake	20/22/2009	DRY
WRP005B	Merivale Suite	A	<u> </u>	not surveyed	not surveyed
WRP006	Gun Club wetlands	A	main lake opposite Lake Road (north of Gun Club)	noroanojoa	DRY
		В	hour-glass shaped on eastern edge of Gun Club	19/11/2009	DRY
WRP007	Wheatfield Suite	A	Wheatfield Lake plus channel to Woodie Lake	20/11/2009	23/02/2010
		B/C	areas between the larger eastern section of the Wheatfield to Woodie channel and the narrower northern channel that goes through to 007D and E.	20/11/2009	DRY
		D	satellite wetland north-west of main channel	20/11/2009	23/02/2010
		E	satellite wetland north-west of 007D near Lake Road	20/11/2009	DRY
WRP008	North Wheatfield Suite	Α	western	20/11/2009	DRY
		В	central	20/11/2009	DRY
		C	eastern	20/11/2009	DRY
WRP009	Woodie Suite	A	main lake	20/11/2009	23/02/2010
		В	very small wetland just near western edge of main lake	20/11/2009	DRY
		С	spectacle' lake north of Woodie	20/11/2009	DRY
		D	Woodie to Windabout channel	20/11/2009	23/02/2010
		E	small wetland opposite boat lauch area	20/11/2009	23/02/2010
		F	long wetland between Woodie and Windabout	20/11/2009	23/02/2010
			wetland at end of Windabout Way	20/11/2009	23/02/2010
WRP010	Windabout Suite	G A	main lake	20/11/2009	23/02/2010
WKFUIU	Windabout Suite	B	triangular lake south-east of main body		
		C		20/11/2009	23/02/2010
		_	small wetland south of south-east bay	20/11/2009	23/02/2010
		D	small wetland north of south-west bay	20/11/2009	DRY
		E	large wetland south of north-west bay	20/11/2009	23/02/2010
		F	large wetland east of north-east bay series of interconnected wetlands between Lake Road	20/11/2009	23/02/2010
WRP011	North Windabout Suite	A	and Windabout	20/11/2009	24/02/2010
WRP012	Six Mile Hill Suite	A	south-east	21/11/2009	DRY - aerial only
		В	south-west	21/11/2009	DRY - aerial only
		С	south-central	21/11/2009	DRY - aerial only
		D	southern wetland of central pair	21/11/2009	DRY - aerial only
		E	northern wetland of central pair	21/11/2009	DRY - aerial only
		F	northern wetland	not surveyed	DRY - aerial only
WRP103	Lake Warden Suite	А	main lake	21/11/2009	24/02/2010
		В	middle of three satellite wetlands on south-eastern edge	21/11/2009	DRY
		С	long wetland immediately west of boat ramp track	21/11/2009	24/02/2010
			western-most of three stallite wetlands on south-eastern		
	1	D	edge	21/11/2009	DRY

Wetland Suite Code	Wetland Suite Name	Wetland	Location	Nov-09	Feb-10
		E	small satellite wetland on southern edge of lake	not surveyed	24/02/2010
WRP014	Burkenup Suite	А	west of rail-line only, including sattelite wetlands to south of main area	21/11/2009	24/02/2010
WRP015	Pink Lake	А	main lake	21/11/2009	DRY - aerial only
WRP016	Lake Gore Suite	A	main lake plus elongate flats behind dunes on eastern side of lake and small basins on western shore.	22/11/2009	25/02/2010
WRP017	Carbul Lakes	А	Carbul Lake	22/11/2009	DRY
		В	Kubitch Lake	22/11/2009	DRY
		С	Gidong Lake	11/22/2009 (air only)	DRY
WRP018	Dalyup Suite	А	Dalyup River and associated wetlands near Gore	22/11/2009	25/02/2010
WRP019	Quallilup Lake	А	main lake	22/11/2009	25/02/2010
		В	satellite wetland on north-eastern edge	not surveyed	25/02/2010
WRP020	Kubitch to Quallilup flow- through	A	From Quallilup north through wetland complex as far as water depth allows boat access	22/11/2009	25/02/2010



Appendix 2. Wetland suites and individual wetlands.

Station Lake to Neridup Suites



Appendix 2 (cont.). Windabout to North Wheatfield suites and wetlands. Purple lines delineate suites. The orange line is the route taken during the November 2009 boat survey (excluding on-foot visits to satellite wetlands.



Appendix 2 (cont). Warden Lake to Pink Lake suites and wetlands. The orange line is the route taken during the November 2009 boat survey (excluding on-foot visits to satellite wetlands).



Appendix 2 (cont.). Lake Gore wetlands

Appendix 3. November 2009 and February 2010 waterbird data. Provided separately.

Appendix 4. All 2006 to 2010 waterbird data. Provided separately.

	October 2009 (*** =	= records from the	" Centropyxidae Centropyxis sp. Lesquereusidae Lesquereusia sp. Clavidae Cordylophora sp. Clavidae Cordylophora sp. Microturbellaria Microturbellaria a Bdelloidea sp. (with 2:2 unci teeth) iacea Hexarthridae Hexarthra cl. fennica (8:8 teeth) Testudinellidae Testudinella patina Brachionus guadridentatus cluniorbicularis Brachionus guadridentatus cluniorbicularis Brachionus picatilis s.l. Notholca salina Lepadellidae Colurela uncinata glossa Pomatiopsidae Coxiella/Coxiellada spp. Hydrobiidae Ascorhis occidua a Sphaeriidae Pisidium sp. a Hirudinida Itaralis a Sabellidae Capitella sp. Sabellidae Manayunkia n. sp. sabellidae Oribatida Acorthis des guardiae Capitella sp. Sabellidae Manayunkia n. sp. a Oribatida Sabellidae Acorthricidae Daphnia carinata s.l. Macrothricidae Macrothrix breviseta	n fraction of the plankton	Ewans Lake	Ewans Lake	Station Lake	Station Lake	Wheatfield Lake	Wheatfield Lake	Woodie Lake	Woodie Lake	Windabout Lake	Windabout Lake	Lake Warden	Lake Warden
National Code	Major group	Subgroup	Family	Lowest level of identification	Ewa_1	Ewa_2	Sta_1	Sta_2	Whe_1	Whe_2	Woo_1	Woo_2	Win_1	Win_2	War_1	War_2
BP020199	Protozoa	"Testates"	Centropyxidae	Centropyxis sp.					10							
BP070199									200	96						
BP9999A3		"Ciliates"		Ciliate protozoan	1				2897	1					2163	329
IB020199	Cidaria/Hydrozoa (jellyfish etc.)		Clavidae	Cordylophora sp.	1		48		1	28						
IF9999A0	Turbellaria (flatworms)			Microturbellaria			2		I							
119999999	Nematoda (round worms)			Nematoda	8	4	1390	64	1056	6231	1023	281	16	848	1023	1039
JB9999A2	Rotifera	Bdelloidea		Bdelloidea sp. (with 2:2 unci teeth)	14				1	11		1	752	4932		
JF040105		Flosculariacea	Hexarthridae	Hexarthra cf. fennica (8:8 teeth)						24				17	47400	32332
JF050201			Testudinellidae	Testudinella patina						24						
JP020227		Ploimida	Brachionidae	Brachionus quadridentatus cluniorbicularis						45		1281		10505		
JP020228				Brachionus rotundiformis											244	
JP020299				Brachionus sp.											244	329
JP0202B7				Brachionus plicatilis s.l.						45	56896	30112	15456	145301		
JP020401				Notholca salina	36											
JP030106			Lepadellidae	Colurella uncinata	7											
KG130299	Gastropoda (snails)	Neotaeniglossa	Pomatiopsidae	Coxiella/Coxiellada spp.	273	1055	5684	2145	252	1069						
KG021201			Hydrobiidae	Ascorhis occidua	156	528			676		2***		21	524		
KP039999	Bivalvia (clams)	Veneroida	Sphaeriidae	Pisidium sp.	21	53										
LH999999	Clitellata (oligochaetes and leeches)	Hirudinida		Hirudinida								1				
LO050801		Tubificida	Naididae	Paranais litoralis	3	54			594	2234	649	198		80		
LO089999			Enchytraeidae	Enchytraeidae			35		198					20		
LP020199	Polychaeta (bristle worms)		Capitellidae	Capitella sp.	2	45	1177								8	101
LP060199			Sabellidae	Manayunkia n. sp.			5834									
	Arachnida (spiders and mites)	Acariformes (mites)		Oribatida					16							
MM9999A2				¥			1									
	Crustacea	Cladocera (water fleas)							4457	678	111	16		2116		
OG060299										678			1195			
OH040101		Ostracoda (seed shrimps)		71	22	373	1			124	52		50	608		
OH080403			Cyprididae	<i></i>					248	26						
OH080703					509	329	28915	4934	410				562	4		
OH080704					L			-	ļ						1052	1670
OH081204					739	595	20335	612	I				9	13		<u> </u>
OH081299												3				
OH081501				Reticypris clava	5492	132	90957	1	I				2	124	3156	5010
OH081999				Ilyodromus sp.	I				I	1						<u> </u>
OH082601				Platycypris baueri	I	3	2241	385								<u> </u>
OH090101			Cypridopsidae	Sarscypridopsis aculeata		3			176	99	639	495				
OH100101			Leptocytheridae	Leptocythere lacustris	10960	743	130		6326	4457	1835	1388	500	248		
OJ110401		Copepoda (Calanoida)	Centropagidae	Gladioferens imparipens	18036	12246	3787	15756	198	738	277	37	27106	65801	1	64
OJ3102A0		Copepoda (Cyclopoida)	Cyclopidae	Metacyclops sp. 442						16						<u> </u>
OJ3104A0		I	I	Halicyclops sp. 1 (nr ambiguus)	112	6	385	2240	26	15			49	257		i

	October 2009 (**		>250 micro	from Warden Wetlands in n fraction of the plankton nce and biomass)	Ewans Lake	Ewans Lake	Station Lake	Station Lake	Wheatfield Lake	Wheatfield Lake	Woodie Lake	Woodie Lake	Windabout Lake	Windabout Lake	Lake Warden	Lake Warden
National Code	Major group	Subgroup	Family	Lowest level of identification	Ewa_1	Ewa_2	Sta_1	Sta_2	Whe_1	Whe_2	Woo_1	Woo_2	Win_1	Win_2	War_1	War_2
OJ310703				Mesocyclops brooksi						17	23	195				
OJ311201	1			Apocyclops dengizicus	1										17	256
OJ620101]	Copepoda (Harpacticoida)	Laophontidae	Onychocamptus bengalensis	12735	353			2557	4681						
OJ6401A4]		Ameiridae	Nitocra sp. 4					597							
OJ640101]			Nitocra reducta		9										
OJ699999]			Harpacticoida sp.		363	249	711			14174	14315	5826	9713	369	1617
OJ999999		Copepoda (nauplii)		Copepod nauplii	16200	131280	6905	113216	1088	1088	13072	55808	23072	64096		
OP020102		Amphipoda	Ceinidae	Austrochiltonia subtenuis	1888	1968	40585	17359	52	230	28	58	31	5		
OR139999		Isopoda	Sphaeromatidae	Sphaeromatidae	1	2			68		1	13	10	36		
OR250101			Oniscidae	Haloniscus sp.			51	3								
OT020201		Decapoda (shrimps)	Palaemonidae	Palaemonetes australis					1					98		
QC091899	Insecta	Coleoptera (beetles)	Dytiscidae	Sternopriscus sp.								1				
QC092001				Necterosoma penicillatus	1	11										
QC092099				Necterosoma sp.	2	6	1									
QC110499			Hydrophilidae	Berosus sp.		1	3									
QC111102				Enochrus eyrensis		1										
QC1303A6			Hydraenidae	Ochthebius sp. 4								3	1			
QD0199A9		Diptera (flies)	Tipulidae	Tipulidae type J				1								
QD090899			Ceratopogonidae	Culicoides sp.	3		52	1			8	6	11	24	1	
QD092099				Nilobezzia sp.	2				4							
QD249999			Stratiomyidae	Stratiomyidae								4				
QD3699A1			Dolichopodidae	Dolichopodidae sp. B	1											
QD459999			Sciomyzidae	Sciomyzidae			7									
QD789999			Ephydridae	Ephydridae (early instars)											4	
QD7899A7				Ephydridae sp. 3								1				
QD7899B1				Ephydridae sp. 7		1***						1				
QD899999			Muscidae	Muscidae							2	2				
QDAE0803			Chironomidae	Procladius paludicola	72	590	523	1373	452	63	296	62	22	18		┢──┤
QDAF1202				Paralimnophyes pullulus	-							31				
QDAH03A0				Cladotanytarsus sp. A	-								4			
QDAH0402				Tanytarsus barbitarsis					05					45	22	216
QDAH0410				Tanytarsus fuscithorax/semibarbitarsus	40	214			25	0.40	296	31	05	15	<u> </u>	\vdash
QDAI0408				Chironomus occidentalis					549	649	172	15	25	68	<u> </u>	$ \longrightarrow $
QDAI04A0				Chironomus aff. alternans (V24)	05.4	000			200	004	100	1010		9		\vdash
QDAI0611 QDAI0701				Dicrotendipes sp. (2 species?) Kiefferulus intertinctus	254	909			330	284 42	123	1919		40		┥──┤
QDAI0701 QDAI0703	1			Kiefferulus intertinctus Kiefferulus martini	+				8	42					 	┝──┤
QDAI0703 QDAI0804				Polypedilum nubifer	+				39 576	200	2831	77				
QDAI0804 QDAI08A1				Polypedilum nubiler Polypedilum nr vespertinus (M2)	+				5/6	200	2831	31	4	31		┝──┤
QDAI08A1 QDAI1901					+				17	10	123	31	4	31		$ \longrightarrow $
QDAI1901 QDAI2201				Cryptochironomus griseidorsum Cladopelma curtivalva	+	3207	254	11599	17	10	123	31	73	3 120		$ \longrightarrow $
QUAILLUI	1		1	oladopolitia cultivalva	1	3201	204	11099		L	1	I	13	120	1	L

	October 2009 (**	Hemiptera (true bugs) Corixidae Diaprepocoris barycephala		Ewans Lake	Station Lake	Station Lake	Wheatfield Lake	Wheatfield Lake	Woodie Lake	Woodie Lake	Windabout Lake	Windabout Lake	Lake Warden	Lake Warden		
National Code	Major group	Subgroup	Family	Lowest level of identification	Ewa_1	Ewa_2	Sta_1	Sta_2	Whe_1	Whe_2	Woo_1	Woo_2	Win_1	Win_2	War_1	War_2
QH650101		Hemiptera (true bugs)	Corixidae	Diaprepocoris barycephala							2	5		1		
QH650199				Diaprepocoris sp. (juveniles)										1		
QH650502				Micronecta robusta					28	7	2					
QH659999				Corixidae (juveniles)							1	1		1		
QH670401			Notonectidae	Anisops thienemanni							1					
QH670499				Anisops sp. (juveniles or females)							2					
QH679999				Notonectidae (juveniles)					1***			2				
QL9999A7		Lepidoptera (moth larvae)	-	Lepidoptera (non-Pyralidae)		1										
QO050102		Odonata (damselflies	Lestidae	Austrolestes annulosus	1	2		2								
QO050105				Austrolestes io						16						
QO050199				Austrolestes sp. (early instars)					4							1
QO999998				Epiproctophora (=Anisoptera)							5***					1
QT250504		Trichoptera (caddisflies)	Leptoceridae	Notalina spira					33		3					1
QT250799				Oecetis sp.										1		1
QT250903				Symphitoneuria wheeleri	1		6***	1								
QT259999				Leptoceridae (early instars)									1	_		

	Suite	
	Neridup Suite	•
WRPUUI	Neridup Suite	A
		В
		С
		D
		E
WRP002	Bandy Creek Suite	А
		В
		С
		D
		E
WRP003	Ewens Lake	A B C D E A B C D E A A A A A B C C A A B C C A B C C A B C C A B C C A B C C C A B C C C C C C C C C C C C C
WRP004	Mullet Lake	А
WRP005	Station Lake	A
		Δ
		B
		C
	Gun Club Suite	A
WRP007	Lake Wheatfield	A
		В
		С
		D
		E
WRP008	North Wheatfield Suite	A
		В
		C
WRP009	Woodie Lake Suite	Δ
		B
		E
		F
		G
WRP010	Windabout Suite	A
		В
		С
		D
		E
		F
WRP011	North Windabout Suite	A B C D E F A A B C D E C D E C D E C D E C D E C D E C D E C C E C C E C C C E C C C C
WRP012	Six Mile Hill Suite	A
		B
		Ĕ
WRP013	Lake Warden Suite	A
		B
		С
		D
1		E

WRP015	Pink Lake	А
WRP016	Lake Gore Suite	А
WRP017	Carbul Lakes	А
		В
WRP019	Qualilup Lake	А
		В
WRP020	Qualilup-Gore Flowthrough	А

southern wetland north-eastern wetland large western wetland north-western wetland north-eastern wetland south-western wetland central north wetland north-eastern wetland central north wetland north-western wetland central north wetland main lake and connected wetlands main lake a dry wetland to south-west of main lake - dry north and east of Gun Club main lake and Wheatfield-Woodie channel satellite wetland 1 satellite wetland 2 wetland north of Wheatfield-Woodie Channel second wetland north-west of Wheatfield-Woodie channel western wetland middle wetland south-eastern satellite paired northern satellite Woodie-Windabout channel wetland at Woodie Lake carpark long satellite wetland between Windabout and Woodie Tranquil Road satellite main wetland south-eastern satellite satellite south of eastern bay satellite south of eastern bay satellite south of eastern bay satellite south of eastern bay satellite ast of north-western bay satellite south of eastern bay satellite south of eastern bay satellite ast of north-western bay satellite ast of north-western bay satellite ast of north-western bay entire complex south-eastern wetland middle long wetland middle long wetland middle long wetland middle round	Subsite
north-eastern wetland large western wetland central north wetland north-eastern wetland south-western wetland south-western wetland central north wetland north-eastern wetland main lake and connected wetlands main lake ofly elongate wetland to south-west of main lake elongate wetland to south-west of main lake elongate wetland to south-west of main lake -dry wetland to south-east of main lake - dry north and east of Gun Club main lake and Wheatfield-Woodie channel satellite wetland 1 satellite wetland 2 wetland north of Wheatfield-Woodie Channel second wetland north-west of Wheatfield-Woodie channel western wetland main wetland south-eastern satellite paired northern satellite paired northern satellite paired northern satellite paired northern satellite south of south-western bay satellite south of north-western bay satellite south of north-western bay satellite south of north-western bay satellite ast of north-western bay satellite	southern wetland
large western wetland central north wetland north-western wetland south-western wetland north-eastern wetland north-eastern wetland north-western wetland main lake and connected wetlands main lake and protect west of main lake elongate wetland to south-west of main lake -dry wetland to south-east of main lake -dry metland to south-east of main lake - dry north and east of Gun Club main lake and Wheatfield-Woodie channel satellite wetland 1 satellite wetland 2 wetland north of Wheatfield-Woodie Channel second wetland north-west of Wheatfield-Woodie channel western wetland middle wetland south-eastern satellite paired norther satellite paired norther satellite paired norther satellite paired norther satellite paired norther satellite paired norther satellite south-eastern satellite satellite wetland between Windabout and Woodie Tranquil Road satellite main wetland south-eastern satellite satellite south of forth-western bay satellite south of north-western bay satellite south of north-western bay satellite ast of north-western bay satell	
central north wetland north-western wetland north-eastern wetland north-eastern wetland central north wetland central north wetland north-western wetland central north wetland main lake and connected wetlands main lake and wetland to south-west of main lake -dry wetland to south-east of main lake wetland to south-east of main lake - dry north and east of Gun Club main lake and Wheatfield-Woodie channel satellite wetland 1 satellite wetland 1 satellite wetland 2 wetland north of Wheatfield-Woodie Channel second wetland north-west of Wheatfield-Woodie channel western wetland main wetland eastern wetland main wetland south-eastern satellite Woodie-Windabout channel wetland at Woodie Lake carpark long satellite wetland between Windabout and Woodie Tranquil Road satellite main wetland south-eastern satellite satellite south of eastern bay satellite south of eastern bay satellite east of north-western bay satellite east of north-western bay satellite north of south-western bay satellite north of south-western bay satellite north wetland middle long wetland middle long wetland middle long wetland middle long wetland middle long wetland main lake open satellite wetland near boat ramp south-west satellite	
north-western wetland north-eastern wetland south-western wetland north-eastern wetland north-western wetland north-western wetland main lake and connected wetlands main lake (orthy) elongate wetland to south-west of main lake elongate wetland to south-west of main lake - dry wetland to south-east of main lake - dry north and east of Gun Club main lake and Wheatfield-Woodie channel satellite wetland 1 satellite wetland 2 wetland north of Wheatfield-Woodie Channel second wetland north-west of Wheatfield-Woodie channel western wetland middle wetland eastern satellite woodie-Windabout channel south-eastern satellite Woodie-Windabout channel satellite wetland d south-eastern satellite Woodie-Windabout channel wetland at Woodie Lake carpark long satellite wetland between Windabout and Woodie Tranqui Road satellite satellite south of feastern bay satellite south of feastern bay satellite south of feastern bay satellite south of north-western bay satellite north of south-western bay satellite north of south-western bay satellite south of north-western bay satellite north of south-western bay satellite north of north-western bay satellite north of north-western bay south-reastern wetland middle nong wetland middle nong wetland middle nong wetland main lake open satellite	
north-eastern wetland south-western wetland central north wetland main lake and connected wetlands main lake and connected wetlands wetland to south-west of main lake elongate wetland to south-west of main lake -dry wetland to south-east of main lake -dry morth and east of Gun Club main lake and Wheatfield-Woodie channel satellite wetland 1 satellite wetland 1 satellite wetland 2 wetland north of Wheatfield-Woodie Channel second wetland north-west of Wheatfield-Woodie channel western wetland middle wetland south-eastern satellite Woodie-Windabout channel wetland at Woodie Lake carpark long satellite wetland between Windabout and Woodie Tranquil Road satellite satellite south of eastern bay satellite south of north-western bay satellite south of outh-western bay satellite south of outh-western bay satellite south of wetland main wetland south-eastern wetland south-eastern wetland central south wetland middle long wetland middle nouth wetland middle round wetland middle round wetland middle nouth extern bay	
south-western wetland north-eastern wetland central north wetland main lake and connected wetlands main lake and connected wetlands wetland to south-west of main lake elongate wetland to south-west of main lake -dry wetland to south-east of main lake - dry north and east of Gun Club main lake and Wheatfield-Woodie channel satellite wetland 1 satellite wetland 2 wetland north of Wheatfield-Woodie Channel second wetland north-west of Wheatfield-Woodie channel western wetland middle wetland south-eastern satellite paired norther satellite paired norther satellite paired norther satellite paired norther satellite paired norther satellite south-eastern satellite satellite wetland between Windabout and Woodie Tranquil Road satellite main wetland south-eastern satellite satellite south of eastern bay satellite south of orth-western bay satellite south of north-western bay satellite south of north-western bay satellite north of south-western bay satellite north of north-western bay satellite north of north-western bay satellite north of north-western bay satellite north of north-western bay satellite north wetland middle round wetlan	
north-eastern wetland central north wetland main lake and connected wetlands main lake - dry elongate wetland to south-west of main lake elongate wetland to south-west of main lake - dry wetland to south-east of main lake - dry north and east of Gun Club main lake and Wheatfield-Woodie channel satellite wetland 1 satellite wetland 2 wetland north of Wheatfield-Woodie Channel second wetland north-west of Wheatfield-Woodie channel western wetland middle wetland south-eastern satellite paired norther satellite paired norther satellite paired norther satellite paired northern satellite Woodie-Windabout channel wetland at Woodie Lake carpark long satellite wetland between Windabout and Woodie Tranquil Road satellite main wetland south-eastern satellite satellite south of eastern bay satellite south of eastern bay satellite south of north-western bay satellite south of north-western bay satellite north of south-western bay satellite north of wetland south-eastern wetland central south wetland middle long wetland middle long wetland middle long wetland middle round wetland middle round wetland middle round wetland middle round wetland middle round wetland min lake open satellite south-west satellite south-west satellite	
central north wetland north-western wetland main lake and connected wetlands main lake and connected wetlands main lake and connected wetlands main lake and connected wetlands main lake and connected wetlands elongate wetland to south-west of main lake elongate wetland to south-west of main lake elongate wetland to south-west of main lake -dry wetland to south-east of main lake wetland to south-east of main lake - dry north and east of Gun Club main lake and Wheatfield-Woodie channel satellite wetland 1 satellite wetland 1 satellite wetland 2 wetland north of Wheatfield-Woodie Channel second wetland north-west of Wheatfield-Woodie channel western wetland main wetland eastern wetland main wetland south-eastern satellite paired northern satellite Woodie-Windabout channel wetland at Woodie Lake carpark long satellite wetland between Windabout and Woodie Tranquil Road satellite main wetland south-eastern satellite satellite south of north-western bay satellite north of south-western bay satellite north of south-western bay satellite south of north-western bay satellite south of north-western bay satellite north of south-western bay satellite south of north-western bay satellite south of north-western bay satellite north of south-western bay satellite ourth of south-western bay satellite north of north-western bay satellite north of south-western bay satellite north of south-western bay satellite north of south-western bay satellite north of north-western bay south-western wetland middle nog wetland middl	
north-western wetland main lake and connected wetlands main lake and vester of main lake elongate wetland to south-west of main lake - dry wetland to south-east of main lake wetland to south-east of main lake - dry north and east of Gun Club main lake and Wheatfield-Woodie channel satellite wetland 1 satellite wetland 2 wetland north of Wheatfield-Woodie Channel second wetland north-west of Wheatfield-Woodie channel western wetland middle wetland eastern wetland main wetland south-eastern satellite paired northern satellite Woodie-Windabout channel wetland at Woodie Lake carpark long satellite wetland between Windabout and Woodie Tranquil Road satellite main wetland south-eastern satellite satellite south of eastern bay satellite south of north-western bay satellite complex south-eastern wetland central south wetland middle long wetland middle round w	
main lake and connected wetlands main lake and connected wetlands main lake and connected wetlands main lake - dry elongate wetland to south-west of main lake -dry wetland to south-east of main lake -dry wetland to south-east of main lake - dry north and east of Gun Club main lake and Wheatfield-Woodie channel satellite wetland 1 satellite wetland 2 wetland north of Wheatfield-Woodie Channel second wetland north-west of Wheatfield-Woodie channel second wetland north-west of Wheatfield-Woodie channel western wetland middle wetland eastern wetland south-eastern satellite Woodie-Windabout channel wetland at Woodie Lake carpark long satellite wetland between Windabout and Woodie Tranquil Road satellite main wetland south-eastern satellite satellite south of eastern bay satellite south of north-western bay satellite astern wetland central south wetland middle long wetland middle long wetland middle long wetland middle round wetland middle long wetland middle north-meastern bay south-western wetland central south wetland middle long wetland middle north-meastern bay south-western satellite south-western satellite	
main lake and connected wetlands main lake main lake - dry elongate wetland to south-west of main lake elongate wetland to south-west of main lake - dry wetland to south-east of main lake - dry north and east of Gun Club main lake and Wheatfield-Woodie channel satellite wetland 1 satellite wetland 2 wetland north of Wheatfield-Woodie Channel second wetland north-west of Wheatfield-Woodie channel western wetland main wetland eastern wetland south-eastern satellite paired northern satellite Woodie-Windabout channel wetland at Woodie Lake carpark long satellite wetland between Windabout and Woodie Tranquil Road satellite satellite south of eastern bay satellite south of north-western bay satellite south of north-western bay satellite ast of north-eastern bay satellite astern wetland south-eastern wetland south-eastern wetland south-eastern wetland south-eastern satellite main wetland south-eastern satellite satellite south of north-western bay satellite north of south-western bay satellite north of south-western bay satellite ast of north-eastern bay satellite ast of north-western bay south-western wetland middle long wetland middle long wetland mian lake open satellite south-west satellite	
main lake main lake - dry elongate wetland to south-west of main lake elongate wetland to south-west of main lake - dry wetland to south-east of main lake - dry north and east of Gun Club main lake and Wheatfield-Woodie channel satellite wetland 1 satellite wetland 2 wetland north of Wheatfield-Woodie Channel second wetland north-west of Wheatfield-Woodie channel western wetland middle wetland eastern wetland south-eastern satellite paired northern satellite Woodie-Windabout channel wetland at Woodie Lake carpark long satellite wetland south-eastern satellite main wetland south-eastern satellite satellite south of eastern bay satellite south of eastern bay satellite south of north-western bay satellite ast of north-eastern bay satellite ast of north-eastern bay satellite astern wetland south-western wetland south-eastern wetland south-eastern wetland south-eastern wetland south-eastern satellite satellite south of north-western bay satellite north of south-western bay satellite ast of north-eastern bay entire complex south-western wetland central south wetland middle long wetland middle round wetland mian lake open satellite wetland long wetland near boat ramp southern satellite south-west satellite	
main lake - dry elongate wetland to south-west of main lake elongate wetland to south-west of main lake - dry wetland to south-east of main lake - dry north and east of Gun Club main lake and Wheatfield-Woodie channel satellite wetland 1 satellite wetland 2 wetland north of Wheatfield-Woodie Channel second wetland north-west of Wheatfield-Woodie channel western wetland middle wetland eastern wetland main vetland south-eastern satellite Woodie-Windabout channel wettand at Woodie Lake carpark long satellite wetland between Windabout and Woodie Tranquil Road satellite main wetland south-eastern satellite satellite south of eastern bay satellite south of north-western bay satellite on the fastern bay satellite south of north-western bay satellite north of south-western bay satellite north of south-western bay satellite south wetland central south wetland middle long wetland middle long wetland middle round	
elongate wetland to south-west of main lake elongate wetland to south-west of main lake -dry wetland to south-east of main lake - dry north and east of Gun Club main lake and Wheatfield-Woodie channel satellite wetland 1 satellite wetland 2 wetland north of Wheatfield-Woodie Channel second wetland north-west of Wheatfield-Woodie channel western wetland middle wetland eastern wetland main wetland south-eastern satellite Woodie-Windabout channel wetland at Woodie Lake carpark long satellite wetland between Windabout and Woodie Tranquil Road satellite satellite south of eastern bay satellite south of south-western bay satellite south of south-western bay satellite south of north-western bay satellite ast of north-eastern bay satellite ast of north-eastern bay satellite astern wetland south-eastern wetland south-eastern satellite satellite south of north-western bay satellite south of north-western bay satellite ast of north-eastern bay satellite ast of north-eastern bay satellite ast of north-western bay satellite ong wetland middle long wetland middle long wetland middle long wetland middle round wetland mi	
elongate wetland to south-west of main lake -dry wetland to south-east of main lake wetland to south-east of main lake - dry north and east of Gun Club main lake and Wheatfield-Woodie channel satellite wetland 1 satellite wetland 1 satellite wetland 2 wetland north of Wheatfield-Woodie Channel second wetland north-west of Wheatfield-Woodie channel western wetland middle wetland eastern wetland main wetland south-eastern satellite paired northern satellite Woodie-Windabout channel wetland at Woodie Lake carpark long satellite wetland between Windabout and Woodie Tranquil Road satellite satellite south of eastern bay satellite south of eastern bay satellite south of north-western bay satellite south of north-western bay satellite south of north-western bay satellite ast of north-eastern bay satellite ast of north-eastern bay satellite wetland middle long wetland middle long wetland middle round wetland ing wetland middle round wetland middle north of sout ramp south-reastern satellite south-western wetland middle round wetland middle round wetland middle round wetland middle round wetland middle round wetland ing wetland near boat ramp southern satellite south-west satellite	
wetland to south-east of main lake wetland to south-east of main lake - dry north and east of Gun Club main lake and Wheatfield-Woodie channel satellite wetland 1 satellite wetland 2 wetland north of Wheatfield-Woodie Channel second wetland north-west of Wheatfield-Woodie channel western wetland eastern wetland main wetland south-eastern satellite paired northern satellite Woodie-Windabout channel wetland at Woodie Lake carpark long satellite wetland between Windabout and Woodie Tranquil Road satellite main wetland south-eastern satellite main wetland south-eastern satellite main wetland south-eastern bay satellite south of eastern bay satellite south of eastern bay satellite south of north-western bay satellite ast of north-eastern bay satellite east of north-eastern bay south-eastern wetland central south wetland middle long wetland middle long wetland middle round wetland middle round wetland ing wetland long wetland near boat ramp south-re satellite south-west satellite	
wetland to south-east of main lake - dry north and east of Gun Club main lake and Wheatfield-Woodie channel satellite wetland 1 satellite wetland 2 wetland north of Wheatfield-Woodie Channel second wetland north-west of Wheatfield-Woodie channel western wetland middle wetland eastern wetland main wetland south-eastern satellite Woodie-Windabout channel wetland at Woodie Lake carpark long satellite wetland between Windabout and Woodie Tranquil Road satellite main wetland south-eastern satellite satellite south of eastern bay satellite south of eastern bay satellite south of north-western bay satellite south of north-western bay satellite east of north-eastern bay satellite east of north-eastern bay satellite complex south-eastern wetland central south wetland middle long wetland middle long wetland main lake open satellite wetland long wetland near boat ramp south-west satellite south-west satellite	
north and east of Gun Club main lake and Wheatfield-Woodie channel satellite wetland 1 satellite wetland 2 wetland north of Wheatfield-Woodie Channel second wetland north-west of Wheatfield-Woodie channel western wetland middle wetland eastern wetland main wetland south-eastern satellite Woodie-Windabout channel wetland at Woodie Lake carpark long satellite wetland between Windabout and Woodie Tranquil Road satellite main wetland south-eastern satellite satellite south of eastern bay satellite south of eastern bay satellite south of eastern bay satellite south of north-western bay satellite east of north-eastern bay satellite east of north-eastern bay central south wetland middle long wetland middle long wetland middle long wetland middle north metland middle north wetland middle north wetland middle north metland middle north wetland middle north metland middle north metland metl	
main lake and Wheatfield-Woodie channel satellite wetland 1 satellite wetland 2 wetland north of Wheatfield-Woodie Channel second wetland north-west of Wheatfield-Woodie channel western wetland middle wetland eastern wetland south-eastern satellite Woodie-Windabout channel wetland at Woodie Lake carpark long satellite wetland between Windabout and Woodie Tranquil Road satellite main wetland south-eastern satellite satellite south of eastern bay satellite south of eastern bay satellite east of north-western bay satellite east of north-western bay satellite east of north-eastern bay satellite complex south-eastern wetland central south wetland middle long wetland middle long wetland middle round wetland middle round wetland middle round wetland middle round wetland middle round wetland middle round wetland middle near boat ramp south-west satellite south-west satellite	, ,
satellite wetland 1 satellite wetland 2 wetland north of Wheatfield-Woodie Channel second wetland north-west of Wheatfield-Woodie channel western wetland middle wetland eastern wetland south-eastern satellite paired northern satellite Woodie-Windabout channel wetland at Woodie Lake carpark long satellite wetland between Windabout and Woodie Tranqui Road satellite main wetland south-eastern satellite satellite south of eastern bay satellite south of eastern bay satellite south of eastern bay satellite east of north-western bay satellite east of north-western bay satellite east of north-eastern bay satellite complex south-eastern wetland central south wetland middle long wetland middle round wetland main lake open satellite wetland long wetland near boat ramp south-west satellite	
satellite wetland 2 wetland north of Wheatfield-Woodie Channel second wetland north-west of Wheatfield-Woodie channel western wetland middle wetland eastern wetland south-eastern satellite paired northern satellite Woodie-Windabout channel wetland at Woodie Lake carpark long satellite wetland between Windabout and Woodie Tranquil Road satellite main wetland south-eastern satellite satellite south of eastern bay satellite south of eastern bay satellite north of south-western bay satellite east of north-eastern bay satellite east of north-eastern bay south-eastern wetland central south wetland middle long wetland middle long wetland middle round wetland middle round wetland middle round wetland middle nog wetland middle wetland nog wetland near boat ramp south-west satellite	
wetland north of Wheatfield-Woodie Channel second wetland north-west of Wheatfield-Woodie channel western wetland middle wetland eastern wetland south-eastern satellite paired northern satellite Woodie-Windabout channel wetland at Woodie Lake carpark long satellite wetland between Windabout and Woodie Tranquil Road satellite main wetland south-eastern satellite satellite south of eastern bay satellite south of eastern bay satellite south of eastern bay satellite east of north-western bay entire complex south-eastern wetland central south wetland middle long wetland middle round wetland mid le round wetland main lake open satellite wetland long wetland near boat ramp southern satellite south-west satellite	satellite wetland 1
second wetland north-west of Wheatfield-Woodie channel western wetland middle wetland eastern wetland main wetland south-eastern satellite paired northern satellite Woodie-Windabout channel wetland at Woodie Lake carpark long satellite wetland between Windabout and Woodie Tranquil Road satellite main wetland south-eastern satellite satellite south of eastern bay satellite south of eastern bay satellite south of north-western bay satellite east of north-eastern bay entire complex south-eastern wetland south-western wetland central south wetland middle long wetland middle round wetland main lake open satellite wetland long wetland near boat ramp south-west satellite	satellite wetland 2
western wetland middle wetland eastern wetland main wetland south-eastern satellite paired northern satellite Woodie-Windabout channel wetland at Woodie Lake carpark long satellite wetland between Windabout and Woodie Tranquil Road satellite main wetland south-eastern satellite satellite south of eastern bay satellite south of eastern bay satellite south of north-western bay satellite east of north-eastern bay satellite east of north-eastern bay entire complex south-eastern wetland central south wetland middle long wetland middle round wetland main lake open satellite wetland long wetland near boat ramp south-west satellite	wetland north of Wheatfield-Woodie Channel
middle wetland eastern wetland main wetland south-eastern satellite paired northern satellite Woodie-Windabout channel wetland at Woodie Lake carpark long satellite wetland between Windabout and Woodie Tranquil Road satellite main wetland south-eastern satellite satellite south of eastern bay satellite south of eastern bay satellite north of south-western bay satellite east of north-western bay satellite east of north-eastern bay entire complex south-eastern wetland south-western wetland central south wetland middle long wetland middle round wetland main lake open satellite wetland long wetland near boat ramp southern satellite south-west satellite	second wetland north-west of Wheatfield-Woodie channel
eastern wetland main wetland south-eastern satellite paired northern satellite Woodie-Windabout channel wetland at Woodie Lake carpark long satellite wetland between Windabout and Woodie Tranquil Road satellite main wetland south-eastern satellite satellite south of eastern bay satellite south of eastern bay satellite north of south-western bay satellite east of north-western bay satellite east of north-eastern bay entire complex south-eastern wetland south-western wetland central south wetland middle long wetland middle round wetland main lake open satellite wetland long wetland near boat ramp south-west satellite	western wetland
main wetland south-eastern satellite paired northern satellite Woodie-Windabout channel wetland at Woodie Lake carpark long satellite wetland between Windabout and Woodie Tranquil Road satellite main wetland south-eastern satellite satellite south of eastern bay satellite south of eastern bay satellite north of south-western bay satellite east of north-western bay satellite east of north-eastern bay entire complex south-eastern wetland south-western wetland central south wetland middle long wetland middle round wetland main lake open satellite wetland long wetland near boat ramp south-west satellite	middle wetland
south-eastern satellite paired northern satellite Woodie-Windabout channel wetland at Woodie Lake carpark long satellite wetland between Windabout and Woodie Tranquil Road satellite main wetland south-eastern satellite satellite south of eastern bay satellite north of south-western bay satellite east of north-western bay satellite east of north-eastern bay entire complex south-eastern wetland south-western wetland central south wetland middle long wetland middle round wetland main lake open satellite wetland long wetland near boat ramp southern satellite	eastern wetland
paired northern satellite Woodie-Windabout channel wetland at Woodie Lake carpark long satellite wetland between Windabout and Woodie Tranquil Road satellite main wetland south-eastern satellite satellite south of eastern bay satellite south of eastern bay satellite north of south-western bay satellite east of north-western bay satellite east of north-eastern bay entire complex south-eastern wetland south-western wetland central south wetland middle long wetland middle round wetland main lake open satellite wetland long wetland near boat ramp south-west satellite	main wetland
Woodie-Windabout channel wetland at Woodie Lake carpark long satellite wetland between Windabout and Woodie Tranquil Road satellite main wetland south-eastern satellite satellite south of eastern bay satellite north of south-western bay satellite south of north-western bay satellite east of north-eastern bay entire complex south-eastern wetland south-western wetland central south wetland middle long wetland middle round wetland main lake open satellite wetland long wetland near boat ramp south-west satellite	south-eastern satellite
Woodie-Windabout channel wetland at Woodie Lake carpark long satellite wetland between Windabout and Woodie Tranquil Road satellite main wetland south-eastern satellite satellite south of eastern bay satellite north of south-western bay satellite south of north-western bay satellite east of north-eastern bay entire complex south-eastern wetland south-western wetland central south wetland middle long wetland middle round wetland main lake open satellite wetland long wetland near boat ramp south-west satellite	paired northern satellite
long satellite wetland between Windabout and Woodie Tranquil Road satellite main wetland south-eastern satellite satellite south of eastern bay satellite north of south-western bay satellite east of north-western bay satellite east of north-eastern bay entire complex south-eastern wetland south-western wetland central south wetland middle long wetland middle round wetland main lake open satellite wetland long wetland near boat ramp south-west satellite	
long satellite wetland between Windabout and Woodie Tranquil Road satellite main wetland south-eastern satellite satellite south of eastern bay satellite north of south-western bay satellite east of north-western bay satellite east of north-eastern bay entire complex south-eastern wetland south-western wetland central south wetland middle long wetland middle round wetland main lake open satellite wetland long wetland near boat ramp south-west satellite	
Tranquil Road satellite main wetland south-eastern satellite satellite south of eastern bay satellite north of south-western bay satellite south of north-western bay satellite east of north-eastern bay entire complex south-eastern wetland south-western wetland central south wetland middle long wetland middle round wetland main lake open satellite wetland long wetland near boat ramp south-west satellite	
main wetland south-eastern satellite satellite south of eastern bay satellite north of south-western bay satellite east of north-western bay entire complex south-eastern wetland south-western wetland central south wetland middle long wetland middle round wetland main lake open satellite wetland long wetland near boat ramp south-west satellite	-
south-eastern satellite satellite south of eastern bay satellite north of south-western bay satellite south of north-western bay satellite east of north-eastern bay entire complex south-eastern wetland south-western wetland central south wetland middle long wetland middle round wetland main lake open satellite wetland long wetland near boat ramp southern satellite south-west satellite	•
satellite south of eastern bay satellite north of south-western bay satellite south of north-western bay satellite east of north-eastern bay entire complex south-eastern wetland south-western wetland central south wetland middle long wetland middle round wetland main lake open satellite wetland long wetland near boat ramp southern satellite south-west satellite	
satellite north of south-western bay satellite south of north-western bay satellite east of north-eastern bay entire complex south-eastern wetland south-western wetland central south wetland middle long wetland middle round wetland main lake open satellite wetland long wetland near boat ramp southern satellite south-west satellite	
satelite south of north-western bay satellite east of north-eastern bay entire complex south-eastern wetland south-western wetland central south wetland middle long wetland middle round wetland main lake open satellite wetland long wetland near boat ramp southern satellite south-west satellite	, ,
satellite east of north-eastern bay entire complex south-eastern wetland south-western wetland central south wetland middle long wetland middle round wetland main lake open satellite wetland long wetland near boat ramp southern satellite south-west satellite	· · · · · · · · · · · · · · · · · · ·
entire complex south-eastern wetland south-western wetland central south wetland middle long wetland middle round wetland main lake open satellite wetland long wetland near boat ramp southern satellite south-west satellite	
south-eastern wetland south-western wetland central south wetland middle long wetland middle round wetland main lake open satellite wetland long wetland near boat ramp southern satellite south-west satellite	
south-western wetland central south wetland middle long wetland middle round wetland main lake open satellite wetland long wetland near boat ramp southern satellite south-west satellite	•
central south wetland middle long wetland middle round wetland main lake open satellite wetland long wetland near boat ramp southern satellite south-west satellite	
middle long wetland middle round wetland main lake open satellite wetland long wetland near boat ramp southern satellite south-west satellite	
middle round wetland main lake open satellite wetland long wetland near boat ramp southern satellite south-west satellite	
main lake open satellite wetland long wetland near boat ramp southern satellite south-west satellite	
open satellite wetland long wetland near boat ramp southern satellite south-west satellite	
long wetland near boat ramp southern satellite south-west satellite	
southern satellite south-west satellite	•
south-west satellite	
area east of rail line	south-west satellite
	area east of rail line

main wetland and fringing wetlands including eastern channel
north
south
main lake
Satellite Lake east of Channel Entrance
series of channels and associated wetlands

	Warden	wetlands						
	Nov-09	Jen wetlands Feb-10 3615 420 330 229 2 301 1373 131 0 6401						
Anseriformes (Ducks Geese and Swans)	7557	3615						
Podicipediformes (Grebes)	447	420						
Pelecaniformes (Cormorants and Pelicans)	123	330						
Ciconiiformes (Herons, Egrets, Ibises and Spoonbills)	253	229						
Falconiformes (Raptors)	5	2						
Gruiformes (Crakes and Hens)	410	301						
Charadriiformes (Waders)	930	1373						
Charadriiformes (Gulls and Terns)	182	131						
Coraciiformes (Kingfishers)	1	0						
Totals	9908	6401						

Abundan	ce 2009/10		
Gore-Qualli	lup wetlands	All we	tlands
Nov-09	Feb-10	Nov-09	Feb-10
5132	3039	12689	6654
664	1511	1111	1931
680	1482	803	1812
162	262	415	491
1	1	6	3
0	0	410	301
1169	2403	2099	3776
103	180	285	311
0	0	1	0
7911	8878	17819	15279

	round counts of 5 for 2009/10	Suite	Neridup Suite (WRP001)	Suite	Neridup Suite (WRP001)	Suite	Bandy Creek Complex (WRP002)		Bandy Creek Complex (WRP002)	andy Creek	Ewans Lake (WRP003)	Ewans Lake (WRP003)	Mullet Lake (WRP004)	Mullet Lake (WRP004)	Station Lake (WRP005)	Station Lake (WRP005)	Station Lake (WRP005)	- 1-	ake (WRP005)	Gun Club Suite (WRP006)	Gun Club Suite (WRP006)	Lake Wheatfield Suite (WRP007)		Lake Wheatfield Suite (WRP007)			North Wheatfield Suite (WRP008)	North Wheatfield Suite (WRP008)														
		Wetland code				B 22/		-	D 19/	_		A /91	A	B 19/	B 22/				D E	E 22/0	A 19/	A 22/	A 19/	A /		A E	N		C 23/0		A A 24/(A 0 0 0						_	_	E 23/0		B 24/
		Date	19/11/2009		9002/11/91	22/02/2010	19/11/2009	22/02/2010	19/11/2009	22/02/2010	19/11/2009	PDC/LL/AL	2/02/2010	19/11/2009	2/02/2010	19/11/2009	/02/2010	19/11/2009	22/02/2010	22/02/2010 19/11/2009	19/11/2009	22/02/2010	19/11/2009	23/02/2010	20/11/2009	3/02/2010	20/11/2009	20/11/2009 23/02/2010	23/02/2010	19/11/2009	/02/2010	20/11/2009	23/02/2010	20/11/2009	20/11/2009	23/02/2010	20/11/2009	3/02/2010	21/11/2009	23/02/2010	20/11/2009	20/11/2009
ORDER	SPECIES	WA Fauna Census Cod			° °	, 0	°	0	9				, o	′ [©]	' °	°		9		0	0	0	°		0	8	ω	° °		°				9 0	, l @	, 0	0	0	9	0	υ u	0
	Blue-billed Duck	24328 OXYAUS												+		1			+																+							
Anseriformes (Ducks Geese and Swans)	Musk Duck	24319 BIZLOB																					107		2							7	1		4		1					
	Freckled Duck	24329 STINAE																					2		-								1									
	Black Swan	24322 CYGATR	46	6										7							234	4 15	280	8	446							10							110		1	
	Cape Barren Goose	24320 CERNOVGR	\neg											'							20			Ŭ	0																•	
	Australian Shelduck	24331 TADTAD	29									1(24							20	7 4	1405		298						2	70		1					15		1	
	Australian Wood Duck	24321 CHEJUB												27	·						20		1403		230							10		1							1	
	Pacific Black Duck	24316 ANASUP	48	8										46							61	28	660		104					9		22 2	20		30	n	5		25		2	
	Australasian Shoveler	24315 ANARHYRH	1												,						21				20								10			, I			25		2	
	Grey Teal	24312 ANAGRA	27	20										1							18				210					41			80		19				2			
	Chestnut Teal	24312 ANAGRA 24310 ANACAS	12											'							46		33		210					36			28		18	5			2			
	Pink-eared Duck	24310 ANACAS 24326 MALMEM	''	2																	40		33		29 82					30			16									
	Hardhead	24318 AYTAUS	_																						2							05 4	••									
Podicipediformes (Grebes)	Hoary-headed Grebe	24681 POLPOL	_																		62		120		2 70					38		8	54								32	
rouicipeulionnes (Grebes)	Great Crested Grebe	24001 POLPOL 25704 PODCRI	_																		63 2		129		70					30		2									32	
	Darter	25553 ANHMEL	_																				20 2									4										
Pelecaniformes (Cormorants	Little Pied Cormorant		1																			2	²										-									
and Pelicans)		25698 PHAMEL 24667 PHASUL	- '																		1	2											2								1	
	Little Black Cormorant		_											6							1	2	3										6								1	
	Great Cormorant	25697 PHACAR	_																													3										
	Australian Pelican	24648 PELCON	_																			6		10	4								1 7	1				1				
	White-faced Heron	24340 ARDNOV	_											4	1						2	9		18	4					2			'					1				
Ciconiiformes (Herons,	Nankeen Night Heron	25564 NYCCAL	_																				1																			
Egrets, Ibises and Spoonbills)		24337 ARDGARNI	_																						1							12									2	
	Great Egret	24336 ARDALBMO	_																		1		3		1					4			2								ა ე	
	Glossy Ibis	24843 PLEFAL	_																				1									3	_								3	
	Australian White Ibis	24844 THRMOL 24845 THRSPI	_											1									1										5								3	
	Straw-necked Ibis		_																				_									22 .									2	
Folgoniformer (Dentern)	Yellow-billed Spoonbill	24841 PLAFLA	_											1							1	1	5									26 4	43								3	
Falconiformes (Raptors)	White-bellied Sea-eagle	24293 FALSUB	_																													1									1	
	Swamp Harrier	24288 CIRAPP	_												1						1		$ ^{1}$									1									1	
Gruiformes (Crakes and	Spotless Crake	24771 PORTAB	_																		00		04		2							22 5	50		2		22					
Hens)	Eurasian Coot	24761 FULATRAU	_																		22		81	2(3)	2					2		33 5	50		23	0	22					
Charadriiformes (Waders,	Bar-tailed Godwit	30932 LIMLAP	_																			3(3)	1	3 ⁽³⁾																		
Gulls and Terns)	Marsh Sandpiper	24809 TRISTA	_	_											. .								1										2									
	Common Greenshank	24808 TRINEB	47	(39							1	30	1	19								· · ·	11									
	Common Sandpiper	24807 TRIHYP												12									1				15					1 !	5									
1	Red-necked Stint	24788 CALRUF												3		I						9	1	200						I												

	round counts of 5 for 2009/10		Suite	Neridup Suite (WRP001)	Neridup Suite (WRP001)	Neridup Suite (WRP001)		Neridun Suite (WRP001)	Neridup Suite (WKPUUT)	Suite	Suite	Suite	Bandy Creek Complex (WRP002)	Creek	Bandy Creek Complex (WRP002)	Creek Complex	Bandy Creek Complex (WRP002)	Bandy Creek Complex (WRP002)	Ewans Lake (WRP003)	Ewans Lake (WRP003)	Mullet Lake (WRP004)	Mullet Lake (WRP004)	Station Lake (WRP005)	Station Lake (WRP005)	Station Lake (WRP005)	Station Lake (WRP005)		Gun Club Suite (WRP006)	Gun Club Suite (WRP006)	Lake Wheatfield Suite (WRP007)	I ake Wheatfield Suite (WRP007)	Lake Wheatfield Suite (WRP007)	North Wheatfield Suite (WRP008)	North Wheatfield Suite (WRP008)										
			Wetland code	A	A				<u> </u>		<u>, Е</u>	E - N	A	A	в	B	c (E /	<u> </u>			4 /	N		N 1			A	A	A N	A	N									B
			Date	19/11/2009	2/02/2010	19/11/2009	2/02/2010	19/11/2009	2/02/2010	19/11/2009	22/02/2010	22/02/2010	19/11/2009	2/02/2010	19/11/2009	22/02/2010	19/11/2009	2/02/2010	19/11/2009	19/11/2009	2/02/2010	19/11/2009	2/02/2010	19/11/2009	23/02/2010	0/11/2009	23/02/2010	20/11/2009	23/02/2010	23/02/2010	19/11/2009	4/02/2010	20/11/2009	3/02/2010	20/11/2009	23/02/2010	20/11/2009	23/02/2010	20/11/2009	3/02/2010	21/11/2009	23/02/2010	20/11/2009	20/11/2009
ORDER	SPECIES	WA F	auna Census Code						<u> </u>		_ _													Ű		e				, 0						0				Ŭ				
	Pectoral Sandpiper	24786	CALMEL																																									
	Sharp-tailed Sandpiper	24779	CALACU																															3										
	Curlew Sandpiper	24784	CALFER																						3																			
	Black-winged Stilt	25734	НІМНІМ																															3										
	Banded Stilt	24774	CLALEU																				4		200	440																		
	Red-necked Avocet	24776	RECNOV																			2	39		47	198																		
	Grey Plover	24383	PLUSQU												5													4																
	Red-capped Plover	24377	CHARUF										1		3	2							4		40	6	3							4										
	Greater Sand Plover		CHALES	_																																								
	Black-fronted Dotterel	1	CHAMEL	_																														19	1								1	
	Hooded Plover		CHARUB	-																							11	1																
	Red-kneed Dotterel	1	ERYCIN	-																													1	3										
	Masked Lapwing (southern)	24385	VANMILNO	-																											2			5										
	Unidentified wader	-	-	-																													1											
	Silver Gull			-																														3										
	Pacific Gull		LARPAC	-																																								
	Caspian Tern		STECAS	-																					2																			
	Crested Tern		STEBER	-																																								
Coraciiformes (Kingfishers)	Whiskered Tern Sacred Kingfisher		STEHYB TODSAN																																									
		20049																				10	10			10													2		4	0		
			Species richness	8	0	0	0	0	0	0 (0 0	2	0	11	4	0	U	υΟ	0	0	18	16	15	9	16	2	3	υΙΟ	0	8	0	22	28	3	0	4	0	3	1	4	0	11 0	0
			Total abundance	454	0	0	0	0	0	0 (0 0	11	0	150	5	0	0	0 0	0	0	847	805	2732	537	1914	14	20	0 0	0	134	0	728	551	3	0	76	0	28	1 1	152	0	51 0	0

(1) Includes some counts on following day to account for overnight movement between Ewans Lake and Mullet Lake

- (2) not surveyed
- (3) possibly mis-identified Black-tailed Godwits

(4) possibly misidentified Sharp-tailed Sandpipers

Wetland code B C C A A B C C D D E E F A A B C C D D E E A A B C C D D E E A A B C C D D C C D D D D </th <th>A 11/22/2009 2 3 236</th>	A 11/22/2009 2 3 236
WA Fauna Consus Code V	2 3
Image: product of the state of the	2 3
24319 BIZLOB 1 2 1 1 1 2	3
24329 STINAE 7 1 27 1 1 1 1 1 1 1 1 1 1 1 1 1 1 1 <	
2432 CYGATR 7 2 7 4 5 7 1 27 1 27 1 27 1 27 1 27 1 27 1 27 1 27 1 27 1 27 1 27 1 27 1 27 1 27 1 27 1 27 1 27 1	236
2431 TADTAD 4 5 4 5 6 5 6 5 6 5 6 5 6 5 6 5 6 5 6 5 6 5 6 5 6 5 6 5 6 5 6 5 6 5 6 5 6 <td< td=""><td></td></td<>	
24321 CHEJUB ANASUP ANASUP ANASHYRH A A A C <t< td=""><td></td></t<>	
24316 ANASUP 6 15 3 96 27 4 5 12 12 12 14 6 12 12 16 16 16 12 16 <	2572
24312 ANAGRA 4 1 16 2 1 16 2 1 153 120 6 30 3 10 113 1 1 1 1 1 2 1 <td>2</td>	2
24310 ANACAS 4 2 5 14 4 9 178 2 1 2 4 23 24326 MALMEM 3 1 94 2 65 96 2 1 2 1 2 4 23 1 68 2 2 2 1 2 1 2 1 1 68 2 2 1 2 1 1 1 1 1 68 2 2 1 2 1 1 1 1 1 68 2 2 1 2 1	
24326 MALMEM 3 1 94 27 65 96 1 <td>23 14</td>	23 14
	14
24681 POLPOL 2 18 4 32 1 12 15 11 5 3 10 24 286 7 7	
	584
25704 PODCRI 25553 ANHMEL 6 2 6 2 2 2	1
25698 PHAMEL 3 1 1 4 1 12 1 2	5
2467 PHASUL 1 2 15 1 1 4 17 8 1	201
25697 PHACAR 1 1 1 1 1 24648 PELCON 1 157 157 157 157	9 26
24340 ARDNOV 3 1 7 25 1 1 2 8 3 15 25 2 2 5 1	15
25564 NYCCAL 1 12	
24337 ARDGARNI 1 24336 ARDALBMO 8 1 1	5
24843 PLEFAL	-
24844 THRMOL 4 3	
24845 THRSPI 48	
24293 FALSUB	
24288 CIRAPP	
24771 PORTAB 70 9 4 9 2 3 101 51 53 3 1 23 93	
24/01 POLATRAO 70 9 30932 LIMLAP 4 9 2 3 101 51 53 3 1 23 93	
24809 TRISTA 1	
24808 TRINEB 9 2 2 42 15 1 2 2 13 1 1 10 8 1 24907 TRINED 6 6 6 1	7
24807 TRIHYP 6 1 1 1 6 24788 CALRUF 3 6 66	5 56

	Suite	North Wheatfield Suite (WRP008)	North Wheatfield Suite (WRP008)	North Wheatfield Suite (WRP008)	Woodie Lake Suite (WRP009)		Woodie Lake Suite (WRP009)	Lake Suite	Woodie Lake Suite (WIE BOOD)	Woodie Lake Suite (WRP009) Woodie Lake Suite (WRP009)			Woodie Lake Suite (WRP009)	Lake	oodie Lake Suite	Woodie Lake Suite (WRP009)	Lake	Windabout Suite (WRP010)			Windabout Suite (WRP010)	Suite	Windabout Suite (WRP010)	Windabout Suite (WRP010)	North Windabout (WRP011)	North Windabout (WRP011)	Six Mile Hill Suite (WRP012)	Mile Hill Suite	Six Mile Hill Suite (WRP012)	Hill Suite	Six Mile Hill Suite (WRP012)	Six Mile Hill Suite (WRP012)	Lake Warden Suite (WRP013)	Lake Warden Suite (WRP013)		Lake Warden Suite (WRF013)	Lake Warden Suite (WRP013)	Warden	Lake Warden Suite (WRP013)	Burkenup Suite (WRP014)	Burkonun Suite (WRB014)	Pink Lake (WRP015)	Lake Gore and Dalyup Suites (WRP016 and WRP018)												
ŀ	Wetland code	B N		<u>с</u> А		<u> </u>	N							<u> </u>	F	<u> </u>		A				3 N				<u> </u>		F	F	A No	A N	A N	A N				יין כ אַ			NI	_	A	E ک			ठ या द	D N	D 2	E	E /					<u> </u>
WA Fa	Date una Census Code	24/02/2010	20/11/2009	24/02/2010	20/11/2009	23/02/2010	20/11/2009	3/02/2010	20/11/2009	23/02/2010	20/11/2009	23/02/2010	20/11/2009	20/11/02/20110	23/02/2010				20/11/2009	23/02/2010	20/11/2009	23/02/2010	20/11/2009	23/02/2010	20/11/2009	20/11/20040	23/02/2010	20/11/2009	23/02/2010	20/11/2009	24/02/2010	21/11/2009	24/02/2010	21/11/2009	24/02/2010	21/11/2009	24/02/2010	21/11/2009	4/02/2010	21/11/2009	21/11/2009		04/02/20110	21/11/2009	24/02/2010	24/02/2010	21/11/2009	24/02/2010	(2)	24/02/2010	21/11/2009	24/02/2010	21/11/2009	(2)	11/22/2009
24786 (CALMEL																			2 (4)												Γ																							
24779 0 24784 0		-													1												7				24	L																				4			1
25734 H			7																	16							9		3	27	24	L											2									47			3
24774 (Ŀ																							
24776 F 24383 F		-																																								2	15											2	215
24377 (1																													0																						9		12
25575 (CHALES					1																																																	
24373 (-	2		1	15				:	2				2	2				6				1			3			1													5									3	1		
24376 C 24379 E		1					1													1							1			4													4										1		
	VANMILNO	1																		3							3			8		Ŀ											1												
-		-																		c																																	10		F
24511 L 25638 L	LARNOVNO LARPAC	-				32													0	6																							9										10		5
24523 \$	STECAS]																																								1	9												
24522 \$		-																	1																																				
25643 S 25549 T	TODSAN	-																	60													Ŀ													1										
·										_						_	_														-		<u> </u>													_	-	_							
	Species richnes	-		0						0 9												_					2 14			16	-		0			4			0) 1:							0			11				23
	Total abundanc	e 82	100	0 4	40 1	51	1	0 2	234	0 5	57 1	81	2) 16	6 10	21	3 10)51 1	150	13	130	5	12	57 () (6 99	2	81	594	247	1	0	0	0	27	0	111	0	0) 11	9 17	63	3	0 7	8	0	0		2	68 3	345	100	0 4)02

Image:		Suite	Lake Gore and Dalyup Suites (WRP016 and WRP018)	Carbul Suite (WRP017)	Carbul Suite (WRP017)	Carbul Suite (WRP017)	Carbul Suite (WRP017)	Quallilup Lake (WRP019)	Quallilup Lake (WRP019)	Quallilup Lake (WRP019)	Quallilup Lake (WRP019)	Kubitch - Quallilup flow-through (WRP020)	Kubitch - Quallilup flow-through (WRP020)
Date No N					<u> </u>		<u> </u>		<u> </u>		<u> </u>		<u> </u>
24328 OXYAUS 126 126 126 126 126 126 126 127 142 24320 STINAE 320 2 2 166 12 24322 CYGATR 320 2 102 1913 7 24321 CHEJUB 2 62 102 1913 7 24316 ANASUP 2 18 2 17 18 24316 ANASUP 2 18 2 17 18 24316 ANARHYRH 2 18 2 117 18 24316 ANACAS 262 9 3 18 13 147 24326 MALMEM 22 9 3 18 13 147 24326 MALMEM 1427 4 7 18 10 42 25698 PHAMEL 10 42 20 947 33 200 24667 PHASUL 10 4 4 10 42 5 26697 PHACAR 4 8 11 24 1 7 74 25698 PHAMEL 1 <th></th> <th>Date</th> <th></th>		Date											
24319BIZLOB12612612612612612612612612624320CERNOVGR3202621021661224321CHEJUB26210217181724321CHEJUB2182171824315ANASUP21821813114724312ANAGRA1421821818181314724326MALMEM2624493181314724326MALMEM2621021810422569824667PHACAR104210423320024667PHACAR4877181104225698PHACAR482611241777425697PHACAR482611241777425697PHACAR482611241777425697PHACAR4826112411225524648PELCON4881124111225524648PELFAL11111111111111111111111111111	WA Fa												
24329 STINAE 320 2 2 4 16 12 24320 CERNOVGR 1365 62 102 1913 7 24321 CHEJUB 2 62 102 1913 7 24316 ANASUP 2 185 62 102 18 2 17 18 24316 ANASUP 2 18 2 18 2 18 609 24310 ANAGRA 142 18 2 18 13 147 24310 ANAGAS 262 9 3 18 13 147 24310 ANACAS 262 4 9 3 18 13 147 24326 MALMEM 2 9 3 18 13 147 24561 POLPOL 1427 7 18 10 42 25698 PHAMEL 142 26 11 20 97 25697 PHACAR 8 26 11 11 12 13 10 24667 PHASUL 10 48 11 24 1 7 7			ł										
24322 CYGATR 320 2 4 16 12 24320 CERNOYGR 1365 62 102 1913 7 24321 CHEJUB 2 62 102 17 18 24316 ANASUP 2 18 2 17 18 24316 ANARHYRH 2 18 2 17 18 24310 ANACAS 262 9 3 18 13 147 24310 ANACAS 262 9 3 18 13 147 24318 AYTAUS 2438 47 18 142 18 2 18 13 147 24661 POLPOL 1427 44 7 18 10 42 33 200 25698 PHAMEL 142 48 11 17 17 18 10 42 25697 PHACAR 48 26 11 24 1 7 74 25664 NYCCAL 48 11 24 1 7 74 24337 ARDGARNI 48 1 1 1 <			126									5	4
24320 CERNOVGR 1365 62 102 142 1913 7 24321 CHEJUB 2 124 12 12 12 12 12 13 13 24316 ANASUP 2 142 18 2 18 2 18 18 13 147 24312 ANAGRA 142 262 9 3 18 13 147 24326 MALMEM 262 9 3 18 13 147 24326 MALMEM 262 9 3 18 13 147 24326 MALMEM 2430 71 18 10 42 2553 10 42 33 200 24667 PHASUL 10 42 1 17 17 18 10 42 2569 33 200 43 266 40 44 40 40 41 40 42 5 5 5 5 5 5 5 5 66 40 41 4 4 4 4 4 4 4 4<	24329	STINAE											
24331 TADTAD1365621021111124321 CHEJUB221111111124315 ANARHYRH44411111111124312 ANAGRA1422624418211<	24322	CYGATR	320			2						16	12
24321 CHEJUB 2 1 <t< td=""><td>24320</td><td>CERNOVGR</td><td></td><td></td><td></td><td></td><td></td><td></td><td></td><td></td><td></td><td></td><td></td></t<>	24320	CERNOVGR											
24316 ANASUP 2 17 18 24315 ANARHYRH 142 18 2 123 609 24310 ANAGRA 142 18 2 18 18 2 123 609 24310 ANACAS 262 9 3 18 13 147 24326 MALMEM 42 48 47 10 42 10 42 24681 POLPOL 1427 7 18 10 42 33 200 25553 ANHMEL 10 7 18 11 24 1 22 947 25697 PHAKEL 10 48 26 66 40 24667 PHASUL 10 2 2 5 5 24648 PELCON 48 26 11 24 1 77 74 24336 ARDALBMO 48 48 48 11 24 1 77 74 24844 PLEFAL 1 1 1	24331	TADTAD	1365			62		102				1913	7
24315 ANARHYRH 24312 ANAGRA 142 24310 ANACAS 262 24310 ANACAS 262 24310 ANACAS 262 24313 AYTAUS 4 24314 AYTAUS 4 24681 POLPOL 1427 25553 ANHMEL 4 25698 PHAMEL 4 25697 PHACAR 4 24667 PHACAR 4 24648 PELCON 48 24336 ARDALBMO 8 24336 ARDALBMO 4 24843 PLEFAL 4 24844 THRMOL 4 24845 THRSPI 4 4 24844 THRMOL 4 4 4 24845 THRSPI 4 4	24321	CHEJUB											
24312 ANAGRA 142 18 2 18 13 147 24310 ANACAS 262 9 3 18 13 147 24326 MALMEM 1427 609 3 18 10 80 74 24681 POLPOL 1427 1427 7 18 10 80 74 25553 ANHMEL 1427 10 10 10 10 42 25698 PHAMEL 10 48 71 171 171 12 20 947 256697 PHACAR 48 26 26 4 2 5 24648 PELCON 48 26 1 77 18 1 77 74 24336 ARDALBMO 8 111 24 1 77 74 24843 PLEFAL 4 4 1 77 74 24845 THRSPI 4 4 4 1 3 19 24845 FHRSPI 4	24316	ANASUP	2						2			17	18
24310ANACAS26293181314724326MALMEM44 <td>24315</td> <td>ANARHYRH</td> <td></td>	24315	ANARHYRH											
24326 MALMEM 24318 AYTAUS 24681 POLPOL 25704 PODCRI 25553 ANHMEL 25698 PHAMEL 24667 PHASUL 10 71 25697 PHACAR 24648 PELCON 48 48 24336 ARDALMEM 24336 ARDALMEM 24340 ARDNOV 8 48 24337 ARDGARNI 24843 PLEFAL 24843 PLEFAL 24844 THRMOL 24845 THRSPI 24845 THRSPI 24844 THRMOL 24845 THRSPI 24844 THRMOL 24845 THRSPI 24844 THRMOL 24845 THRSPI 24846 THRSPI 24847 THRAPI 24805 TIRA 24805 TIRA 24805 TINEB 24805 TRINEB 2	24312	ANAGRA	142					18	2			123	609
24318 AYTAUS 24681 POLPOL 1427 25704 PODCRI 25553 ANHMEL 25698 PHAMEL 26607 PHASUL 10 2 24684 PELCON 48 26 24330 ARDALBMO 24333 ARDGARNI 24844 THRMOL 24845 THRSPI 24844 PLAFLA 24844 PLAFLA 24844 PLAFLA 24845 THRSPI 24805 TRINEB 30332 LIMLAP 24809 TRISTA 24808 TRINEB 33 3 3480 2 4808 2 7 1 24808 TRINEB 349 2 24808 TRINEB 3480 2 4 24807 TRIHYP	24310	ANACAS	262					9	3		18	13	147
24681 POLPOL 1427 1427 1427 1 10 80 74 25573 ANHMEL 10 7 18 10 42 25698 PHAMEL 10 71 171 171 11 12 200 24667 PHASUL 10 48 26 1 10 22 5 24648 PELCON 48 8 26 11 24 1 77 74 24340 ARDNOV 8 8 26 11 24 1 77 74 24337 ARDGARNI 8 11 24 1 77 74 24843 PLEFAL 1 1 77 74 74 74 74 24844 THRMOL 1	24326	MALMEM											
25704 PODCRI 25553 ANHMEL 25698 PHAMEL 24667 PHASUL 10 10 25697 PHACAR 25697 PHACAR 24667 PHACAR 24667 PHACAR 24667 PHACAR 24648 PELCON 48 26 24340 ARDNOV 8 48 24337 ARDGARNI 24336 ARDALBMO 24844 THRMOL 24844 THRMOL 24845 THRSPI 24844 PLAFLA 2471 PORTAB 24701 FORTAB 24701 FORTAB 24845 THRSPI 24844 PLAFLA 24845 THRSPI 24845 THRSPI 24846 FILARAU 30932 LIMLAP 24809 TRINEB 3480 TRINP 3480 TRINP 3480 TRINP <	24318	AYTAUS											
25553 ANHMEL 1 18 10 42 25698 PHAMEL 10 1 11 11 11 11 20 947 25697 PHACAR 2 2 2 2 2 2 5 24667 PHACAR 48 26 2 66 40 24340 ARDNOV 8 26 11 24 1 77 74 24336 ARDALBMO 8 48 11 24 1 77 74 24336 ARDALBMO 8 48 11 24 1 77 74 24336 ARDALBMO 8 11 24 1 77 109 24844 THRMOL 1 1 2 21 23 23 24841 12 1 3 19 24845 THRSPI 1 1 1 3 19 1 1 1 1 1 1 1 1 1 1 1 1 1 1 </td <td>24681</td> <td>POLPOL</td> <td>1427</td> <td></td> <td></td> <td></td> <td></td> <td></td> <td></td> <td></td> <td>10</td> <td>80</td> <td>74</td>	24681	POLPOL	1427								10	80	74
25698 PHAMEL 10 1 1 1 20 947 26697 PHACAR 10 71 171 171 171 12 1 20 947 25697 PHACAR 48 26 2 2 66 40 24648 PELCON 8 11 24 1 77 74 24340 ARDNOV 8 11 24 1 77 74 24336 ARDALBMO 48 4 4 4 4 4 4 4 4 77 74 24843 PLEFAL 4 </td <td>25704</td> <td>PODCRI</td> <td></td>	25704	PODCRI											
24667 PHASUL 10 71 171 171 1 220 947 25697 PHACAR 48 2 26 26 66 40 24340 ARDNOV 8 11 24 1 777 74 25564 NYCCAL 8 111 24 1 777 74 24336 ARDALBMO 4 4 1 27 109 24843 PLEFAL 4 1 4 2 21 23 24844 THRMOL 4 4 4 1 2 21 23 24845 THRSPI 4 4 4 4 4 4 3 19 24288 CIRAPP 4	25553	ANHMEL						7	18			10	42
25697 PHACAR 48 48 48 2 2 5 66 40 24340 ARDNOV 8 48 8 11 24 1 77 74 25564 NYCCAL 2 1 77 74 1 77 74 24336 ARDALBMO 48 40 48	25698	PHAMEL						1				33	200
24648 PELCON 48 26 8 11 24 1 77 74 24340 ARDNOV 8 1 24 1 77 74 25564 NYCCAL 1 24 1 77 74 24337 ARDGARNI 1 24 1 77 109 24336 ARDALBMO 1 1 27 109 24843 PLEFAL 1 1 22 21 23 24844 THRMOL 1 1 3 19 24845 THRSPI 1 1 3 19 24293 FALSUB 1 1 3 19 24288 CIRAPP 1 1 3 19 24771 PORTAB 1 1 1 1 1 30932 LIMLAP 4 4 4 4 4 4 4 24807 TRIHYP 3 4 4 4 4 4 4 4 4 4	24667	PHASUL	10					71	171		1	220	947
24340 ARDNOV 8 8 11 24 1 77 74 25564 NYCCAL 24337 ARDGARNI 1<	25697	PHACAR						2				2	5
25564 NYCCAL 24337 ARDGARNI 24336 ARDALBMO 24843 PLEFAL 24844 THRMOL 24845 THRSPI 24808 CIRAPP 24771 PORTAB 24761 FULATRAU 30932 LIMLAP 24808 TRINEB 3 4 24807 TRIHYP	24648	PELCON	48					26				66	40
24337 ARDGARNI 24336 ARDALBMO 24843 PLEFAL 24844 THRMOL 24845 THRSPI 24808 TRINEB 3032 LIMLAP 24808 TRINEB 34807 TRIHYP	24340	ARDNOV	8					11	24		1	77	74
24336 ARDALBMO 1 1 2 27 109 24843 PLEFAL 1 1 2 21 23 24844 THRMOL 1 1 2 21 23 24845 THRSPI 1 1 2 21 23 24845 THRSPI 1 1 2 2 1 23 24841 PLAFLA 1 1 3 19 24293 FALSUB 1 1 4 1 3 19 24288 CIRAPP 1 1 4 4 4 1	25564	NYCCAL										1	
24843 PLEFAL 24843 THRMOL 24844 THRMOL 24845 THRSPI 24845 THRSPI 24841 PLAFLA 24842 FALSUB 24293 FALSUB 24283 CIRAPP 24771 PORTAB 24761 FULATRAU 30932 LIMLAP 24808 TRINEB 3 2 24807 TRIHYP	24337	ARDGARNI											
24844 THRMOL 1 2 21 23 24845 THRSPI 1 1 1 2 21 23 24845 THRSPI 1 1 1 1 3 19 24293 FALSUB 1 1 1 1 3 19 24293 FALSUB 1	24336	ARDALBMO						1				27	109
24845 THRSPI 24845 THRSPI 24841 PLAFLA 24293 FALSUB 24293 FALSUB 24288 CIRAPP 24771 PORTAB 24761 FULATRAU 30932 LIMLAP 24808 TRINEB 30407 TRIHYP	24843	PLEFAL											
24841 PLAFLA 1 3 19 24293 FALSUB 1 1 3 1 24288 CIRAPP 1 1 1 1 1 24771 PORTAB 1 1 1 1 1 1 24761 FULATRAU 30932 LIMLAP 1	24844	THRMOL							1		2	21	23
24293 FALSUB 1 <t< td=""><td>24845</td><td>THRSPI</td><td></td><td></td><td></td><td></td><td></td><td></td><td></td><td></td><td></td><td></td><td></td></t<>	24845	THRSPI											
24288 CIRAPP 24771 PORTAB 24761 FULATRAU 30932 LIMLAP 24809 TRISTA 24808 TRINEB 3097 TRIHYP	24841	PLAFLA						1			1	3	19
24771 PORTAB 24761 FULATRAU 30932 LIMLAP 24809 TRISTA 24808 TRINEB 324807 TRIHYP	24293	FALSUB						1					1
24761 FULATRAU 30932 LIMLAP 24809 TRISTA 24808 TRINEB 3097 TRIHYP	24288	CIRAPP											
30932 LIMLAP 24809 TRISTA 24808 TRINEB 24807 TRIHYP	24771	PORTAB											
24809 TRISTA 3 24808 TRINEB 3 2 4 2 7 35 24807 TRIHYP 1	24761	FULATRAU											
24808 TRINEB 3 2 4 2 7 35 24807 TRIHYP 1 1 1 2 7 35	30932	LIMLAP]										
24807 TRIHYP 1	24809	TRISTA											
24807 TRIHYP 1			3					2	4		2	7	35
								1					
			10			6						2	13

	Suite	Lake Gore and Dalyup Suites (WRP016 and WRP018)	Carbul Suite (WRP017)	Carbul Suite (WRP017)	Carbul Suite (WRP017)	Carbul Suite (WRP017)	Quallilup Lake (WRP019)	Quallilup Lake (WRP019)	Quallilup Lake (WRP019)	Quallilup Lake (WRP019)	Kubitch - Quallilup flow-through (WRP020)	Kubitch - Quallilup flow-through (WRP020)
	Wetland code	A N	A N	A	B	B	A N	A N	в	B	A N	A N
	Date	25/02/2010	22/11/2009	25/02/2010	22/11/2009	25/02/2010	22/11/2009	25/02/2010	(2)	25/02/2010	22/11/2009	25/02/2010
	auna Census Code CALMEL								-			22 (4)
	CALMEL									4	9	22 (1)
	CALFER									-	J S	23
		102									24	7
	CLALEU	1080			550							,
	RECNOV	1061										
	PLUSQU											
	CHARUF		26		30							
25575	CHALES											
24373	CHAMEL							1				26
24376	CHARUB		6		207							
24379	ERYCIN											
24385	VANMILNO											10
-	-											
	LARNOVNO	127					70	29			18	18
	LARPAC						2	1				2
	STECAS						6	1			1	2
	STEBER											
	STEHYB						1					
25549	TODSAN											
	Species richness	16	2	0	6	0	18	12	0	8	23	26
	Total abundance	6093	32	0	857	0	332	257	0	39	2688	2467

Appendix 4. All waterbird data for the Warden and Gore systems 2006 to 2010						Lake Gore	Lake Gore	Lake Gore	Lake Gore	Lake Gore	Lake Gore	Lake Gore	Lake Gore	Lake Gore and Dalyup Suite	Dalyup Suite	Dalyup Suite	Dalyup Suite	Dalyup Suite	Dalyup Suite	Dalyup Suite			
						WRP016	WRP016	WRP016	WRP016	WRP016	WRP016	WRP016	WRP016	VRP016/18	WRP016/18	NRP016/18	WRP016/18	WRP018	WRP018	WRP018	WRP018	WRP018	WRP018
Order	numbers used in previous DEC waterbird projects	Species codes used in previous DEC waterbird projects	WA Fauna Census Codes	WA Fauna Census Genus/Species names	Common name	Oct-06 air	Oct-06 ground	Oct-07 air	Oct-07	Feb-08 air	Feb-08	Nov-08 air	Nov-08 ground	Nov-09	Nov-09 ground	Feb-10 ar	Feb-10 ground	Oct-06 냚	Oct-06	Oct-07 air	Oct-07 ground	Feb-08 air	Feb-08 ground
		+				air	grouna	air	grouna	air	grouna	air	grouna	air g	grouna	air	grouna	air	grouna	air	grouna	air	grouna
Anseriformes (Swans, Geese and Ducks)		4 bbdu 5 mudu 6 frdu 8 blsw	24319 24329 24322	BIZLOB STINAE CYGATR	Blue-billed Duck Musk Duck Freckled Duck Black Swan	80 51		9 577		26		3 123			2 3 236	1 221	126 320			25			
		ebgo			Cape Barren Goose			6790		2254		5224			2572	1260	1265			364			
) shel 2 awdu			Australian Shelduck Australian Wood Duck	4141		6789		3351		5331			291 Z	1209	1365			504			
	14	1 pbdu	24316	ANASUP	Pacific Black Duck	28		1							2	3	2					22	
		5 shov 6 grte			Australasian Shoveler Grey Teal	10 183		157		28		190			23	61	142			65		96	
	17	7 chte D pedu	24310	ANACAS	Chestnut Teal Pink-eared Duck	319		282		884					14		262					21	
	2 [.]	1 hard		AYTAUS	Hardhead	1																	
Padicipadiformas (Crobas)		2 uidu 1 bbar	-		Unidentified Duck	4									584	1 146	1427						
Podicipediformes (Grebes)		4 hhgr 5 gcgr			Hoary-headed Grebe Great Crested Grebe	3									J04	140	1427						
Pelecaniformes (Cormorants, Darters and Pelicans)	2	7 dart	25553	ANHMEL	Darter	1									1							3	
	28	Blpco	25698	PHAMEL	Little Pied Cormorant	1		2		1		2			5								

			Abundance	4914	0	8316	0	4616	0 6	6242	0	0 40	002	2527	6093	0	0	964	0	400	0
			Species richness	18	0	18	0	15	0	12	0	0 2	23	14	16	0	0	13	0	9	0
oraciiformes (kingfishers)	146 saki	25549 TODSAN	Sacred Kingfisher																		
	140 uite		Unidentified Terns																		
	151 pagu		Pacific Gull]																	
	138 whte		Whiskered Tern	1																	
	132 crte	24522 STEBER	Crested Tern	1																	
	131 cate	24523 STECAS	Caspian Tern	1						3											
	130 gubt		Gull-billed Tern	1						· ·			-					-			
naradriiformes (gulls)	128 sigu		Silver Gull	3		17		155		1			5	122	127			2			
	127 uiwa 158 mals	 24385 VANMILNO	Unidentified wader Masked Lapwing (southern)	2		4		3		15								2 10			
	123 bala	24386 VANTRI	Banded Lapwing	4		3 2		•		15								2		4	
	122 rkdo		Red-kneed Dotterel	4		2															
	121 hopl	24376 CHARUB	Hooded Plover	4																	
	120 bfdo		Black-fronted Dotterel	4																	
	116gspl		Greater Sand Plover	ł																	
	114 rcpl		Red-capped Plover	ł								1	2					15			
	112 grpl		Grey Plover	1																	
	110 rnav		Red-necked Avocet	60		202		140		480		2	15		1061			352		110	
	109bast	24774 CLALEU	Banded Stilt	10										423	1080			50			
	108 bwst	25734 HIMHIM	Black-winged Stilt	3		57		12		92			3	66	102			10		140	
	98 cusa		Curlew Sandpiper	1																	
	97 stsa		Sharp-tailed Sandpiper	1									1								
	96 pesa		Pectoral Sandpiper	1																	
	92 rnst		Red-necked Stint	1								Ę	56		10						
	86 rutu		Ruddy Turnstone	1									-								
	83 cosa		Common Sandpiper	1									5								
	81 wosa		Wood Sandpiper	1						•			•		•			•		-	
	80 gree	24808 TRINEB	Common Greenshank	1		15		4		1			7	1	3			3		2	
aradinomies (waders)	74 bago 79 masa		Marsh Sandpiper	1																	
aradriiformes (waders)	71 euco		Bar-tailed Godwit	-				4													
	70 blnh		Black-tailed Native Hen Eurasian Coot	4																	
uiformes (hens, crakes etc.)	65 spcr		Spotless Crake	4																	
	57 swha		Swamp Harrier	4																2	
alconiformes (raptors)	56 wbse		White-bellied Sea-eagle	1																	
	53 ybsp		Yellow-billed Spoonbill			54		1										31			
	51 snib	24845 THRSPI	Straw-necked Ibis																		
	50 awib	24844 THRMOL	Australian White Ibis	1				4													
	49 glib	24843 PLEFAL	Glossy Ibis	1																	
	45 nnhe	25564 NYCCAL	Nankeen Night Heron	1																	
	40 greg		Great Egret	1		7							5	13							
······································	35 lieg		Little Egret	1									-		-						
coniiformes (Herons, Spoonbills, Egrets etc.)	34 wfhe		White-faced Heron	14		39		2		1			5	1	8						
	33 aupe	24648 PELCON	Australian Pelican	1		15						2	26		48			35			
	32 unco		Unidentified Cormorant	1									•								
			Great Cormorant										9								
	30 lbco 31 grco	24667 PHASUL 25697 PHACAR	Little Black Cormorant	-		88		1				-	01	199	10						

(1) May be mis-identified Black-tailed Godwits

Dalyup Suite	Dalyup Suite	Dalyup Suite (included in Gore counts)	Quallilup Lake	Quallilup Lake	Quallilup Lake	Quallilup Lake	Quallilup Lake	Quallilup Lake	Kubitch to Quallilup Flow-through (including Carbul Lakes)																				
WRP018	WRP018	WRP018	WRP018	WRP018	WRP018	WRP019	WRP019	WRP019	WRP019	WRP019	WRP019	WRP019	WRP019	WRP019	WRP019	WRP019	WRP019	WRP017/20	WRP017/;										
8 Nov-08		80-vov	8 80-vov	8 Feb-10	8 Feb-10	9 Oct-06	9 Oct-06	9 Oct-07	9 Oct-07	9 Feb-08	9 Feb-08	9 Nov-08	9 Nov-08	9 Nov-09	66-AoN	9 Feb-10	9 Feb-10	Oct-06	0 Oct-06	0 Oct-07	0 Oct-07	0 Feb-08	0 Feb-08	0 Nov-08	0 Nov-08	0 Nov-09	0 0	0 Feb-10	0 Feb-10
air	ground		ground	air	ground	air	ground	air	ground	air	ground		ground	air	ground		ground	air	ground	air	ground	air	ground	air	ground	air	ground	air	ground
1																		10		2 1							5		4
5																		55		1314		447		601			18	125	12
73						2		7				85			102	1		2466		3227		1470		2634			1975		7
																	2	54 8		37		70		4			17		18
120															18 9		2 21	86 148 10 1		33 134		554 96		35 2			123 13	10	609 147
																	10										80	22	74
1										1 1		1 1			7 1	11	18	1 1		2 1		43 43		7 4			10 33	4 13	42 200

																					7					
							57		53 1		1			71 2		172	122		15 1		7 1434		86 4			220
							1		1					2			122 5		1		3		4			2
							3		1					26 11			10 10		4		29		12			66
									2		1			11	12	25	10		4 8		29 93		12 2			77
														1					17		147		6			27
																										1
															1	3					1 34		1			21
																			1 17							
									1					1 1		1			17		23		10			3
																			274		310		228			
									1					2		6	1		16		50		1			7
														1												
																										8
																4										9
															1		4				12					24
																	4 7 112				3860 260					550
																					200					
																										56
																1										
																										213
															1		1		1		460		140			
									65		1			70	9	29	1		2		32		2			18
									2					6	2	1	1						1			1
														1 2		1										
0	0	0	0	0	1	0	4	0	10	0	6	0	0	18	8	15	22	0	20	0	23	0	19	0	0	26
0	0	0	0	0	2	0	68	0	128	0	90	0	0	332	38	296	3114	0	5107	0	9478	0	3780	0	0	3577

250	947 5	
2 2	40 74	
82	109	
20	23	
4	19 1	
16	35	
	13 22 ⁽¹⁾ 23	
9	7	
	26	
2	10 18	
	2	
	2	
14	27	
561	2467	

						Neridup Suite	Neridup Suite	Neridup Suite	Neridup Suite	Neridup Suite	Neridup Suite	Neridup Suite	Neridup Suite	Neridup Suite	Neridup Suite	Neridup Suite	Neridup Suite	Bandy Creek Suite	Bandy Creek Suite	Bandy Creek Suite	Bandy Creek Suite	Bandy Creek Suite	Bandy Creek Suite
						WRP001	WRP001	WRP001	WRP001	WRP001	WRP001	WRP001	WRP001	WRP001	WRP001	WRP001	WRP001	WRP002	WRP002	WRP002	WRP002	WRP002	WRP002
Order Order	numbers used in previous DEC waterbird projects	Species codes used in previous DEC waterbird projects	WA Fauna Census Codes	WA Fauna Census Genus/Species names	Common name	1 Oct-06 Air	Oct-06 Ground	Oct-07	Oct-07 Ground	Feb-08	Feb-08 Ground	Nov-08	Nov-08 Ground	Nov-09	Nov-09 Ground	Feb-10	Feb-10 Ground DRY	Oct-06	2 Oct-06 Ground	Oct-07	2 Oct-07 Ground	Feb-08	Peb-08 Ground
Anseriformes (Swans, Geese and Ducks)		4 bbdu 5 mudu		OXYAUS BIZLOB	Blue-billed Duck Musk Duck	-																4	
		6 frdu	24329	STINAE	Freckled Duck																	-	
		8 blsw		CYGATR	Black Swan			4				1			46			38		197		10	
		9 cbgo 10 shel		TADTAD	Cape Barren Goose Australian Shelduck			1							29			107		75			
		12 awdu		CHEJUB	Australian Wood Duck										LJ					15			
		14 pbdu		ANASUP	Pacific Black Duck	14		11							48			185		110		4	
		15 shov	24315	ANARHYRH	Australasian Shoveler										1			20		20			
		16 grte		2 ANAGRA	Grey Teal			10							270			158		10			
		17 chte		ANACAS	Chestnut Teal										12			87		60			
		20 pedu		MALMEM	Pink-eared Duck	_																	
		21 hard	24318	AYTAUS	Hardhead	_												1				_	
		22 uidu	I_	I_	I Inidentified Duck																	•	
Podicipediformes (Grebes)		22 uidu 24 hhgr	- 24681	- POLPOL	Unidentified Duck Hoary-headed Grebe	-														4		5	

Pelecaniformes (Cormorants, Darters and Pelicans)	27 0	dart	25553	ANHMEL	Darter
				PHAMEL	Little Pied Cormorant
		pico		PHAVAR	Pied Cormorant
				PHASUL	Little Black Cormorant
				PHACAR	Great Cormorant
		uico	-	-	Unidentified Cormorant
		aupe	24648	PELCON	Australian Pelican
iconiiformes (Herons, Spoonbills, Egrets etc.)				ARDNOV	White-faced Heron
	351			ARDGARNI	Little Egret
		-		ARDALBMO	Great Egret
		<u> </u>		NYCCAL	Nankeen Night Heron
	49			PLEFAL	Glossy Ibis
		-		THRMOL	Australian White Ibis
				THRSPI	Straw-necked Ibis
				PLAFLA	Yellow-billed Spoonbill
alconiformes (raptors)				FALSUB	White-bellied Sea-eagle
· · · /				CIRAPP	Swamp Harrier
ruiformes (hens, crakes etc.)				PORTAB	Spotless Crake
		blnh		GALVEN	Black-tailed Native Hen
				FULATRAU	Eurasian Coot
haradriiformes (waders)				LIMLAP	Bar-tailed Godwit
, , , , , , , , , , , , , , , , , , ,				TRISTA	Marsh Sandpiper
	80 (gree	24808	TRINEB	Common Greenshank
		wosa	24806	TRIGLA	Wood Sandpiper
			24807	TRIHYP	Common Sandpiper
	86 r	rutu	25736	AREINT	Ruddy Turnstone
	92 r	rnst	24788	CALRUF	Red-necked Stint
	96	pesa	24786	CALMEL	Pectoral Sandpiper
	97 9	stsa	24779	CALACU	Sharp-tailed Sandpiper
	98 0	cusa	24784	CALFER	Curlew Sandpiper
	108	bwst	25734	НІМНІМ	Black-winged Stilt
	109			CLALEU	Banded Stilt
	110 r	rnav	24776	RECNOV	Red-necked Avocet
	112 (grpl	24383	PLUSQU	Grey Plover
	114 r		24377	CHARUF	Red-capped Plover
	116		25575	CHALES	Greater Sand Plover
	120		24373	CHAMEL	Black-fronted Dotterel
	121	hopl	24376	CHARUB	Hooded Plover
	122 r	rkdo		ERYCIN	Red-kneed Dotterel
	123	bala	24386	VANTRI	Banded Lapwing
	127 ເ	uiwa	-	-	Unidentified wader
	158 r	mals	24385	VANMILNO	Masked Lapwing (southern)
naradriiformes (gulls)	128	sigu	24511	LARNOVNO	Silver Gull
	130 (-	30949	STENIL	Gull-billed Tern
	131 0		24523	STECAS	Caspian Tern
	132			STEBER	Crested Tern
	138			STEHYB	Whiskered Tern
	140 u		-	-	Unidentified terns
	151		25638	LARPAC	Pacific Gull
oraciiformes (Kingfishers)	146	-		TODSAN	Sacred Kingfisher

(1) May be mis-identified Sharp-tailed Sandpipers(2) May be mis-dentified Black-tailed Godwits

		1 3		2		2 5		
		23		1		2		
		7		2				
		3				2		
						50		
				47		1		
		6 30						
				6				
								-
0	0	# 13	0	12	0	10	0	
0	0	# 668	0	534	0	85	0	

					Ľ			
		21 5	31	1		Nov-08	WRP002	Bandv Creek Suite
					Jund	12 Nov-08	WRP002	Bandy Creek Suite
						Nov-09	WRP002	Bandy Creek Suite
	1	34 46	7		Siound	Nov-09 Ground	WRP002	Bandy Creek Suite
					DRY	Feb-10	WRP002	Bandy Creek Suite
					DRY	02 Feb-10 Ground	WRP002	Bandy Creek Suite
	20 60 35	482 56	35		AII	Oct-06	WRP003	Ewans Lake
					Ground	03 Oct-06 Ground	WRP003	Ewans Lake
45	30 2 94	1519 324	576	22	Alf	Oct-07	WRP003	Ewans Lake/Mullet Lake combined
94	23 30 14	373 121	166 272	3	Ground	03 Oct-07 Ground	WRP003	Ewans Lake
	410 202 32	65 346	108		Alf	Feb-08	WRP003	Ewans Lake
58	692 459 27	2 82	77		Ground	J3 Feb-08 Ground	WRP003	Ewans Lake
	80	820 2	576 820	129	MII	-4 Nov-08 Air	WRP003+4	Ewans Lake/Mullet Lake combined
					Ground)3 Nov-08 Ground	WRP003	Ewans Lake
					AII	Nov-09	WRP003	Ewans Lake
63 2	21 180 46	207 61	234		Si Juliu	03 Nov-09 Ground	WRP003	Ewans Lake
30	433	23	4			Feb-10	WRP003	Ewans Lake
	39 598 15	4 28	15		Sibulla	J3 Ground	WRP003	Ewans Lake
10 1 1	2 10	411 22	53	22	AIF)4 Oct-06 Air	WRP004	Mullet Lake
250 11 24	60 40	100 130	68	79	Ground	0ct-06 Ground	WRP004	Mullet Lake
					A ttf	Oct-07	WRP004	Mullet Lake (see Ewans)
105 20	11 10	435 18	89	17	Ground	04 Oct-07	WRP004	Mullet Lake
	57 240 70	80 113	164 °0	31		Feb-08	WRP004	Mullet Lake
	25 150	61 134	118	22	Ground	14 Feb-08 Ground	WRP004	Mullet Lake
						Nov-08	WRP004	Mullet Lake (see Ewans)
13 4		125	160	73	Sibullu	J4 Nov-08 Ground	WRP004	Mullet Lake
129 20	33	1405 660	280	107 2	Ground	04 Nov-09 Ground	WRP004	Mullet Lake
	48	3 3	2			Feb-10	WRP004	Mullet Lake
			8		Siouna	14 Feb-10 Ground	WRP004	Mullet Lake
	5 68 30	228 87	174		AII	Oct-06	WRP005	Station Lake
57	152 30	85 35		1	Ground	0ct-06 Ground	WRP005	Station Lake
16	17 24	190 40	364	2		Oct-07	WRP005	Station Lake
31	2 6	127 49	207		Sibullu	05 Oct-07 Ground	WRP005	Station Lake
			2			Feb-08	WRP005	Station Lake
					Sibullu	55 Feb-08 Ground		Station Lake
						Nov-08	WRP005	Station Lake

2						1		1		8	1	34			1 1	6	2	1	9		1					2			6	5					
2			6			5		19	5			14			1		2	6	5							3			8		15				
									3	8	8						6	2			1											1	5		
4			4			6		13	1	2	2	3 3			2	1	9	2 14			3 2	1	1			1 3	9	18	7	3 2		4	7		
						0		15	4	2	1	3			I			14	1		2					3			4	2		4			
2						1		1 2	4							5		1	1 1		1 2								1	2 1		1 20			
								5	5	2	4				1		1	6			2					5			4	3	4	4			
															1											1									
										30	88				22		3 ⁽²⁾									81		3 ⁽²⁾							
1			39			8		31	2	2	22	1			1		30					11	16				6	19				1		3	
			12						2																										
			3						1								9						107					200						370	
									1																			3						210	
2						12									0	1	4					3510					200	200					10	5	
			5 4						6		3				2		39 4						16 28					47 40		1			1/7	280 6	
									·		C						-																	C	
																														3					
						15						5															115			1			700		
										2	3											30	4				1		20				18		
																												2							
																		1																	
10	0		11			# 13	0	15	19	14	16	11	0	0	18				15										# 13		9	13	7		0
68	0	0	161	0	0	# 736	0	2684	858	###	1529	1667	0	0	847	503	808	# 565	780	0	717	4307	3482	0	375	2732	385	540	# 642	612	672	457	919	874	0

						G			
17	9	2 62	15 13	136	1	round	Nov-08	WRP005	Station Lake
						Air	Nov-09	WRP005	Station Lake
70	29 82 2	20 210	298 104	446	2	Ground	Nov-09	WRP005	Station Lake
						Air DRY	Feb-10	WRP005	Station Lake
						Ground DRY	Feb-10	WRP005	Station Lake
			128 47	68		Air	Oct-06	WRP005B	Merivale Road Wetlands
	20		26 62	60		Ground	Oct-06	WRP005B	Merivale Road Wetlands
	14 5	32	105 61	71		Air	Oct-07	WRP005B	Merivale Road Wetlands
1	20	1 11	85 49	21		Ground	Oct-07	WRP005B	Merivale Road Wetlands
						Air DRY	Feb-08	WRP005B	Merivale Road Wetlands
						Ground DRY	Feb-08	WRP005B	Merivale Road Wetlands
	3		67 4	32		Air	Nov-08	WRP005B	Merivale Road Wetlands
	2	2 8	95 14	92		Ground	Nov-08	WRP005B	Merivale Road Wetlands
						Air	Nov-09	WRP005B	Merivale Road Wetlands
						Ground	00-voN	WRP005B	Merivale Road Wetlands
						Air DRY	Feb-10	WRP005B	Merivale Road Wetlands
						Ground DRY	Feb-10	WRP005B	Merivale Road Wetlands
25	40					Air	Oct-06	WRP006	Gun Club Suite
17	18 29	12	6		1	Ground	Oct-06	WRP006	Gun Club Suite
1	20					Air	Oct-07	WRP006	Gun Club Suite
16						Ground	Oct-07	WRP006	Gun Club Suite
		80 270	50 40	35		Air	Feb-08	WRP006	Gun Club Suite
	12	87 658		32		Ground	Feb-08	WRP006	Gun Club Suite
					12	Air	Nov-08	WRP006	Gun Club Suite
	2		2 1			Ground	Nov-08	WRP006	Gun Club Suite
						Air	Nov-09	WRP006	Gun Club Suite
38	36	41	Q			Ground	00-voN	WRP006	Gun Club Suite
						Alf	Feb-10	WRP006	Gun Club Suite
						Ground	Feb-10	WRP006	Gun Club Suite
8	55 57	50	187 36	11	19	Air	Oct-06	WRP007	Lake Wheatfield Suite
8 2	45 130	304	25 174		24	Ground	Oct-06	WRP007	Lake Wheatfield Suite
	16	10	7	1	2	Air	Oct-07	WRP007	Lake Wheatfield Suite
16	24 2 1	47	1 18		1 6	Ground	Oct-07	WRP007	Lake Wheatfield Suite
70	72 50 101	11 303	236	1	5	Air	Feb-08	WRP007	Lake Wheatfield Suite
73 2	59 52 40	40 299	388		3	Ground	Feb-08	WRP007	Lake Wheatfield Suite
		Ť	36 3	2		Air	Nov-08	WRP007	Lake Wheatfield Suite
6	18	, 12 12	41 7			Ground	Nov-08	WRP007	Lake Wheatfield Suite
						AI	Nov-09	WRP007	Lake Wheatfield Suite

	5 2	1 1 1	241 17	78 <mark>108</mark> 1	4 5 22 3 1 29 187 6 5	24 3 1 3 2 72 5 5 6	3 2 36 6
4 1	9 1 4 2 1 5 2 1 2 1	3 2 4	4 1 :	15 · 2 5 4 14 ·	10 21 4 7 3	96 5 5	20 3 1 1
	1 2 3 1 1 2 1 15	3 1	89 3 32 4	70 7 34 350 6 48 51	1 1 30 6 4 63	3 31 103 88 12	2 70 16
2		2 18 2	<mark>30</mark> 6	1 63 <mark>52</mark> 5	55 18	6 116 <mark>1</mark>	12
15		1	10	4	5	33 2	3
440 198 4 6 3		15	2				
1 11		2		30	10	14 4	1
	1				5	3	5
	# 10 7 10 10 0 0 7 8 0 0 0 9 # 269 172 297 192 0 0 ### 215 0 0 0 0			20 17 2 062 747 10			

1	1	1	4	5	24	3	3
	3	10	22	3	1	3	2
				1		2	
241	178	108	129	187	72	5	36
1	5	5	6	5	5	6	6
4		15	10	21	9	6	20
1	2	5	4	7	5		3
			3				1
11	4	14	13	1	5		1
			2				
		70					
6	7		1	1	3		2
89	34	350	630	6	31	103	70
32	48	51	14	63	88	12	16
	1						
					6		
30	63	52	55	18	116	1	12
10				5	33		
10				Ŭ			
	4				2		3

		14	1
30		4	
50	10		
	5	3	

4 2	4 2	9 2	1		6 2		2 10	3				3	1			4	3	3 2		1		2		2	1	17	6 25	1 3	6 3	10 11	10 1	8 5	6 5	3 2		6	3 1
35 3		6	6		2				1			2				20	51			4		1			3			110		1	1	1	1	5 32		18	10
3	1	1							1									1 1		1		•				1	2	2 4	3	2 3	12	40	1	4			177
1 0	3	8	1		2 1			1				1	2	3		1		1 1		1 7				1	1	7 1 1	3 14		1	3	9	7	2	1 2			11
12 3	1	2			1			1				11 3				2		1	3	'				1	11	12	14	4	2	15	7	2	2	2		5	4
11 22	8	5 1	1		1							7 48						1		2						2	2	1	3	2				3			
26	30	43			1				1			7						1	3	10				2 1		11 1	3	6	4	2	21	18		2		10	12
1												1																1 2		1 3		2		10			
128	12	50			6							9	46	70		23		22		63		21		18	91	101	110	263	180	151	295	600	50	83		55	54
	2	2 11	1				2	29					1							5					6	13		2			1						6
1		5																2								6				6							
	4	3 3										7														1			2								0
	1	3										1																	2								0
		4																																			
1		19						14				3												2		1 17											
1		3						4																1													
1		5																							2		1										2
		3																13		1					53	32		1		8	90 1	53 2	2			10	1
																				1		14						6		71	1	2	29	106		1 160	
																																					100
24	16	28	# 6	0	12	0	6	9	6	0	0	18	5	4	# 0	10	2	17	13	20	1	11	0	19	11	25	# 19	24	20	27	20	24	17	25	0	20	20
987	419	552		0	38	0	97	108	20	0	0	151	51			102													2037						0		

7 8	69 86	')5	148 6 7	4	irou	10 Feb-10 June 10 June	WRP010	Windabout Lake Suite
					ld			
	2 15 18	130	65 319	C E	Air	Oct-06	WRP011	North Windabout Suite
17	46 1	40	77 169	1	Ground	-11 Oct-06 Ground	WRP011	North Windabout Suite
2		2	188 118	400	Air	Oct-07	WRP011	North Windabout Suite
14	3	0	127 3	2	Ground	-11 Oct-07 Ground	WRP011	North Windabout Suite
		10	82 10	00	Air	Feb-08	WRP011	North Windabout Suite
6		0	81 5	04	Ground	11 Feb-08 Ground	WRP011	North Windabout Suite
3		20	65 26	C E	Air	Nov-08	WRP011	North Windabout Suite
46	1	0	72 5	3	Ground	11 Nov-08 Ground	WRP011	North Windabout Suite
					l Air	Nov-09	WRP011	North Windabout Suite
10	30 113 23	43	203 11	202	Ground	11 Nov-09 Ground	WRP011	North Windabout Suite
					Air	Feb-10	WRP011	North Windabout Suite
					Ground	11 Feb-10 Go	WRP011	North Windabout Suite
	40 1	6	3	2	Air	12 Oct-06 축	WRP012	Six Mile Hill Suite
					Ground	12 Oct-06 Ground	WRP012	Six Mile Hill Suite
	30 19	35	32	1 7	Air	Oct-07	WRP012	Six Mile Hill Suite
	2 6	8	11 8	44	Ground	12 Oct-07 Ground	WRP012	Six Mile Hill Suite
					Air	Feb-08	WRP012	Six Mile Hill Suite
					Ground	12 Feb-08 Ground	WRP012	Six Mile Hill Suite
	2		。 10	0	Air	Nov-08	WRP012	Six Mile Hill Suite
	2	9	J	5	Ground	12 Nov-08 Ground	WRP012	Six Mile Hill Suite
					Air	Nov-09	WRP012	Six Mile Hill Suite
	1	00	75 59	75	Ground	Nov-09	WRP012	Six Mile Hill Suite
					Air DRY	Feb-10	WRP012	Six Mile Hill Suite
					Ground DRY	12 Feb-10 Ground	WRP012	Six Mile Hill Suite
	1	4	2	1	Air	Oct-06	WRP013	Lake Warden Suite
2				5	Ground	13 Oct-06 Ground	WRP013	Lake Warden Suite
2		Ŭ	5	10	Air	Oct-07	WRP013	Lake Warden Suite
2 34 2	2 4	1	4 2	6	Ground	13 Oct-07 Ground	WRP013	Lake Warden Suite
316			50	396	Air	Feb-08	WRP013	Lake Warden Suite
97 11		Ū	41 6	411	Ground	13 Feb-08 Ground	WRP013	Lake Warden Suite
		2	21 28	25	Air	Nov-08	WRP013	Lake Warden Suite
3				1	Ground	Nov-08 Ground	WRP013	Lake Warden Suite
					Air (Nov-09	WRP013	Lake Warden Suite
24	26 13	5	9	21	Ground	Nov-09 Ground	WRP013	Lake Warden Suite
510	50	27	380 5		Air	Feb-10	WRP013	Lake Warden Suite
286	205 70	3	371 15	350	Ground	13 Feb-10 Ground	WRP013	Lake Warden Suite
		2	6		Air	14 Oct-06 ä	WRP014	Burkenup Suite

2 1	1		2		2 2								1		3	2			1						1 1		1		134					5	11 10	16 2	
8 5			9		2								1		2	1											11	4			182			5 1	154	54	
157 27	13	5	2 5	1 1	3	2	10 7			2		8	5		28	11						3			1	1	1 5	1	1 1	12	1 2			19	8 2	35 25	
12	5	4	2	1	2										3	2									1		2					1		1 1			
4	1 6		15	3 1						3					1	1																				2	
25	1		1							10					1										1		7										
4 76	4		149	25						93					29																						
62	5		15			6	6	1					2		2	12		2		5		1					10							1	1	19	
02	Э		15	1		0	0	1		13			2		2	12		2		5		1					19							1		18 2	
2 ⁽¹⁾		41										215																								3	
7 28			10			4	50			27	29	24			12				2	5																2	
	2	6			70	176																							20	44					70	215	
10		9								1		0						2																		6	
2		2								4								-		1																4	
6										8	50								20								- 4	47	50		_				47	1	
6																											74	17	50	96 2	5 3 1			1	17	69 19	
				18			5	3												35							122	52		1	130	20			40		
																																		1			
28 #	¢ 15	14	14	13	8	7	8	7	0	16	2	3	# 9	0	15	11	0	2	6	7	0	5	0	0	# 10	4	13	13	8	10	11	4	0	15	15	23	# ·

Burkenup Suite	Burkenup Suite	Burkenup Suite	Burkenup Suite	Burkenup Suite	Pink Lake	Pink Lake	Pink Lake	Pink Lake	Pink Lake	Pink Lake	Pink Lake	Pink Lake	Pink Lake	Pink Lake	Pink Lake	Pink Lake							
WRP014	WRP014	WRP014	WRP014	WRP014	WRP014	WRP014	WRP014	WRP014	WRP014	WRP014	WRP015	WRP015	WRP015	WRP015	WRP015	WRP015	WRP015	WRP015	WRPO15	WRP015	WRp015	WRp015	
Oct-06 Ground	Oct-07 Ā	Oct-07 Ground	Feb-08 Air	Feb-08 Ground	Nov-08 Air	Nov-08 Ground	Nov-09 Air East only	Nov-09 Ground East only	Feb-10 Air East only	Fe eb- 10 Ground East only	Oct-06 Ar	Oct-06 Ground	Oct-07 Air	Oct-07 Ground	Feb-08 Air	Feb-08 Ground	Nov-08 Air	Nov-08 Ground	Nov-09 Air	Nov-09 Ground	Feb-10 Air DRY	Feb-10 Ground DRY	
			4	31				1		1													
	2	2	1 88	2	70	172			55	254	12	30	37		2		368			14			
	3 1	1	10			4		3		1													
	1 79	12	29 7	6	12	4 24		25 21	14	21 12													
	3 12	23 3	20	95		5		7						40				40					

					1			2														
	10	1		1	42			1														
1	1 3	1 2	13 3	56 4	16	1 13		5		1			1									
1	3	2		2	3	11																
1	2 2 2	1			1	4		1														
1	2			3 2	10	3 3		1 1		1	L											
				9								37	330	131						66		
	54		27	6 13					10	4 47												
											6	12	2290 10	970 24			70	189				
				2						2		78	50 2	86 3				10		9		
				2						3			2	6	8			4		1		
	1		5 1			4					121		329	201			100	170				
											7		1				54	8		10		
					1									1			120	2				
4	17	10	12	14	9	12	0	11	3	10	# 4	4	10	9	2	0	5	7	0	5	0	0
4	###	48	###	232	###	248	0	68	79	345	# 146	157	3052	1462	10	0	712	423	0	100	0	0