## Water quality: Seawater temperature

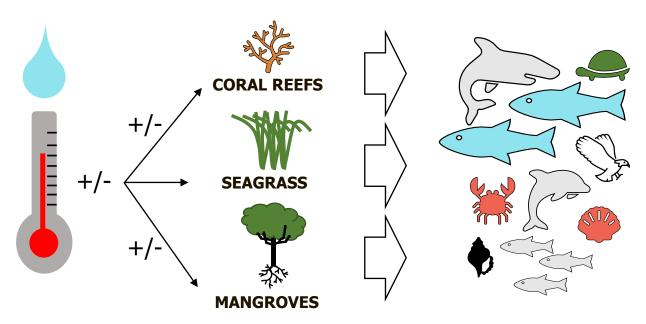
- Monitoring in Lalang-garram marine parks -

We acknowledge the Traditional Owners of the sea country on which this work was done, the Dambimangari people and pay our respects to Elders past and present.

### **WHY**

Temperature is a health indicator of water quality. It influences where plants and animals are found. Unusual changes in temperature can cause animals to move, change behaviour and in extreme cases, die-off. Monitoring temperature will help us understand the pressures on plants and animals important to healthy country.

# Temperature is important for healthy country, influencing a wide range of plants and animals



## **HOW**

We deploy temperature loggers on a mooring in the ocean at important sites to collect data. These loggers stay out for up to two years, recording temperature every 30 minutes.









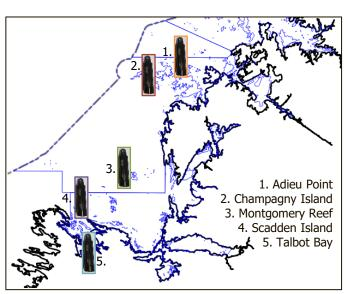


# Water quality: Seawater temperature

- Monitoring in Lalang-garram marine parks -

## WHAT WE KNOW

## **LOGGER SITES**

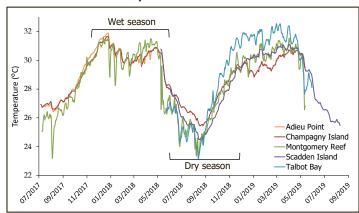


#### **RANGE**

Temperatures range from

## **PATTERNS**

There are small differences between sites, but overall  $23.\overline{1} - 32.5$ °C patterns are the same.

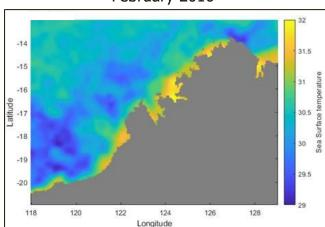


## **MODELLING THE DATA**

By combining satellite and logger data we can calculate what ocean temperatures were back to 1986. This lets us explain long term changes, and helps predict future events on country.

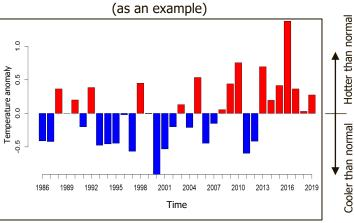
## Kimberley water temperatures

February 2016



## **YOWJAB**

Montgomery Reef (as an example)



For more information on this work contact Ellen D'Cruz, ellen.dcruz@dbca.wa.gov.au







