



Department of Environment and Conservation



Mount Clarence & Mount Adelaide Bush Reserve Fauna Survey

2002 - 2011



Honey Possum – Tarsipes rostratus

by Sylvia Leighton, Department of Environment and Conservation

Supported By:





Great Southern Institute of Technology

Acknowledgements

Firstly I would like to thank all my colleagues at the Department of Environment and Conservation (DEC) including my supervisor, Penny Hussey, who allows me to carry out community based fauna surveys as part of the *Land For Wildlife* programme. It is wonderful to have the supportive encouragement to carry out an activity which allows local people to 'get up close' to the native animals that live in the bush around them. Thanks to Claire Hall for her editing services.

I would like to thank all the students from the Albany Great Southern Institute of Technology –who assisted with installing the field equipment for this survey. They were studying their Certificate II, III, IV & Diploma level of the Conservation and Land Management Course in 2009 & 2010. I would especially like to acknowledge Bobby Cooper who took on the public survey as part of his Diploma level works project.

Volunteers from the Great Southern Institute of Technology - Albany

Leah Goodrem - tutor Carl Dusenberg - tutor Jon Marwick - tutor Peter Stewart – tutor Hans Blom - tutor Laura Rice Marnie Vaux Bobby Cooper Graeme Tracey Adrian Chester Jalisa Small Michael Baesjou Kyle Badger Brendan Foster Jason Aurisch Eloise Brown Graeme Cornish Megan Lanigan Rob Shenfield

I would also like to thank all the members of the public who have a keen enough interest in their local environment to come up into the reserve in the early hours of the morning to see what native animals we were catching in the survey trap lines. We have also had over 1050 people accompany the voluntary team leaders on spotlighting walks looking for Western Ringtail and Brushtail Possums over the last nine years. I appreciate and thank all the school teachers, students and members of the public who have ventured forth into the cold nights to walk the Mount Clarence and Mount Adelaide bush trails.

The Volunteer Spotlighting leaders

John Watson – Depart. of Environ. & Conserv. (DEC) Sandra Gilfillan – Depart. of Environ. & Conserv. Stephanie Hill – Depart. of Environ. & Conserv. Luke Coney – Depart. of Environ. & Conserv. Sandra Macjewieski – Depart. of Environ. & Conserv. Peter Wilkins – Depart. of Environ. & Conserv. Abbey Berryman - Depart. of Environ. & Conserv. Renee Hartley - Depart. of Environ. & Conserv. Mark True - Depart. of Environ. & Conserv. Sarah Barrett - Depart. of Environ. & Conserv. Jon Pridham - Depart. of Environ. & Conserv. Dorothy Redreau – LFW Officer – DEC Atlanta Veldt – Bushcarer's Association Bryan Thom – Bushcarer's Association Val Davies – Bushranger Cadets Coordinator Steve Davies – Bushranger Cadets Coordinator DEC – Bushranger Cadets – ASHS, NASHS, GSG Tim Mitchell – Forest Products Commission David MacNamarra – Green Skills Assoc. Annabelle Harvey – Green Skills Assoc. Aidan Mitchell - Volunteer Jonas Mitchell - Volunteer Thom Mckenzie - Volunteer Peter McKenzie - Volunteer Teal Worrell - Volunteer Ryan Munro – Green Corps Team Leader Jon Marwick – Great Southern Institute of Technology Peter Bunn – Friends of Lake Seppings Peter Morris - Bushcarer's Association

Participating Schools and Groups

Spencer Park Primary School Community Nightstalk Yakamia Primary School Little Grove Primary School Bremer Bay Primary School Albany Primary School Department of Environment & Conservation Bushranger Cadets 2004 - 2008 The Young Naturalists Group – Albany WA Museum

To all the people that have helped over the years and I have forgotten to include your name – Apologies and Thankyou!!!

Sylvia Leighton, Land for Wildlife Officer, Department of Environment and Conservation, July 2012

Executive Summary

The Mount Clarence and Mount Adelaide Bush Reserve Fauna Survey 2002 – 2010 presents the results of three different surveys carried out to determine which species of native fauna still reside in this inner urban bush reserve on the south coast of Western Australia. Each component had a priority goal of increasing public awareness about local native fauna and provided the opportunity for members of the public to see some of the smaller animas up close.

The three survey methods included:

- Fauna trapping survey: Over the course of 24 months traps were set in seven different locations in the Mount Clarence and Mount Adelaide Bush Reserve to capture and record some of the small animals.
- Spotlighting surveys: Since 2002 there have been spotlighting walks coordinated by Land For Wildlife and made available to the members of the public to observe the activity of nocturnal fauna – especially the Western Ringtail Possum (listed as a Threatened 'Vulnerable' Fauna species) and the Common Brushtail Possum.
- 3. Fauna sightings recorded by members of the public: Survey forms were delivered to residents living directly adjacent to Mount Clarence and Mount Adelaide Bush Reserve.

The project revealed that there are definitely more than 160 different native species of fauna present in this 216 ha bush reserve including; 11 mammals, eight frogs, six reptiles, 11 different kinds of insects and over 125 different sorts of birds. Bats were not surveyed in this project and this could be easily done in the future using a sonic recorder. The reptiles and invertebrates could also be surveyed in much more detail.

In comparison, the high profile, inner urban, 437 ha reserve of Bold Park in Perth, Western Australia, has three native mammals, 28 reptiles, three frogs, 91 bird species and 300 invertebrate fauna including 47 ant species and 11 butterfly species. Bold Park has been adopted as a special reserve for educational and research institutions and the diversity of biota within the park has encouraged considerable use of the reserve for environmental education. The Mount Clarence and Mount Adelaide Bush Reserve also has the potential in the future to be a special reserve for public education profiling south coast fauna species of WA including one of the most accessible sites to spotlight the 'Vulnerable' Western Ringtail possum.

Kings Park is another of the states inner urban reserves promoted for its special biodiversity including; over 70 bird species, 20 reptile species and hundreds of different invertebrates. It is approximately double the size of the Mount Clarence and Mount Adelaide Bush Reserve and contains 324 plant species compared to the 350 species listed for Mount Clarence and Mount Adelaide Bush Reserve. Kings Park has three major plant communities recognised to occur within its boundaries. Mount Clarence and Mount Adelaide Bush Reserve has over sixteen different recognised plant communities. This large range of plant communities may provide habitat for a diverse array of unsurveyed fauna species like the invertebrates. This kind of data may be revealed in future fauna surveying of the Mount Clarence and Mount Adelaide Bush Reserve.

The Land For Wildlife Mount Clarence and Mount Adelaide Bush Reserve Fauna Survey 2002 – 2010 demonstrates that there are significant faunal values in this south coastal inner urban reserve. The data presented in this report provides the opportunity for the managing authority, The City of Albany, to build on the findings and to enhance its management for fauna conservation.

Contents

1.0	Intro	duction	Page
	1.0	The Land For Wildlife Programme	8
	1.1	Biodiversity Surveys	8
	1.2	Mount Clarence & Mount Adelaide Bush Reserve	8
2.0	Meth	odology	
	2.1	Fauna Trapping Survey Methodology	10
	2.2	Spotlighting Methodology	14
	2.3	Public sightings of Fauna Survey Methodology	14
3.0	Resul	lts	
	3.1	Fauna Trapping Survey Results	15
		3.1.1 Mammal Fauna Survey Results	15
		3.1.2 Amphibian Fauna Survey Results	18
		3.1.3 Reptile Fauna Survey Results	20
		3.1.4 Invertebrate Fauna Survey Results	21
	3.2	Spotlighting Survey Results	24
	3.3	Public sightings of Fauna Survey Results	26
4.0	Discu	ssion	
	4.1	Fauna Trapping Survey	29
	4.2	Spotlighting Survey	29
	4.3	Public Sightings of Fauna Survey	29
	4.4	Habitat Requirements of native fauna	30
5.0	Conc	lusion	31
	Biblic	ography	32
	Appe	ndix	
	1	Fauna trapping survey data for Mount Clarence and Mount Adelaide Bush Reserve	
	2	Media releases related to Mount Clarence and Mount Adelaide Bush	
		Reserve Fauna Survey Project	
	3	A spotlighting Nightstalk recording sheet	
	4	Survey sheets delivered to residents who lived adjoining the reserve	
	5	Volunteers at the trap lines for the Mount Clarence and Mount Adelaid Bush Reserve fauna survey	e

no numbered page 3&5.

Tables and Figures

Table 1: Reserves which make up the majority of Mount Clarence and Mount Adelaide Bush Reserve	9
Table 2: Vegetation Associations descriptions and GPS locations of each survey site.	12
Table 3: Total mammal species capture/sightings at each trapping site	15
Table 4: Total amphibian species captured/heard/sighted at each trapping site	18
Table 5: Total reptile species captured at each site	20
Table 6: Total invertebrate species captured at each site	21
Table 7: Spotlighting tours run between 2002 and 2011 with some of the data collected from these walks 24	
Table 8: Survey results for public sightings of native animals in the vicinity of Mount Clarence and Mount	
Adelaide Bush Reserve	26
Table 9: Survey results for public sightings of bird species in the vicinity of Mount Clarence and Mount	
Adelaide Bush Reserve	27
Fig. 1: Aerial image showing Mount Clarence and Mount Adelaide Bush Reserve and surrounding features	9
Fig 2 & 3: GSIT Cert IV CLM students digging in Sites 1 – 4 in March 2009	10
Fig 3: Sept. 2010 - GSIT students with members of WA Museum Young Naturalists Club Albany	10
Fig 4: A Brushtail Possum in one of the cage traps	11
Fig 5: Closed pit trap line at the Site 2 peppermint woodland	11
Fig 6: A Western Bush Rat in one of the pit traps	11
Fig. 7: Approximate locations of the fauna survey sites in the Mount Clarence and Mount Adelaide Bush Reserve	11
Fig. 8: Site 1 - Coastal Jarrah Open Scrub	13
Fig. 9: Laura Rice at Site 4 - Sheoak Open Woodland on the lower slopes of Mount Adelaide	13
Fig. 10: Site 2 - Peppermint low forest	13
Fig. 11: Site 3 - Marri/Jarrah Woodland	13
Fig. 12: Adrian Chester at Site 6 - Hakea elliptica Granite Shrubland (long unburnt)	13
Fig. 13: Site 5 - Marri/jarrah Coastal Hills Open	13
Fig. 14: Site 7 - Coastal Jarrah Peppermint mixed mallee/open scrub	12
Fig. 15 & 16: Western Bush Rat - Rattus fuscipes	15
Fig. 17: Feral European Rat - Rattus rattus	16
Fig. 18 & 19: Western Ringtail Possum - Pseudocheirus occidentalis	16
Fig. 20 & 21: Common Brushtail possum Trichosurus vulpecular subsp. vulpecula	16
Fig. 22 & 23: Southern Brown Bandicoot Isoodon obesulus	17
Fig. 24 & 25: Honey Possum - Tarsipes rostratus	17
Fig. 26 & 27: Grey Bellied Dunnart - Sminthopsis grisoventer	17
Fig. 28: Moaning Frog - Heleioporous eyrei	18
Fig. 29: Motorbike Frog - Litoria moorei	18
Fig. 30: False Western Froglet/western sign bearing froglet - Crinea insignifera & C.pseudinsignifera	18 18
Fig. 31: Clicking Frog - Crinia glauerti	19
Fig. 32 & 33: Western Banjo frog - Limnodynastes dorsalis Fig.34 & 35: Quacking Frog - Crinea georgiana	19
Fig. 36 & 37: Tree Frog - Litoria adelaidenis	19
Fig. 38: Hemiergis peronii subsp. peronii	20
Fig. 40 & 41: The King's Skink - Egernia kingli	20
Fig. 42 & 43: The Red Legged Ctenotus - Ctenotus labillardieri	21
Fig. 44: The Five Toed Mulch Skink - Hemiergis initialis initialis	22
Fig. 45: Scorpion - Cercophonius sp.	22
Fig. 46: Wolf spider - Lycosa sp.	22
Fig. 47 & 48: Mygalomorph Spiders	22
Fig. 49: This 'Red dot' spider is possibly also in the ancient group of Mygalomorph Spiders	22
Fig. 50: This spider is possibly in the genus Miturga	22
Fig. 51: A millipede in the Order - Diplopoda Fig. 52: A ground beetle from the Family Carabidae	23 23
Fig. 53: One of the water strider group of insects in the Gerromorpha group	23
Fig. 54: A leaf beetle group – of the family Chrysomelidae	23
Fig. 55: A Gastropod land snail	23
Fig. 56: One of the weevils in the family Curculionidae	23
Fig. 57: Yakamia Primary School Year 3 spotlighting	24
Fig. 58: The orange glowing eyes of the larger possums in the spotlight	24
Fig. 59: Aerial map showing locations where Brushtail Possums were sighted during the spotlighting tours	25
Fig. 60: Aerial map showing locations where Western Ringtail Possums were sighted during spotlighting tours	25
Fig. 61: A Brushtail Possum going up its home tree to its hollow	31
Fig. 62: One of the Albany Community Nightstalks in 2003	31

1.0 Introduction

1.1 The Land For Wildlife Programme

Land for Wildlife is a voluntary conservation programme which began in Western Australia in 1996 and is at the Department of Environment and Conservation (DEC). The program encourages and facilitates land managers and groups to contribute to regional biodiversity conservation by maintaining and improving native habitat on their properties. The program builds the capacity of members through workshops, environmental assessments on properties, newsletters, advice and access to the local conservation network. Land For Wildlife also operates in Victoria, Queensland, Tasmania, New South Wales and the Northern Territory with over 13, 000 properties registered.

Land for Wildlife members contribute to natural resource management on private land by managing habitat as well as controlling threatening processes like invasive weeds, feral animals, erosion and altered fire regimes. They are encouraged to contribute to the conservation of remnant native vegetation upon which survival of plants and animals is dependant. Wildlife corridors are created or maintained between nature reserves or surrounding natural areas, allowing wildlife movement and genetic interchange between populations of plants and animals.

1.2 Biodiversity Surveys

Land for Wildlife has conducted community biodiversity surveys in the past. These can be used as baseline data in determining the success of particular land management activities being carried out and add to the knowledge of species distributions. The Land for Wildlife program encourages the involvement of stakeholders and other volunteers during these surveys. This teaches valuable skills to the participants as well as enhancing knowledge of local flora, fauna and their interactions within an ecosystem.

This report presents the results of three different forms of survey to determine which species of native fauna still reside in the Mount Clarence and Mount Adelaide Bush Reserve area. The first survey was a small animal trapping survey, the second was a longterm spotlighting survey and the third was a public input survey recording animal species sighted in the reserve by nearby residents. Each component had a priority goal of increasing public awareness about local native fauna and providing the opportunity for members of the public to see some of the smaller animals 'up close'.

The data presented in this report will assist the City of Albany to carry out management of the Mount Clarence and Mount Adelaide Bush Reserve by highlighting the fauna that remain and so the need for specific habitat protection and management. The report also provides some suggestions about possible future fauna surveys that could be undertaken to monitor any change in population numbers.

1.3 Mount Clarence and Mount Adelaide Bush Reserve

Mount Clarence and Mount Adelaide Bush Reserve is located in the heart of the City of Albany on the south coast of Western Australia about 400 kilometres south east of Perth (refer to Fig. 10). The reserve contains 219 hectares of bushland which incorporates two exposed granite hills called Mount Clarence and Mount Adelaide. The reserve is made up of a number of reserves vested with the City of Albany as given in Table 1.

The Mount Clarence and Mount Adelaide Bush Reserve is bordered by King George Sound on its western boundary and rises from sea level to an elevation of 186 metres on top of Mount Clarence. The change in elevation in the reserve landscape provides the perfect situation for the reserve to profile a diverse range of vegetation community associations ranging from coastal heath through to closed marri and jarrah forest. Approximately 350 plant species have been identified in the reserve. The reserve is large enough in size to also provide habitat for a diverse range of native fauna. However it is an inner urban reserve with limited vegetation corridor connections linking it to other bushland areas in the nearby landscape. It is exposed to the impacts of degradation caused by high density human habitation on its boundaries. The Mount Clarence and Mount Adelaide Fauna Survey was carried out to determine which fauna species still reside in the bush reserve.

Figure 1: Aerial image showing Mount Clarence and Mount Adelaide Bush Reserve and surrounding features in the landscape. Image courtesy of Google Earth



Table 1: The listed reserves vested with the City of Albany which contain natural bushland and make up the majority of Mount Clarence and Mount Adelaide Bush Reserve.

Reserve No.	Purpose	Area (ha)	Status
Mount Clarence			
R2682	Public Park	114.3	Natural bushland
R575 (In trust to CoA since 1883)	Public Garden	2.2	natural bushland, some evidence of disturbance
Mount Adelaide			
R27068	Recreation and Parklands	84.7	Natural bushland containing State Heritage Listed Point King Lighthouse Ruins
R38226	Parklands and Recreation	16.7	Natural bushland containing State Heritage Listed Albany Forts
R26149	Recreation	3.2	Natural bushland, partly developed

This project is broken down in to three different surveys

- 1. Fauna trapping survey: Over the course of 24 months traps were set in seven different locations in the Mount Clarence and Mount Adelaide Bush Reserve to capture and record some of the small animals.
- 2. Spotlighting surveys: Since 2002 there have been spotlighting walks coordinated by Land For Wildlife and made available to the members of the public. The main goal of these 'night stalks' is educational. It provides the opportunity for school children and members of the public to walk through the bush at night time and observe the activity of nocturnal fauna especially the Western Ringtail Possum (Threatened 'Vulnerable' Fauna species) and the Common Brushtail Possum.
- 3. Fauna sightings recorded by members of the public: Survey forms were delivered to residents living directly adjacent to Mount Clarence and Mount Adelaide Bush Reserve. They were asked to fill out a survey form to the best of their knowledge recording which species of fauna they have observed in the reserve.

2.1 Trapping Survey Methodology

The Mount Clarence and Mount Adelaide Bush Reserve fauna survey was undertaken under a 'Licence To Take Fauna for Scientific Purposes' issued to Sylvia Leighton as a *Land For Wildlife* Officer of the Department of Environment and Conservation. The methodology for the project was reviewed and accepted by the WA State Animal Ethics Committee. Written permission was received from the City of Albany to undertake the survey in lands vested with The City.

The challenge for this survey was to maintain site security by selecting sites which had minimal visual and recreational exposure to human users of the reserve. Another challenge was finding sites with deep soil profile allowing the installation of the pit traps to a depth of 40 cm. Many of the areas of the bush reserve contain shallow laterite rock or exposed granite outcrops. Another selection criterion was finding different vegetation associations which were typical and representative of the vegetation communities in the bush reserve (refer to Table 2 for a description of the selected vegetation associations and Figures 8 - 14 for visual representations of the sites). The final influencing component to the site selection was ensuring survey sites were not located near one of the three official Indigenous Heritage Sites registered with the Department of Indigenous Affairs for the Mount Clarence and Mount Adelaide Bush Reserve.

Seven field survey sites were selected (refer to Fig. 7 for a map of the survey site locations.) Each survey site contained five pit traps, six baited Elliott box traps and four baited wire cage traps. Due to limited trap availability some sites were only surveyed over a period of 12 months and then the traps were moved to another site. The traps were opened over five consecutive nights in different seasons of the year. The Mediterranean climate provides seasonal variation in fauna presence; frogs favour the cooler wet winter months and reptiles are sighted more often during the warmer summer months. Each pit trap was placed approximately three meters apart with a line of aluminium netting running through the distance of the five pits. The traps were left closed during the course of the day due to the risk of invasion by ants. Auditory calls were also used to help identify birds and frogs.





Fig 2 & 3: GSIT Cert IV CLM students digging in Sites 1 - 4 in March 2009



Fig 4: A cage trap which was baited with 'universal bait'



Fig 5: An Elliott Box trap which was baited with 'universal bait'



Fig 6: A pit trap with the fly wire connecting the five buckets



Fig. 7 - Approximate locations of the fauna survey sites in the Mount Clarence & Mount Adelaide Bush Reserve

 Table 2: Vegetation Association descriptions and GPS locations of each survey site. (Vegetation Associations identified using the Albany Regional Vegetation Survey, 2010, by L. Sandiford)

Site No.	GPS location of Site	Elevation (above sea level)	Dates of Survey	Description of Vegetation Community at Fauna Survey Site and brief list of main plant species present
1	S 35° 02' 04.8" E 117 ° 54' 39.6"	43 metres south side of hill close to harbour entrance	01/02/09 -30/12/09	Coastal Jarrah Open Scrub - Eucalyptus marginata, Jacksonia horrida, Adenanthos cuneatus, Acacia littorea, Taxandria theiformis, Leucopogon obovatus, Spyridium globuosum, Taxandria parviceps, Melaleuca thymoides, Desmocladus flexuosus,, Xanthosia rotundifolia
2	S 35° 01' 50.1" E 117 ° 54' 03.9"	96 Metres South side of hill below large watertank	01/02/09 -30/12/09	Peppermint low forest– Agonis flexuosa, Spyridium globulosum, Billardiera fusiformis, Bossiaea linophylla, Hibbertia cuneiformis, Rhagodia baccata, Hakea ruscifolia, Hardenbergia comptoniana, Hovea elliptica, Desmocladus flexuosus, Pteridium esculentum, Clematis pubescens, Lepidosperma effusum, Xanthorrhoea preissii, moss
3	S 35° 01' 29.8" E 117 ° 53' 52.5"	92 Metres North side of hill	01/02/09 -01/12/2010	Marri/Jarrah Woodland (some of the largest trees on Mount Clarence) - Corymbia calophylla, Eucalyptus marginata, Acacia myrtifolia, Acacia browniana, Acacia hastulata, Bossiaea linophylla, Persoonia elliptica, Persoonia longifolia, Cassytha sp., Dasypogon bromeliifolius, Hibbertia cuneiformis, Hovea elliptica, Isopogon sp., Leucopogon verticillatus, Leucopogon obovatus, Pteridium esculatum, Agonis theiformis, Xanthosia rotundifolia, Anarthria scabra
4	S 35° 01' 48.1" E 117 ° 54' 30.5"	69 Metres North side of hill	01/02/09 -30/12/09	Sheoak Open Woodland - Allocasuarina fraseriana, Nuytsia floribunda, Jacksonia spinosa, Melaleuca thymoides, , Acacia browniana, Adenanthos cuneatus, Daviesia sp., Lysinema ciliatum, Tetratheca setigera, Billardiera fusiformis,, Dampiera striata, Dasypogon bromeliifolius, Johnsonia lupilina, Drosera sp, Stylidium sp., Leucopogon obovatos, Stylidium sp., Xanthosia rotundifolia
5	S 35° 01' 39.9" E 117 ° 54' 10.8"	94 metres Faces north east near saddle of hill	01/01/10 -01/12/2010	Marri/jarrah Coastal Hills Open Forest - Corymbia calophylla, Eucalyptus marginata, Allocasuarina fraseriana, Banksia formosa, Hakea trifurcata, Bossiaea linophylla, Agonis theiformis, Acacia myrtifolia, Leucopogon obovatus, Leucopogon verticillatus, Xanthorrhoea preissii, Dasypogon bromeliifolius, Hovea elliptica
6	S 35° 01' 46.4" E 117 ° 54' 20.7"	77 metres north side of hill	01/01/10 -01/12/2010	Hakea elliptica Granite Shrubland (long unburnt site) - Hakea elliptica, Hakea trifurcata, Melaleuca thymoides, Taxandria marginata/ Taxandria augustifolium, Kingia australis
7	S 35° 01' 58.8" E 117 ° 54' 38.5"	86 metres south east side of Mt. Adelaide	01/01/10 -01/12/2010	Coastal Jarrah/Peppermint mixed mallee/open scrub - Eucalyptus marginata, Banksia formosa, Hakea elliptica, Melaleuca thymoides, Anarthria prolifera, Leucopogon obovatos

- 12 -



Fig. 8: Site 1 - Coastal Jarrah Open Scrub



Fig. 9: Laura Rice at Site 4 - Sheoak Open Woodland on the lower slopes of Mt. Adelaide



Fig. 10: Site 2 - Peppermint Low Forest



Fig. 11: Site 3 - Marri/Jarrah Woodland



Fig. 12: Adrian Chester at Site 6 -Hakea elliptica Granite Shrubland (long unburnt)



Fig. 13 Site 5 - Marri/jarrah Coastal Hills Open Forest



Fig. 14: Site 7 - Coastal Jarrah Peppermint Mixed Mallee/Open Scrub

2.2 Spotlighting Survey Methodology

Spotlighting walks in the Mount Clarence and Mount Adelaide Bush Reserve have been coordinated by *Land For Wildlife* in the Albany District since 2002 and advertised to encourage participation by the general public. The main goal of these 'night stalks' is educational. It provides the opportunity for school children and members of the public to walk through the bush at night time and observe the activities of nocturnal fauna.

The availability of spotlighting walks was promoted to the community through school liaison, local newspapers and occasionally on the local radio. *Land For Wildlife* has mapped out specific bush walks on Mount Clarence and Mount Adelaide that are most suitable for taking groups at night time and that have a high chance of sighting the larger possums. An Emergency Response Plan for the spotlighting excursions was compiled and group leaders were also provided with guidance on how best to manage a small tour group along a trail at night time. Parents were informed that they must accompany children and take all responsibility for their safety. The City of Albany Insurance covered any liability for injuries.

The Albany DEC office received the phone calls from interested participants and would allocate the person to a group. They would provide details of the meeting place and say that a team leader would meet them at a particular time. It was important to try and keep the groups to a small size (10 people or less). The team leader would be provided with a group list, a spotlighting torch and a map of which trail they were to walk. The *Land For Wildlife* Officer would seek out the team leader after the event and get them to pinpoint on an aerial map where they had identified possums along their walk trail. Some of this data was kept on record and unfortunately some of this data was not retained.

2.3 Fauna Sightings Recorded by Members of the Public - Survey Methodology

A survey form was compiled to seek input from local residents who live in houses adjoining the Mount Clarence and Mount Adelaide Bush Reserve. The survey was seeking the observations from the local residents concerning the fauna sightings they had experienced over the last two decades.

The forms were delivered to every resident living directly adjacent to the Mount Clarence and Mount Adelaide Bush Reserve. There were 145 survey forms handed out. The forms were delivered by hand as this was the easiest and most efficient way to get the mail to each residence. A deadline for the return of the survey forms was given to make sure there was enough time for the data to be collected and documented. To boost the profile of the survey a media release was placed in the local newspaper (see Appendix 2).

The survey form was compiled so that it was detailed enough to provide the information needed but also easy enough to fill out and understand, so that residents would be confident to complete the form and return it. An educational element was added to the survey by providing identification guides. A visual aid was compiled with coloured photos of the smaller mammals and frog species known to occur in the area (unfortunately there were too many bird species to include this identification guide). A web page reference to hear the different frog species calls was also included. The photos were detailed enough so the major differences between the animals could be easily viewed. The photos also had a short description attached giving the size and colour of the animal.

The survey form was organised in a 'tick the box' format listing the species and categories of where the animal was seen and a timeframe e.g. regularly, occasionally, once. There was a column to identify when the animal was last seen. The bird species survey sheet was separate to the mammal, reptile and amphibian sheet due to the large number of bird species recorded on the Australian Bird Atlas database occurring in the Albany area. This form was also in a 'tick the box' format but only provided information if the bird had been seen or not. A reply paid envelope was also given to return the survey forms to the City of Albany.

Trapping Survey Results 3.1

It was intended that there would be at least four trapping sessions in each of the four typical seasons experienced in Albany. However, the extremely wet and cold conditions for the planned winter session in 2009 caused the traps to be closed and this session was cancelled. It was also found that the recreational visitation levels to the Mount Clarence and Mount Adelaide Bush Reserve in the high tourism season of summer made this an unsuitable time to carry out the trapping due to site security.

The full results for the whole of the trapping survey can be found in Appendix 1. For the purposes of this report these results have been collated into the tables below representative of each of the major groups of trapped animals; mammals, amphibians, reptiles and invertebrates. The more difficult to identify species such as skinks required reference keys to confirm their identification and the invertebrates have only been identified to their class or order (due to the lack of expertise in this field). Photos of all surveyed animal species were taken to provide a record of their presence.

Trapping Survey Results - Mammals 3.1.1

Species Name	Site 1	Site 2	Site 3 Year 1	Site 3 Year 2	Site 4	Site 5	Site 6	Site 7	Total
Western Bush Rat Rattus fuscipes	20	11	23	15	12	28	33	30	172
Southern Brown Bandicoot Isoodon obesulus	1			1			2		4
Western Ringtail Possum Pseudocheirus occidentalis						2 sighted in trees at site	1 sighted in tree at site		3
Common Brushtail Possum Trichosurus vulpecula subsp. vulpecula			1	1					2
Grey Bellied Dunnart Sminthopsis grisoventer								1	1
Honey Possum Tarsipes rostratus								1	1
Feral Black Rat Rattus rattus		4		1		1	1		7
Feral House Mouse Mus musculus		2							2





Fig. 15 & 16: The nocturnal Western Bush Rat (Rattus fuscipes) with its tail length no longer than its body length. The bush rat can be impacted by habitat disturbance and inappropriate fire regimes as it requires good understorey.



Fig. 17: In comparison to the Western Bush Rat is the Feral Black Rat (*Rattus rattus*) has a tail length longer than its body length. There was a notably strong population of these animals at Site 2 which is a site that has experienced understorey disturbance due to two infrastructure instalments nearby (water tank and firebreak)





Fig. 18 & 19: Western Ringtail Possum (*Pseudocheirus occidentalis*) sighted in trees at Site 6 early in the morning. It is listed as 'Vulnerable' on the Threatened Fauna list under the Commonwealth Environment Protection and Biodiversity Conservation (EPBC) Act 1999. These possums particularly enjoy feeding in Peppermint trees (Agonis flexuosa). They will also feed in Marri (Corymbia calophylla) and Jarrah (Eucalyptus marginata) woodland/forest areas and in banksia woodland



Fig. 20 & 21: The Common Brushtail Possum (Trichosurus vulpecula subsp. vulpecular) caught in a cage trap. This possum is very territorial and relies on the presence of old trees with hollows for shelter.



Fig. 22 & 23: Southern Brown Bandicoot (Isoodon obesulus) caught in both cage traps and a pit trap. This Priority 5 (DEC Threatened Fauna List) species forages in leaf litter and digs conical shaped holes looking for beetle larva and fungi. This ground dwelling species is especially vulnerable to predation by foxes, cats and dogs.



Fig. 24 & 25: Honey Possum (Tarsipes rostratus) was caught in a pit trap next to a Banksia formosa (pictured) thicket. These animals are reliant on an all year round nectar supply so the proteaceous rich vegetation association present in the Mount Clarence and Mount Adelaide Bush Reserve are very important.





Fig. 26 & 27: Grey Bellied Dunnart (Sminthopsis grisoventer) is a carnivorous ground dwelling animal. It is strictly nocturnal and forages under leaf litter feeding mainly on insects and small lizards which are over 3 cms in size.

3.1.2 Trapping Survey Results - Amphibians

Table 4: Total amphibians species captured/sighted/heard at each trapping site								
Species Name	Site 1	Site 2	Site 3	Site 4	Site 5	Site 6	Site 7	Total
Quacking Frog Crinia georgiana			1	2	2			5
Clicking Frog Crinia glauerti					1			1
False Western Froglet/Western Sign Bearing Froglet Crinea insignifera & C.pseudinsignifera			1			1		2
Moaning Frog Heleioporous eyrei							2	2
Western Banjo Frog Limnodynastes dorsalis			1					1
Slender Tree Frog Litoria adelaidensis			1					1
Motorbike Frog Litoria moorei						-	1	1



Fig. 2 : Moaning Frog (Heleioporous eyrie). The frogs distinctive call was used to help with identification



Fig. 29: Motorbike Frog (Litoria moorei)



Fig. 30: False Western Froglet/Western Sign Bearing Froglet (Crinea insignifera & C.pseudinsignifera). The frogs' calls were used to help with identification



Fig. 31: Clicking Frog (Crinia glauerti). The frog's call was used to help with identification




Fig. 32 & 33: Western Banjo Frog (Limnodynastes dorsalis) with a fairly distinct line down the middle of its back with a protruding gland on the upper surface of the frog's hind leg calf.



Fig. 34 & 35: Quacking Frog (Crinea Georgiana) is a slightly larger frog than the other Crineas with all individuals having a bright red patch in their groin and red or golden patches on the upper eyelids (call is also distinctive)




Fig. 36 & 37: Tree Frog (Litoria adelaidensis) is a larger frog dependant on water bodies to lay its eggs. It is very variable in colour and can be cream coloured through to lime green through to brown. The darker strip down through its eye and on the side of its body is one of its distinctive identification features (Litoria adelaidensis images courtesy WA Museum)

3.1.3 Trapping Survey Results – Reptiles

Table 5: Total reptile species captured at each site								
Species Name	Site 1	Site 2	Site 3	Site 4	Site 5	Site 6	Site 7	Total
King's Skink Egernia kingii					3	9	1	13
Four Toed Mulch Skink Hemiergis peronii subsp. peronii			3	1			2	6
The Five Toed Mulch Skink Hemiergis initialis initialis						2		2
Southwestern Cool Skink Acritoscincus trilineatum					2	1		3
Varanus rosenbergii sighted not caught		x						1
Red Legged Ctenotus Ctenotus labillardieri	2					2		4



Fig. 38: The Four Toed Mulch Skink (Hemiergis peronii subsp. peronii)



Fig. 39: The Southwestern Cool Skink (Acritoscincus trilineatum)





Fig. 40& 41: The King's skink (Egernia kingii) caught in both pit traps and Elliott Box traps

[



Fig. 42 & 43: The Red Legged Ctenotus (Ctenotus labillardieri) with its breeding colours of a yellow belly

Fig. 44: The Five Toed Mulch Skink (Hemiergis initialis initialis)

3.1.4 Trapping Survey Results - Invertebrates

Species Name	Site 1	Site 2	Site 3	Site 4	Site 5	Site 6	Site 7	Total
Scorpion Cercophonius sp.				1	1	1		3
Wolf Spider Lycosa sp.	3	1	4			-		8
Red Dot Spider Mygalomorph Spider		1		1				2
Cricket Order Orthoptera	1		1	23				25
Millipede Order - Diplopoda	2	3	7				2	14
Ground Beetles Family - Carabidae	2	2	5	3				12
Bull ants Family Formicidae	1							1
Amphopoda landhoppers		Many						Many
weevil						1		1
Unknown black hairy Mygalomorph Spider							1	1
Green beetle Family - Cleridae			1					1
Centipede Order - Craterostigmorpha			1					1



Fig. 45: Scorpion (Cercophonius sp.)




Fig. 46: This wolf spider is a (Lycosa sp.) and was regularly caught in the pit traps and spotted during the nightstalks.





Fig. 47 & 48: This spider appears to have its lungs external to its body on its upper abdomen leaning it toward the group of Mygalomorph spiders



Fig. 49: This 'Red dot' spider is possibly also in the ancient group of Mygalomorph spiders which includes the trapdoor spider group




Fig. 50 : This spider is similar to a wolf spider but a bit narrower in the body and legs possibly in the genus Miturga.





Fig. 51: A millipede in the Order - Diplopoda

Fig. 52: A ground beetle from the Family Carabidae



Fig. 53: Possibly one of the water strider group of insects in the Gerromorpha group



Fig. 54: Possibly in the leaf beetle group – of the family Chrysomelidae



Fig. 55: Occasionally one of the Gastropod land snails would drop into the pit traps



Fig. 56: One of the weevils in the family Curculionidae

3.2 Spotlighting Survey Results

Due to the large number of different voluntary spotlighting leaders and the different types/age of the spotlighting groups over the years, the collection of the possum sighting data was not always a priority. Unfortunately some of the data was not collected and recorded from the walks. However, sightings that were submitted were recorded and are presented in Table 7. These sightings have been placed on an aerial map of the Mount Clarence and Mount Adelaide Bush Reserve (presented in Fig. 58). The spotlighting does have its limitations in that it has only ever been based around the suitable walking trails for guiding groups. Therefore the results do not give an indication of use by the larger possums in areas of the bush reserve where there are no walking trails. Spiders were also sighted during spotlighting with the silver eyes of the wolf spiders sighted on the tree trunks and on the ground. The large orb weaver spiders (*Eriophora* sp.) occurred seasonally and sometimes had their web spanning right over the walking trail (two metres wide).

Table 7: Spotlighting tours run between 2002 and 2011 looking for Ringtail Possums (RTP) and Brushtai	1
Possums (BTP).	

Month/Year	School Group	No of Participants	No. of Possums seen
23 rd May 2002	Spencer Park Community School	107	6 RTPs & 3 BTPs
30 th May 2002	Albany Community Nightstalk	33	9 RTPs & 2 BTPs
12 th June 2002	Yakamia Primary School Yr 2/3	64	8 RTPs & 2 BTPs
23 rd July 2002	Albany Community Nightstalk	4	4 RTPs
August 2002	Yakamia Primary School Yr 3-4	60 students & 25 adult	No records kept
12 th Sept. 2002	Albany Community Nightstalk	40	4 RTPs & 2 BTPs
9 th Oct. 2002	Albany Community Nightstalk	30	No sightings
Dec. 2002	Yakamia Primary School Yr 6-7	35 students	No records kept
27 th Feb. 2003	Albany Community Nightstalk	24	2 RTPs
18 th March 2003	Little Grove Primary School Yr 3	48 participants	11 RTPs & 3 BTPs
19 th June 2003	Yakamia School Yr 2	50 students & 20 adults	3 RTPs & 1 BTPs
11 th March 2004	Training DEC Bushrangers Students	40 participants	No records kept
16 th March 2004	Little Grove Primary School	60 participants	No records kept
4 th May 2005	Bremer Bay Primary School	40 students & 10 adult	No records kept
26 th May 2005	Yakamia Primary School	Over 60 participants	2 RTPs & 2 BTPs
14 th June 2005	Albany Primary School, Year 2	Over 60 participants	No records kept
27 th Feb. 2006	Albany Primary School, Year 2	40 participants	No records kept
3 rd August 2006	Yakamia Primary School – Year 4	25 students & 12 adults	No records kept
27 th July 2009	Yakamia Primary School- Year 2	45 kids & 25 adults	4 RTPs & 1 BTP
12 th May 2009	Community Nightstalk	20 people	No records kept
31 st March 2010	Little Grove Primary School	35 students & 20 adults	20 possums sighted
28 th Aug. 2011	Yakamia Primary School, Year 3	39 students & 20 adults	No records kept



Fig. 57 & 58: The Yakamia Year 3 group out spotlighting in 2011 looking for the orange glowing eyes of the larger possums. They need to observe the tails and ears of the possums to get a positive identification as to whether they are Western Ring Tailed Possums (thin tail) or Brush Tailed Possums (big 'brushy' tail and bigger ears)

Fig. 59: Aerial map showing location where Common Brushtail Possums have been found during the spotlighting tours between 2002 and 2011 and the data collected from these walks



Fig. 60: Aerial map showing location where Western Ringtail Possums have been found during the spotlighting tours between 2002 and 2011 and the data collected from these walks



3.3 Results of Fauna Sightings Recorded by Members of the Public

Of the 145 survey forms were delivered, 46 residents filled out and returned their survey forms. This provided a 32% response rate. Four phone calls were also received that reported positive sightings of Southern Brown Bandicoots, Western Ringtail Possums and Common Brushtail Possums all on Mount Clarence. One of the callers also reported seeing an Echidna on Monumental Mason Road, another said they had nearly run over an echidna over on Marine Drive in 2003 (K. Baker), and another caller stated they saw an Echidna on The Boardwalk in 2010.

 Table 8: Survey Results for sightings of native animals by members of the public in the vicinity of Mount

 Clarence and Mount Adelaide Bush Reserve.

Animals on Mt Clarence	Bush	Yard	Regul- arly	Occas- ionally	once	Last sighting
Western Grey Kangaroo	7	1		4	3	2007
Short Beaked Echidna	2				2	2006
Yellow Footed Antechinus (Mardo)	L. Land	2			2	2005
Common Dunnart	1	1			1	2000
Southern Brown Bandicoot (Quenda)	35	28	22	14	2	2009
Western Pygmy Possum (Mundarda)	-					
Honey Possum (Noolbenger)	2	1		1	2	2009
Western Ringtail Possum	15	23	15	8	2	2009
Common Brushtail Possum	13	13	11	4	2	2009
Bat	3	5	1	5	1	2009
Western Bush Rat (Mootit)	6	6	2	6	2	2009
Motorbike Frog	4	9	6	3		2009
Quacking Frog	4	2	3	-	-	
Slender Tree Frog		10		6	3	2009
Spotted Thigh Frog		3	-	3	-	
Bleating Frog		1			1	
Moaning Frog	-	2		2		2009
Glauert's Frog	1			1		2008
Unknown Frog		2		1	1	2008
Banjo Frog (Pobblebonk)	4	5	3	2		
Geckoes	13	32	23	8		2009
Legless Lizards	2	9	5	4		
Long Necked Turtle	2			1	1	2000
King Skink	30	33	34	2	1	2009
Bob Tail Skink	13	19	7	12	1	2009
Skink (other)	4	10	7	2		2009
Racehorse Goanna (Rosenberg's Monitor)	20	11	2	14	6	2009
Blind Snakes						
Carpet Python						
Crowned Snake				1		
Tiger Snake		1			1	
Dugite	1			1		
Feral Cat	11	11	8	4	1	2009
Feral Fox	7	4		3	5	2009
Feral Black Rat	9	24	8	11	1	2009
Feral Mice	6	22	7	13	1	2009

Table 9: Survey Results for public sightings of bird species in the vicinity of Mount Clarence and Mount Adelaide Bush Reserve.

111		
Birds Species Observed by Albany	Number	Birds Spec
Residents on the edges of Mount Clarence and Mount Adelaide	of public sightings	Residents Clarence a
Australasian Darter	1	Eurasian Co
Australasian Gannet	1	Fairy Tern
Australasian Grebe	1	Fan-tailed (
Australasian Pipit	1	Galah
Australian Magpie	29	Golden Whi
Australian Pelican	5	Great Corm
Australian Racing Pigeon	1	Grey Butch
Australian Raven	28	Grey Curray
Australian Reed-Warbler	1	Grey Fantai
Australian Ringneck	7	Grey Plover
Australian Shelduck	2	Grey Shrike
Australian White Ibis	4	Grey Teal
Australian Wood Duck	15	Ground Par
Baudin's Black Cockatoo	7	Hoary-head
Black Swan	4	Horsfield's
Black-faced Cuckoo Shrike	16	Inland Thor
Black-faced Wood swallow	2	Jacky Winte
Black-shouldered Kite	4	Laughing Do
Blue-billed Duck	1	Laughing Ko
Blue-breasted Fairy-wren	5	Little Black
Brown Falcon	1	Little Eagle
Brown Goshawk	3	Little Egret
Brown Honeyeater	6	Little Pied C
Brown Quail	1	Magpie Lark
Brown Song lark	1	Masked Owl
Brown-headed Honeyeater	1	Mountain D
Brush Bronzewing	2	Musk Duck
Carnaby's Black Cockatoo	12	Nankeen Ke
Caspian Tern	1	New Holland
Chestnut Teal	2	Northern Ma
Collared Sparrowhawk	1	Pacific Black
Common Bronzewing	23	Pacific Gull
Common Sandpiper	1	Pallid Cucko
Crested Pigeon	6	Peregrine Fa
Crested Tern	2	Pied Cormon
Dusky Moorhen	1	Purple Swan
Dusky Wood swallow	3	Purple-crow
Eastern Barn Owl	1	Rainbow Bee
		Red Wattleb

and the second sec	
Birds Species Observed by Albany Residents on the edges of Mount	Number of public
Clarence and Mount Adelaide Eurasian Coot	sightings
Fairy Tern	1
Fan-tailed Cuckoo	
Galah	3
Golden Whistler	25 14
Great Cormorant	14
Grey Butcherbird	7
Grey Currawong	16
Grey Fantail	10
Grey Plover	1
Grey Shrike-Thrush	3
Grey Teal	2
Ground Parrot	1
Hoary-headed Grebe	1
Horsfield's Bronze Cuckoo	2
Inland Thornbill	1
Jacky Winter	2
Laughing Dove	3
Laughing Kookaburra	28
Little Black Cormorant	20
Little Eagle	3
Little Egret	1
Little Pied Cormorant	
Magpie Lark	23
Masked Owl	1
Mountain Duck	4
Musk Duck	
Nankeen Kestrel	3
New Holland Honeyeater	22
Northern Mallard	1
Pacific Black Duck	1
Pacific Gull	4
Pallid Cuckoo	6
Peregrine Falcon	2
Pied Cormorant	1
Purple Swamphen	4
Purple-crowned Lorikeet	
Rainbow Bee-eater	3
Red Wattlebird	1

Birds Species Observed by Albany Residents on the edges of Mount Clarence and Mount Adelaide	Number of public sightings
Red-capped Parrot	19
Red-capped Robin	1
Red-eared Firetail	12
Red-tailed Black Cockatoo	5
Red-winged Fairy-wren	10
Restless Fly Catcher	1
Rock Parrot	2
Rufous Treecreeper	2
Rufous Whistler	3
Sacred Kingfisher	5
Scarlet Robin	4
Sharp-tailed Sandpiper	1
Shining Bronze Cuckoo	1
Silver Gull	12
Silvereye	23
Singing Honeyeater	3
Sooty Oystercatcher	1
Southern Boobook	10
Southern Emu-wren	2
Splendid Fairy-wren	11
Spotted Pardalote	9
Square-tailed Kite	3
Straw-necked Ibis	3
Striated Pardalote	3
Swamp Harrier	1

Birds Species Observed by Albany Residents on the edges of Mount	Number of public
Clarence and Mount Adelaide	sightings
Tawney-crowned Honeyeater	1
Tawny Frogmouth	7
Tree Martin	2
Varied Sittella	1
Wedge-tailed Eagle	4
Weebill	1
Welcome Swallow	8
Western Greygone	
Western Rosella	23
Western Spinebill	10
Western Wattlebird	10
Western Yellow Robin	3
Whiskered Tern	1
Whistling Kite	3
White-bellied Sea Eagle	1
White-breasted Robin	6
White-browned Babbler	1
White-browned Scrubwren	4
White-cheeked Honeyeater	5
White-faced Heron	3
White-naped Honeyeater	2
White-necked Heron	1
Willie Wagtail	20
Yellow-billed Spoonbill	1
Yellow-rumped Thornbill	4

4.0 Discussion

4.1 Trapping Surveys

The Mount Clarence and Mount Adelaide small animal trapping survey in 2009 – 2010 revealed 33 different species of terrestrial fauna; eight mammals, eight frogs, six reptiles and 11 different kinds of insects. Even though these species were found inside their normal boundary of distribution, they are an interesting record indicating which species are still surviving in this inner urban bush reserve which has high exposure to the impacts of human habitation on its boundaries.

It would be very useful to have permanent monitoring trapping stations within the reserve to collect fauna data over a long period of time. This would allow data to be collected which might indicate changes in the population levels of the different fauna species. It might also allow surveying in the different seasons and in other vegetation associations in the bush reserve. However, it is very difficult to maintain site security from human disturbance within this particular bush reserve and the risk of the traps being tampered with is too high. It is also a very costly exercise to carry out fauna survey trapping and *Land For Wildlife* does not have a budget to carry out a longterm project like this.

4.2 Spotlighting Surveys

The spotlighting surveys particularly focused on locating the presence of the two larger nocturnal arboreal possums; the Common Brushtail Possum and the Western Ringtail Possums which is listed as 'Vulnerable' on the Threatened Fauna list under the Commonwealth Environment Protection and Biodiversity Conservation (EPBC) Act 1999. Over the nine years of spotlight sightings a pattern began to be observed as to where the two species of possums were located in the Mount Clarence and Mount Adelaide Bush Reserve. Repeated sightings indicated that the Brushtail Possums are restricted to the tall marri/jarrah forest and woodlands where the trees are old enough to have formed hollows. The Western Ringtail Possums, on the other hand, seem to be able to live in most vegetation associations where the vegetation structure is about two metres and taller. If there are no hollows present the Western Ringtail Possum will weave a drey (large enclosed nest about 30 x 30cm in size) to sleep in and leave their young. Therefore they tend to have been sighted all over the bush reserve wherever spotlighting walks were carried out.

The spotlighting does have its limitations in that it has only ever been based around the suitable walking trails for guiding groups. Therefore the results do not give an indication of the extent of use by the larger possums in areas of the bush reserve where there are no walking trails.

4.3 Public Survey Providing Fauna Sighting Records

The knowledge about the presence of different fauna species residing in the Bush Reserve from the local residents living in houses adjoining the Mount Clarence and Mount Adelaide Bush Reserve is also invaluable. The public survey provided fauna sighting records that the small animal trapping survey did not record. It provided confirmation of sightings of particular species which had been rumoured to be present in the bush reserve but no official sightings had been recorded. These animals included; the Western Grey Kangaroo, the Echidna, the Yellow Footed Antechinus, bats, a Long Necked Turtle, geckoes and two species of snake. It also provided an extensive list of birds (125 species) that members of the public see and observe living and breeding in the reserve. The birds ranged from very large birds of prey like the Sea Eagle, Wedge Tailed Eagle and Southern Boobook Owls through to very tiny birds like the Pardalotes, Thornbills and Blue Wrens. All of these birds have very different feeding niches and habitat requirements.

Some of the notable results from the public sightings include:

- No Western Pygmy Possum sightings at all
- Two Echidna sightings in 2006
- Possible sightings of Yellow Footed Antechinus in 2005 (stated as 'possible' as these animals are difficult to identify unless up close)

- Possible sighting of the Common Dunnart in 2000 (stated as 'possible' as these animals are also difficult to identify unless up close)
- A few Honey Possum sightings were recorded
- Kangaroo sightings (there is a colony by the old harbour pilot homestead that is increasing in numbers)
- The absence of Carpet Python, Blind Snakes and Crowned Snakes
- Minimal sightings of tiger snakes and dugite snakes
- Long Necked Turtle sightings (these are usually recorded near Lake Seppings)
- The large number of geckoes, Bobtails, King Skinks and goannas recorded by residents
- The large number of Kookaburras sighted for the bird survey (probably due to their loud call)
- The number of Pardalote sightings (some sightings stated that the pardalotes were nesting in mud banks on their properties as well)
- The presence of Western Spinebills and Red-Eared Firetail Finches who are quite shy
- The sightings of Carnaby's Cockatoos (which have not recently been officially been recorded in the MountClarence area and are possibly Baudins Cockatoo)
- The presence of all four local cuckoo species
- The number of Southern Boobook Owls (probably due to their distinctive call at night)

Of course, when using data supplied by the general public there is always the possibility of incorrect identification of particular species so some records are treated with a bit of uncertainty. It has been suggested that the survey forms could have been improved in their layout, design and with the amount of information supplied (possibly the bird survey form was too long and did not provide any information on 'where' the bird was sighted). Possibly, if the survey form had been simpler, there would have given a higher response rate than the 32% achieved.

4.4 Habitat Requirements for the Different Fauna Species

The fauna survey has revealed that there are very healthy and diverse populations of fauna in Mount Clarence and Mount Adelaide Bush Reserve ranging from the soil dwelling invertebrates through to large terrestrial. Each species has very specific habitat requirements so that it achieves a continuous supply of food and enough shelter to carry out breeding. Like all healthy ecosystems many of these species are co-dependent on the presence of the other fauna species to hold everything in balance.

The Mount Clarence and Mount Adelaide Bush Reserve is notable for having very strong populations of the western bush rat in most vegetation associations. Possibly the minimal presence of natural predators like the snakes in the bush reserves has allowed this ground dwelling mammal to expand in population. It is an aggressive territorial species and would make it difficult for other ground dwelling mammals like the common dunnart to live in the same site.

There is also minimal presence of the small possums; the Honey Possum and the Western Pygmy Possum. Both are dependent on having a year long supply of nectar. The Mount Clarence and Mount Adelaide Bush Reserve has poor interconnection to other large blocks of bush in the near vicinity making it very difficult for small animals like the small possums to seek food outside the boundaries of the bush reserves.

The spotlighting survey revealed that Common Brushtail Possums are restricted to areas where there are large trees which contain hollows. There are only a few sites in the Mount Clarence and Mount Adelaide Bush Reserve which contain old enough marri/jarrah woodland for the hollows to be present. The possums are competing with bats and birds that also need these hollows for breeding as well.

Some non-local native species of animals are relatively new residents in the reserve and these include the Galah and the Sulphur Crested Cockatoos. Kookaburra's were also introduced to Western Australia from Victoria around the 1880's. There are also feral animals like the European Rat, House Mouse, Fox, Cats, Rabbit, European Honey Bee and the Argentine Ant. All have all been recorded as living up in the reserve. It is very difficult to carry out any form of feral animal control in this bush reserve as it is inner urban and there is danger and risk to recreational users.

5.0 Conclusions

The Mount Clarence and Mount Adelaide Bush Reserve Fauna Survey 2002 – 2010 presents the results of three different forms of survey to determine which species of native fauna still reside in the Mount Clarence and Mount Adelaide Bush Reserve area. Each component had a priority goal of increasing public awareness about the local native fauna that reside in the Mount Clarence and Mount Adelaide Bush Reserve and provided the opportunity for members of the public to see some of the smaller animas up close. It was revealed that there are definitely more than 165 different species of fauna; 15 mammals, eight frogs, six reptiles, 11 different kinds of insects and over 125 different sorts of birds. Bats were not surveyed in this project and this could be easily done in the future using a sonic recorder. The invertebrates could also be surveyed in much more detail as the number of species will probably be in the hundreds.

It is hoped that the data presented in this report will assist the City of Albany to carry out management of the Mount Clarence and Mount Adelaide Bush Reserve to help protect the special habitat areas in the bush reserve and will also provide some ideas about future fauna surveys to increase the species diversity list and monitor any change in fauna population numbers.

Some of the management practices that could be developed to protect the special habitat components of the bushland to ensure the longevity of the native fauna populations include:

- ensuring there is a mosaic of different aged vegetation,
- the very old marri/jarrah forest areas are protected from fire to preserve the hollows,
- rocks and logs are left on the ground for ground dwelling fauna, leaf litter is left to ensure soil dwelling fauna have food and shelter,
- proteaceous rich vegetation communities are mapped and protected from dieback and short fire intervals,
- recreational activities are managed so that longterm damage is not caused to special habitat areas,
- disturbance of understorey is minimised by infrastructure installations
- ensuring dog owners keep their dogs on a leash whilst using the bush walking trails

The Mount Clarence and Mount Adelaide Bush Reserve is a very beautiful bush reserve and has the potential to remain a healthy, biodverse 'treasure' for future generations of people to enjoy. It is one of Western Australia's easy access habitat areas to view the Threatened Western Ringtail Possum and other Priority fauna species like the Southern Brown Bandicoot. The most rewarding component of this project was being able to share the pleasure that people experience when they 'get up close' to their local native animals out in the natural environment.



Fig. 61: A Brushtail Possum going up its home tree to its hollow



Fig. 62: Land For Wildlife Community Night Stalk on the Mount Clarence and Mount Adelaide walk trails in 2003

Bibliography

Albany, City of. (2006). Council Management Plan, City Mounts Management Plan May 2006, City of Albany.

Bold Park Botanic Gardens and Parks Authority: http://www.bgpa.wa.gov.au/bold-park July, 2012

Bush B., Maryan B., Browne-Cooper R., Robinson D., 20007: Reptiles and Frogs in The Bush: Southwestern Australia, University of Western Australia Press.

Churchill, S. 2008: Australian Bats, 2nd Edition, Jacana Books, Allen & Unwin

Cooper, B. (2009): Biological Survey of Mt. Clarence, Great Southern Institute of Tecnology, Cert. IV, CLM Unit, Dept. of Primary Industries, Unpublished Report

Department of Indigenous Affairs: http://www.dia.wa.gov.au/, November 3rd, 2009

Kings Park Botanic Gardens and Parks Authority: www.bgpa.wa.gov.au/kings-park, July, 2012

Sandiford E.M., Barrett, S.: 2010 Albany Regional Vegetation Survey, Extent, Type and Status, Department of Environment and Conservation, WA, Unpublished Report

Storr, G.M., Smith, L.A., Johnstone, R.E., 1999: Lizards of Western Australia, Skinks, University of Western Australia Press.

Storr, G.M., Smith, L.A., Johnstone, R.E., 1983: Lizards of Western Australia, II Dragons and Monitors, Western Australia Museum.

Storr, G.M., Smith, L.A., Johnstone, R.E., 1986: Snakes of Western Australia, Western Australia Museum.

Storr, G.M., Smith, L.A., Johnstone, R.E., 1990: Lizards of Western Australia, III, Geckos and Pygopods, Western Australia Museum.

Strahan, R., 2008: The Mammals of Australia, 3rd Edition, The Australian Museum Trust/Queensland Museum

Triggs, B., 1996: Tracks, Scats and Other Traces, A Field Guide to Australian Mammals, Oxford University Press, Melbourne

Appendix

- 1 Fauna trapping survey data for Mount Clarence and Mount Adelaide Bush Reserve
- 2 Media releases related to Mount Clarence and Mount Adelaide Bush Reserve Fauna Survey Project
- 3 A Spotlighting Nightstalk Recording Sheet
- 4 Survey sheets delivered to residents who lived adjoining the reserve
- 5 Volunteers at the trap lines for the Mount Clarence and Mount Adelaide Bush Reserve Fauna Survey

Fauna Surveying Results - Sept. 2009 10/09/2009 – 15/09/2009 (spring session)

Day 1 - Thursday,10th Sept. clear skies Day 2 - Friday,11th Sept. clear skies, 11 degrees

Day 3 - Saturday,12th Sept. clear still night, (Site 2, 3 traps not opened) Day 4 – Sunday,13th Sept., cloudy, 17 degrees (half of site 3 traps not opened) Day 5 – Monday,14th Sept. cloudy, 17 degrees, no wind (Laura in field)

-	Pit 1	Pit 2	Pit 3	Pit 4	Pit 5	Elliot 1	Elliot 2	Elliot 3	Elliot 4	Elliot 5	Elliot 6	Cage 1	Cage 2
Day 1													See all
Site 1										Rattus fuscipes		Rattus fuscipes X 2	Rattus fuscipes
lite 2	Amphopoda landhoppers		1 mygalomorph spider 2 millipedes				Rattus fuscipes	Rattus fuscipes			Rattus fuscipes		Rattus rattus
Site 3		Wolf spider X 2		millipede		Rattus fuscipes	Rattus fuscipes	Rattus fuscipes	Rattus fuscipes	Rattus fuscipes			Rattus fuscipes
Site 4			Crinea insignifera or C.pseudinsignifera			Rattus fuscipes	Rattus fuscipes			Rattus fuscipes	Rattus fuscipes		
Day 2													
Site 1		2 black ground beetles		1 stick insect			Rattus fuscipes		Rattus fuscipes	Rattus fuscipes	Rattus fuscipes		
Site 2			Rattus fuscipes		Rattus rattus	Rattus fuscipes	Rattus fuscipes	Rattus fuscipes		Rattus fuscipes	Rattus rattus		
Site 3						Rattus fuscipes							
Site 4						Rattus fuscipes	Rattus fuscipes		Rattus fuscipes				
Day 3													
Site 1		Wolf spider	Wolf spider Bull ant	Hemiergis peronii	Rattus fuscipes								
Site 2													
Site 3	Millipedes g.beetles cricket	Millipedes g. beetles	ground beetles	Rattus fuscipes	Millipede g.beetles								
Site 4								and a second		-			

Compiled by Sylvia Leighton

Appendix 1

1

Trapping Survey Data

Sheets

Fauna Surveying Results - Sept. 2009 10/09/2009 – 15/09/2009 (spring session)

	Pit 1	Pit 2	Pit 3	Pit 4	Pit 5	Elliot 1	Elliot 2	Elliot 3	Elliot 4	Elliot 5	Elliot 6	Cage 1	Cage 2
Day 4													
Site 1		Millipede cricket	Rattus fuscipes	Skinny legged spider		Rattus fuscipes	Rattus fuscipes	Isoodon obesulus juvenile	Rattus fuscipes		Rattus fuscipes		
Site 2	Ctenotus skink	Skinny legged spider		Hemiergis peronii 2 beetles	millipede								
Site 3	Millipede beetle	millipedes	millipedes			Rattus fuscipes	Rattus fuscipes	Rattus fuscipes	Rattus fuscipes		Rattus fuscipes	Trichosurus vulpecula	Rattus fuscipes
Site 4	millipede	Scarb beetle crickets	Crickets Scarab beetle	<i>Crinia</i> georgiana Crickets	Crinia georgiana								
Day 5				2									
Site 1		Wold spider	Rattus fuscipes		Rattus fuscipes X 2	Rattus fuscipes	Rattus fuscipes		Rattus fuscipes				
Site 2	Ctenotus skink millipede	millipede	Red dotted spider			Rattus fuscipes	Rattus fuscipes		Rattus fuscipes		Rattus rattus		
Site 3			Red dotted spider	spider	millipede					Rattus fuscipes	Rattus fuscipes	Rattus fuscipes	
Site 4			20 crickets	scorpion		Rattus fuscipes	Rattus fuscipes	Rattus fuscipes	Rattus fuscipes	5 1	Rattus fuscipes		

Compiled by Sylvia Leighton

27/04/2010 - 02/05/2010 (autumn session) Fauna Surveying Results - April 2010

Day 1 – Wednesday, 29th April, clear still night, 13 degrees, lots of dew (ring tailed possum sighted at Site 6) Day 2 - Thursday 30th April. clear night, 14 degrees in morning, lots of dew

Day 3 - Friday, 31 st April clear still night, 13 degrees, no dew

Day 4 - Saturday, 1 st May, a bit of rain during the night, fine in the morning

Day 5 - Sunday, 2 nd May. overcast, 14 degrees in morning, fine in the morning

Site 3 was not opened until Day 2 for this trapping session

	Pit 1	Pit 2	Pit 3	Pit 4	Pit 5	Elliot 1	Elliot 2	Elliot 3	Elliot 4	Elliot 5	Elliot 6	Cage 1	Cage 2
Day 1													1919
Site 5		Rattus		Egernia		Rattus		Crinia		Rattus			
o., c		fuscipes		kingii		fuscipes		georgiana		fuscipes			
Site 6										Rattus fuscipes			
Site 7				Egernia kingii	Sminthopsis grisoventer		Egernia kingii	Rattus fuscipes	Rattus fuscipes			Rattus fuscipes	
Day 2													
Site 5							Rattus fuscipes	Rattus fuscipes					
Site 6		Acritoscincus trillineatum				Rattus fuscipes						Isoodon obesulus	
Site 7						Rattus fuscipes		Rattus fuscipes		Rattus fuscipes	Rattus fuscipes	Rattus fuscipes	Rattus fuscipes
Day 3								-					and the second
Site 3			<i>Limnodynastes</i> dorsalis Banjo frog										
Site 5			Egernia kingii	Rattus fuscipes		Rattus fuscipes						Rattus fuscipes	Rattus fuscipes
Site 6						Rattus fuscipes					Rattus fuscipes	Rattus fuscipes	
Site 7						Rattus fuscipes	Rattus fuscipes		Rattus fuscipes	Rattus fuscipes		Rattus fuscipes	

Fauna Surveying Results - April 2010 27/04/2010 – 02/05/2010 (autumn session)

	Pit 1	Pit 2	Pit 3	Pit 4	Pit 5	Elliot 1	Elliot 2	Elliot 3	Elliot 4	Elliot 5	Elliot 6	Cage 1	Cage 2
Day 4						1111		-			20016		
Site 3			Hemiergis peronii										
Site 5													Rattus fuscipes
Site 6	Crinea pseudinsignifera					Rattus fuscipes	Rattus fuscipes						,
Site 7	,	Hemiergis peronii			Rattus fuscipes Heileioporous eyreii	,,	Rattus fuscipes	Rattus fuscipes	Rattus fuscipes		Rattus fuscipes	Rattus fuscipes	Egernia kingii
Day 5													
Site 3						Rattus fuscipes	Rattus fuscipes	Rattus fuscipes	Rattus fuscipes				Rattus rattus
Site 5	scorpion					<i>JI</i>	Rattus fuscipes	Jacoper	Jusepus				Rattus fuscipes
Site 6	Rattus fuscipes					Rattus	Rattus	Rattus	Rattus			Rattus	Rattus
Site 7	X2					fuscipes	fuscipes	fuscipes	fuscipes			rattus	fuscipes

Compiled by Sylvia Leighton

Page 4

Fauna Surveying Results - Sept. 2010 20/09/2010 – 26/09/2010 (spring session)

Day 1 – Tuesday, 21st Sept. , clear still night, 13 – 20 degrees, ¾ moon

Day 2 - Wed., 22nd Sept. clear night, 8 degrees in morning (volunteers present: Jalisa, Megan, Ella)

Day 3 - Thursday, 23rd Sept. clear still night,

Day 4 – Friday, 24th Sept. overcast, warm (ring tailed possum and motorbike frog sighted whilst opening traps in afternoon)

Day 5 – Saturday, 25th Sept. overcast, 12 degrees in morning

	Pit 1	Pit 2	Pit 3	Pit 4	Pit 5	Elliot 1	Elliot 2	Elliot 3	Elliot 4	Elliot 5	Elliot 6	Cage 1	Cage 2
Day 1													
Site 3						Rattus fuscipes						Rattus fuscipes	
Site 5	Crinea glauteri		Acritoscincus trilineatum	Acritoscincus trilineatum				Rattus fuscipes		Rattus fuscipes			Rattus fuscipes
Site 6		Egernia kingii X 2	1 scorpion	Egernia kingii X 2				Rattus fuscipes		Rattus fuscipes			Rattus fuscipes
Site 7							Rattus fuscipes	Rattus fuscipes		Rattus fuscipes			OWOB
Day 2													
Site 3							Rattus fuscipes						Trichosurus vulpecula Brush trail possum
Site 5											Rattus fuscipes		Rattus fuscipes
Site 6	Egernia kingii					Rattus fuscipes		Rattus fuscipes	Egernia kingii X 2			Rattus fuscipes	Rattus fuscipes
Site 7		Tarsipes rostratus											

	Pit 1	Pit 2	Pit 3	Pit 4	Pit 5	Elliot 1	Elliot 2	Elliot 3	Elliot 4	Elliot 5	Elliot 6	Cage 1	Cage 2
Day 3													
Site 3					Hemiergis peronii							Rattus fuscipes	OWOB
Site 5		Crinea georgiana					Rattus fuscipes	Egernia kingii		Rattus fuscipes			Rattus fuscipes
Site 6		Ctenotus skink Egernia kingii		1 weevil Egernia kingii			Rattus fuscipes	Rattus fuscipes	Rattus fuscipes	Rattus fuscipes			Isoodon obesulus
Site 7				Trapdoor spider						Rattus fuscipes		Rattus fuscipes X 2	
Day 4													
Site 3					Rattus fuscipes	Rattus fuscipes	Rattus fuscipes					Rattus fuscipes	Rattus fuscipes
Site 5			Acritoscincus trilineatum			Rattus fuscipes	Rattus fuscipes	Rattus fuscipes	Rattus fuscipes			OWOB	Rattus rattus –
Site 6				Ctenotus skink			Rattus fuscipes	Rattus fuscipes	Rattus fuscipes				Rattus fuscipes
Site 7						Rattus fuscipes			Rattus fuscipes		Rattus fuscipes		Rattus fuscipes
Day 5													
Site 3			Crinea georgiana	1 green beetle 1 centipede		Rattus fuscipes						Isoodon obesulus	Rattus fuscipes
Site 5						Rattus fuscipes		Rattus fuscipes			Rattus fuscipes		Rattus fuscipes
Site 6		Hemiergis initialis initialis x 2		Acritoscincus trilineatum			Rattus fuscipes	Rattus fuscipes				Rattus fuscipes	Rattus fuscipes
Site 7				Hemiergis peronii millipede	Heleioporous evrei		5				Rattus fuscipes	Rattus fuscipes	Rattus fuscipes

Fauna Surveying Results - Sept. 2010 20/09/2010 – 26/09/2010 (spring session)

Compiled by Sylvia Leighton

Page 6

Appendix 2 – Media Releases



If you regularly see some of our special native animals in and around Albany, TAFE student Bobby Cooper wants to hear from you.

Please report animal sightings

NESTLING among large bush re-serves and rolling hills, Albany harbours some special native animals, which are quite at home in our gardens and backyards.

Living side by side with the bustling city, they enjoy re-serves such as Mt Adelaide and Mt Clarence.

But we do not know enough about them, according to a partnership of Great Southern TAFE, Department of Environment and Conservation's Land for Wildlife program and the City of Albany. Together, this group is carry-

ing out a fauna survey, about native animals such as the southern brown bandicoot and western ring-tailed possums.

TAFE student Bobby Cooper is appealing to residents for local knowledge and reports of fauna sightings, especially unusual sightings, such as honey pos-sums on the boardwalk trail, or echidnas on Mt Adelaide.

Mr Cooper has distributed a survey to local residents, and hopes to collect data as part of his Diploma of Conservation and Land Management. The information will also be

passed on to the City of Albany,

which has recognised the impor-tance of biodiversity throughout Albany's reserves, and the fragile balance required for native animal survival in the face of fire, disease, predation by feral animals and loss of habitat.

The information will help the City to protect fauna habitat as it manages the reserves in the future.

If you have sighted a native animal you would like to be recorded in the survey please contact Sylvia Leighton at the local DEC office on 9842 4522, or Bobby Cooper on 0417 440 869.

Albany Advertiser Newspaper, August, 2009

The Weekender, Aug. 5th

Early start for fauna survey trappers

STUDENTS from Great Southern Institute of Technology (GSIT) have been up early and checking traps as part of a Land For Wildlife Mt Clarence fauna survey.


Over five nights the Certificate IV Conservation and Land Management students recorded 49 native western bush rats, one bandicoot, three ring-tailed possums, a sand frog, a banjo frog, a false western froglet, a Nichols toadlet and three species of skink.

During the course they carried out flora and fauna surveys in the local bush under instruction from Albany DEC's Land For Wildlife officer Sylvia Leighton.

GSIT student Peter Mills said the group was disappointed not to see smaller mammals like honey possums, pygmy possums and dunnarts in the surveys.

"Possibly the impacts of being an inner urban bush reserve is affecting the ecological balance. The native bush rats are tough little animals so possibly resist predation by the feral cats and foxes up in the reserve," he said.

A report will be submitted to the City of Albany at the end of 2010.



, 2010

RAT TRAP: GSIT students Liana Annos and Peter Mills with a box trap containing a native western bush rat. Vol 18, No 40

OCTOBER 7, 2010



Possum find a surprise

A SMALL mammal fau- "It's so important to keep na survey in the inner urban Mt Clarence bush reserve turned up a surprise for young naturalists recently.

During the Land For Wildlife (LFW) pro-gram's final trapping session, a small honey possum was found curled up at the bottom of one of the pit traps. "We found the honey-

possum in a site which had a lot of flowering Dryandra formosa," Department of Environment and Conservation LFW Officer Sylvia Leighton said.

"It's really special to know that this little mammal is still able to find enough food and shelter up on Mt Clarence and survive the predation from the feral animals." Members of the newlyformed Albany Young Naturalist Club got out of bed very early so they could be on site by 5.45am for the survey.

"They had the pleasure of helping to release the western ring-tailed posdifferent kinds of animals that were caught in the traps," Ms Leighton said.

"It was wonderful to see our young naturalists out in the bush participating in this project.

our future generations in touch with nature.

"It helps to give them a sense of place and a connection to the landscape in which they live."

The Albany Young Naturalist Club is coordinated by the local Western Australian Museum for children between the ages of four and 16 years.

The project has been co-ordinated for the past two years by Ms Leighton. targeting smaller mammals such as possums, dunnarts and antechinus to see if they were surviving in the inner urban bushland reserve.

It has been support-ed by volunteers from Great Southern Institute of Technology, the local Bushcarer Association and Friends of Mt. Clarence.

Land For Wildlife has also been running spotlighting evenings in the reserve for more than 10 years, monitoring the location of the endangered

sum and brush-tailed possums within the reserve.

A report collating all data will be submitted to the City of Albany by Land For Wildlife at the end of 2010.

Marsupial Nightstalk

4 K	Luke Coney's Group	Sandra Gilfillan's Group	ASHS Val Davies's Group	Sylvia Leighton's Group	Possum Stranglers (P Wilkins)	Porn Possums (J Davies and A Harvey)	Animal Finders (S Maciejews ki)	Night Owls (David Mcnamara)	Aqua Planers (P Bunn)
No. of people	5	5	6	17	5	6	5	7	6
Quenda (Isoodon obesulus)					diggings	diggings	diggings		
Western Ringtail Possum (Pseudocheirus occidentalis)	4	1		3	2	2			
Brushtail possum (<i>Trichosuarus vulpecula</i>)			1	2	1				_
Rodent sp.	1.5	1.0			1				
King skink (Egernia kingii)		1.1					10		
Quacking Frog (<i>Crinia</i> georgiana)		I. Star	1 (heard) .	2			- ñ		
Motorbike Frog (<i>Litoria</i> moorei)		1 i.			4.000				1
Banjo Frog (<i>Limnodynastes</i> <i>dorsalis</i>)								~	1
Bat sp.	7			1.1.1	N				1
Spiders	Yes	1					5	lots	
Rabbit						2			
Tawny Frogmouth Owl	1	1						1	
Dove sp.		1			1				
White Striped Mantiff Bat	1.00	1 (heard)			D	1.00	1.000		

Appendix 3 – A sample spotlighting recording sheet

Appendix 4 – The survey form sent to residents adjoining the Mount Clarence and Mount Adelaide Bush Reserve

Dear Resident,

We are currently conducting a survey of the animals inhabiting the Mt Clarence area for our Diploma in Conservation and Land Management at Albany TAFE campus. The data recorded will be used by the City of Albany to incorporate into a management plan for the area, especially in regards to fire regimes and preserving animal habitats. We have conducted a trapping survey but still need more information that hopefully you are able to help us with. This will give us greater understanding of the types of species still located on Mt Clarence and their location.

If you could please take the time to fill in this short survey form by the 14th of September and post it back in the pre paid envelope provided it would be greatly appreciated.

Yours sincerely

Fauna Survey of Mount Clarence & Mount Adelaide Bush Reserve

Your Address:

Please tick the boxes that apply to you. If you haven't seen an animal just leave the space blank.

Have you seen any of these animals on Mt Clarence?	Bush	In Your Yard	Regularly	occasionally	once	Last sighting e.g. 1991
Western Grey Kangaroo	1			I REAL PROPERTY.		
Short Beaked Echidna				1		
Yellow Footed Antechinus (Mardo)						
Common Dunnart					1	
Southern Brown Bandicoot (Quenda)						
Western Pygmy Possum (Mundarda)		-		-		1
Honey Possum (Noolbenger)		-				
Ring Tail Possum			1	-		1
Brush Tail Possum				-		
Bat			-			
Western Bush Rat (Mootit)	1	1				
Motorbike Frog			-			
Quacking Frog					-	
Slender Tree Frog			•		1	
Spotted Thigh Frog	-	t				
Bleating Frog		2000				
Small Western Froglet	-				-	1
Glauert's Frog	-					
Lea's Frog						
Banjo Frog (Pobblebonk)	-				1.	
Geckoes						
Legless Lizards	-				1	
Long Necked Turtle		-			-	
King Skink					1	
Bob Tail Skink					1	
Skink (other)					1	
Racehorse Goanna (Rosenberg's Monitor)						
Blind Snakes	100	_				
Carpet Python	1	1	-		-	
Crowned Snake		-				
Tiger Snake						
Dugite	1				1	
Ferals						
Feral Cat			-			
Fox						
Rat		_			120	
Mice						

Thank you!



Honey Possum Long snout with stripes on its back



Pygmy Possum (Mundarda) Similar to a house mouse but with a shorter snout and rounder head



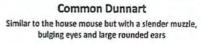
Ring Tail Possum Smaller ears than the Brush Tail Possum with a prehensile short-furred tail



Brush Tail Possum Large ears and a bushy tail which can be black or white in colour



Western Bush Rat o the European rat but with a shorter tail Sothern Brown Bandicoot (Quenda) Larger than a rat with a long snout and short tail Yellow Footed Antechinus (Mardo) In between the size of a rat and a mouse, it has distinctive rings around its eyes. Longish snout. Carnivorous.



Note: Frogs species are very hard to identify, if you would like to learn more or hear their calls visit www.frogwatch.museum.wa.gov.au



Moaning Frog Heleioporus eyrei Ground-dweiling species with robust body and short limbs.Dark brown or grey mottled with creamy colours.



Motorbike Frog Litoria moorel Large power powerful frog. Colour can vary from green mottled with gold to almost completely dark brown (colder climates).



Slender Tree frog Litoria adelaidensis Has a uniform back colour ranging from a pale brown to bright green.Dark bold lines down the sides of head and body.



Glauert's Frog Crinio glauerti mall ground-dwelling frog rarely exceeding 2 cm. The back may be smooth r have a number of ridges. Colour can range from black, brown to grey.



Lea's Frog Geocrinia leal Small climbing frog growing to a maximum of 2.5cm, the back is dark brown surrounding a central colour of grey or black.



Bleating Frog

Small ground-dwelling frog with a maximum length of 2.5cm. The back has a number of bumps and ridges. Colour varies with blotches of browns, greys and blacks.



Banjo Frog Limnodynastes dorsalis A large ground-dwelling frog up to 7.5cm. Grey or dark grren in colour with numerous dark brown blotches and a thin yellow line running from nose to tail.



Spotted-thighed Frog Litoria cyclarhyncha A close relative to the motorbiže frog but more brilliantly coloured. Thighs have distinctive pale yellow patches. Feet are are unwebbed.



Quacking Frog Crinia georgiana A medium sized ground-dwelling frog with highly variable colour patterns of dark brown, light tan and grey. All have a distinctive red patch in the groin and red, yellow or gold upper eyelids.

BIRDS YOU HAVE OBSERVED IN YOUR GARDEN

For those Bird Watchers amongst you, please place a tick W in the box next to the bird species that you have observed in your garden or in the bush reserve near your property.

- White-browed a Scrubwren Shy Heathwren 0 **Rufous Fieldwren** 0 Tawny-crowned o Honeyeater Brown Honeyeater 0 New Holland Honeyeater White-cheeked 0 Honeyeater Brown-headed 0 Honeyeater White-naped Honeyeater 0 White-browed Babbler ò 0 Western Whipbird Varied Sittella 0 Black-faced Cuckoo-0 shrike White-winged Triller 0 Crested Shrike-tit n. Golden Whistler 0 **Rufous Whistler** 0 Grey Shrike-thrush 0 Dusky Woodswallow 0 Black-faced ö Woodswallow Grey Butcherbird o Australian Magpie 0 Grey Currawong 0
- Grey Fantail o
- Willie Wagtail
- Australian Raven Ó
- Restless Flycatcher 0
- o Magpie-lark
- Jacky Winter 0
- Scarlet Robin 0
- Red-capped Robin 0
- Hooded Robin 0
- Western Yellow Robin o
- White-breasted Robin 0

- Southern Scrub-robin Australian Reed-Warbler Little Grassbird
- 0 Rufous Songlark 0
 - Brown Songlark
- 0

ò.

0

- Silvereye 0
- White-backed Swallow 0
- Welcome Swallow o
- 0 Tree Martin
- **Red-eared** Firetail 0
- Australasian Pipit 0
- Weebill 0
- Western Gerygone D
- Yellow-rumped 0 Thornbill
- 0
- Western Thornbill
- Inland Thornbill 0
- Spotted Pardalote 0
- Striated Pardalote 0
- Western Spinebill o
- o Singing Honeyeater White-eared Honeyeater 0
- Purple-gaped Honeyeater 0
- Yellow-plumed 0
- Honeyeater
- Yellow-throated Miner 0
- Spiny-cheeked 0
- Honeyeater
- Western Wattlebird o
- Red Wattlebird 0
- White-fronted Chat 0
- Horsfield's Bronze-Ö Cuckoo
 - Shining Bronze-Cuckoo 0
 - Pallid Cuckoo 0
- Fan-tailed Cuckoo 0
- Southern Boobook o
- Eastern Barn Owl 0

- Laughing Kookaburra 0
- Sacred Kingfisher 0
- Rainbow Bee-eater 0
- Noisy Scrub-bird 0
- **Rufous** Treecreeper 0
- Splendid Fairy-wren 0
- Blue-breasted Fairy-0
- wren D Red-winged Fairy-wren
- Southern Emu-wren
- o
- Western Bristlebird 0
- Red-tailed Black-0
- Cockatoo Carnaby's Black-D
- Cockatoo
- Baudin's Black-Cockatoo O
- Galah 0
- Purple-crowned Lorikeet 0
- Regent Parrot 0
- Western Rosella 0
- Australian Ringneck 0
- **Red-capped** Parrot o
- Elegant Parrot 0
- **Rock Parrot** 0
- Ground Parrot 0
- Eastern Osprey 0
- Black-shouldered Kite 0
- Square-tailed Kite 0
- White-bellied Sea-Eagle 0
- Whistling Kite 0
- Brown Goshawk 0
- Collared Sparrowhawk 0
- Spotted Harrier o
- 0 Swamp Harrier
- Wedge-tailed Eagle 0
- Little Eagle 0
- Nankcen Kestrel 0
- Brown Falcon 0
- Australian Hobby 0
- Peregrine Falcon 0

Albany Regional Bird List Prepared by Birds Australia, Western Australia Web: www.birdsaustralia.com.au/wa

0 Emu 0 Malleefowl Stubble Quail 0 Brown Quail 0 Musk Duck 0 Black Swan 0 Australian Shelduck Ô. Australian Wood Duck D 0 Pink-eared Duck Australasian Shoveler Ó Grey Teal D. 0 Chestnut Teal 0 Northern Mallard Pacific Black Duck 0 0 Hardhead 0 Blue-billed Duck Australasian Grebe 0 Hoary-headed Grebe 0 Great Crested Grebe 0 Rock Dove 0 Laughing Dove 0 Common Bronzewing 0 Brush Bronzewing 0 0 Crested Pigeon Tawny Frogmouth 0 Spotted Nightjar 0 Australian Owlet-nightjar o Fork-tailed Swift 0 Wilson's Storm-Petrel 0 White-faced Storm-Petrel 0 0 Black-browed Albatross Shy Albatross 0 Yellow-nosed Albatross 0 Southern Giant-Petrel 0 0 Flesh-footed Shearwater 0

- Sooty Shearwater
- Little Shearwater 0

- Great-winged Petrel 0 Little Penguin 0 Australasian Gannet
- 0 Australasian Darter 0
 - Little Pied Cormorant 0
- Great Cormorant 0
 - Little Black Cormorant ò
 - Pied Cormorant 0
- o Australian Pelican
 - Australasian Bittern 0
 - Australian Little Bittern 0
- 0 White-necked Heron
 - o Eastern Great Egret
 - Cattle Egret
- 0
- 0 White-faced Heron
- o Little Egret
- Eastern Reef Egret 0
- Nankeen Night-Heron 0
- Australian White Ibis 0
- 0 Straw-necked Ibis
- Yellow-billed Spoonbill 0
- Purple Swamphen 0
- 0 Buff-banded Rail
- Baillon's Crake 0
- Australian Spotted Crake 0
- Spotless Crake 0
- Dusky Moorhen 0
- Black-tailed Native-hen 0
- Eurasian Coot 0
- Australian Bustard 0
- 0 Australian Pied
- Oystercatcher 0
- Sooty Oystercatcher Black-winged Stilt
- 0
- 0 Banded Stilt
- Red-necked Avocet 0
- Pacific Golden Plover 0

- Grey Plover 0
- **Red-capped** Plover 0
- o Lesser Sand Plover
- o Greater Sand Plover
- o' Black-fronted Dotterel
- o. Hooded Plover
- Red-kneed Dotterel 0
- o Banded Lapwing
- o Masked Lapwing
 - o Black-tailed Godwit
- o Bar-tailed Godwit
 - 0 Whimbrel
 - Eastern Curlew 0
 - Terek Sandpiper 0
 - Common Sandpiper 0
 - 0 Grey-tailed Tattler
 - Common Greenshank 0
 - Marsh Sandpiper 0
 - Sharp-tailed Sandpiper 0
 - Curlew Sandpiper 0
 - Little Button-quail 0
 - Painted Button-quail 0
 - Wood Sandpiper 0
- **Ruddy Turnstone** 0
- Great Knot 0
- Red Knot 0
- Sanderling 0
- Red-necked Stint 0
- Long-toed Stint 0
- Pectoral Sandpiper 0
- Brown Skua 0
- Fairy Tern 0
- Caspian Tern 0
- 0 Whiskered Tern
- 0 Crested Tern
- Pacific Gull 0
- o Silver Gull

Please list any bird species you have sighted that may have been missed out on this list.

Please note, this list does not include vagrants.

Albany Regional Bird List Prepared by Birds Australia, Western Australia Web: www.birdsaustralia.com.au/wa

APPENDIX 5: Mount Clarence & Mount Adelaide Fauna Survey 'Vollies'



L-R: Hans Blom (GSIT tutor), Rachel Saa (WA Museum), Megan Lannigan, GSIT student, Jalisa Small, Joyce Blom, Eloise Brown & Leah Goodrem (GSIT tutor)



Bobby Cooper (GSIT) and Graeme Tracey (GSIT) taking a break from digging in pit traps - 2009



Members of the WA Museum Young Naturalists Group Albany and CLM students from the Great Southern Institute of Technology



Clearing traps early in the morning with Sylvia Leighton (DEC), Eloise Brown (GSIT), Brendan Foster (GSIT) & Adrian Chester (GSIT)



Sylvia Leighton (DEC) with Michael Baesjou (GSIT)



Members of the WA Museum Young Naturalists Group Albany with GSIT reps;Leah Goodrem, Graeme Cornish & Jason Aurisch



Sylvia Leighton (DEC) with two members of the Young Naturalists Group Albany opening traps



Three members of the Young Naturalists Group Albany – out helping to open up the traps



The CLM GSIT team in September 2010



Adrian Chester and Brendan Foster - GSIT students







Jessica Hopkins



Nancy Harrison




Rowan Smith



The experience of a Honey Possum (in torpor) in the hand – Joyce Blom




Danielle Hopkins




Going into the pit trap in the early morning



Looking at a bush rat in a cage trap



Having a feel of a skink before it is released





Views from Mount Clarence and Mount Adelaide Bush Reserve early in the morning whilst clearing the fauna survey traps