NATURE RESERVE

RESERVE NO: 17339

GOVERNMENT GAZETTE

Date Page No.

FILE NUMBER: 207/63

PURPOSE: Cons. of Flora

and Fauna 17.5.63 1325

NAME:

CLASS (Land Act):

AREA: 52.6091 ha

VESTING: W.A.W.A. 17.5.63 1319

LOCATION NO(S): Williams 11917

CLASSIFICATION: (Wildlife Act Section 12A)

LITHO: 385/80 F2,3

LOCAL AUTHORITY: NARROGIN SHIRE

Notes:

Game Reserve

purpose and whereas it is deemed expedient that Reserve 31163 for the purpose of "Research and Conservation of Flora and Fauna" as described, should be classified as of Class "A": Now, therefore I, the Governor, with the advice and consent of Executive Council do by this my Proclamation classify as of Class "A" the reserve described hereunder.

Schedule

Reserve No. 31163 (Avon Location 28224) comprising an area of 38.804 3 hectares.

Plan: Woyerling N.W. 1:25 000.

Given under my hand and the Public Seal of Western Australia, at Perth, this 21 February 1989.

> By His Excellency's Command, YVONNE HENDERSON, Minister for Lands.

GOD SAVE THE QUEEN !

Land Act 1933

PROCLAMATION

WESTERN AUSTRALIA GORDON REID, Governor, [L.S.] By His Excellency Professor Gordon Reid, Companion of the Order of Australia, Governor of the State of Western Australia.

File No. 4791/13V6.

WHEREAS by Section 31 (1) (a) of the Land Act 1933, the Governor may by Proclamation and subject to such conditions as may be expressed therein classify as of Class "A" any such lands of the Crown reserved to Her Majesty for any purpose and whereas it is deemed expedient that Reserve 29241 for the purpose of Research and Conservation of Flora and Fauna as described, should be classified as of Class "A". Now, therefore I, the Governor, with the advice and consent of Executive Council do by this my Proclamation classify as of Class "A" the reserve described hereunder.

Schedule

Reserve No. 29241 (Cockburn Sound Location 2130) comprising an area of about 253.737 9 hectares.

Plan: Perth 1:10 000 3.1

Given under my hand and the Public Seal of Western Australia, at Perth, this 21 February 1989.

> By His Excellency's Command, YVONNE HENDERSON, Minister for Lands.

GOD SAVE THE QUEEN !

Petroleum Act 1967 PROCLAMATION

WESTERN AUSTRALIA GORDON REID, Governor. [L.S.] By His Excellency Professor Gordon Reid, Companion of the Order of Australia, Governor of the State of Western Australia.

WHEREAS it is enacted by subsection (2) of section 15 and subsections (2) and (3) of section 152 of the Petroleum Act 1967 that notwithstanding the Land Act 1933 or any other Act the Governor, by proclamation, may declare that any land of the Crown or part thereof reserved for or dedicated to any public purpose under any Act and howsoever classified that—

- (a) is not Crown Land within the meaning of that expression in section 5 of the Act; and
- (b) is specified in the proclamation, is Crown Land for the purposes of the Petroleum Act 1967 and is land to which that Act applies, so long as the proclamation remains in force.

Now, therefore, I the Governor acting with the advice and consent of the Executive Council and in the exercise of the powers under subsection (2) of section 15 of the Petroleum Act 1967, do hereby declare that the land of the Crown comprising Reserve No. 39744 classified as Class "C" and set apart for the purpose of Conservation of Flora and Fauna pursuant to the provisions of the Land Act 1933 is Crown

Land for the purpose of the Petroleum Act 1967 and is land to which the Petroleum Act 1967 applies so long as this proclamation remains in force, subject to—

proposed petroleum operations being referred to the Department of Conservation and Land Management for appropriate conditions.

Given under my hand and the Seal of the State on the 14th day of February 1989.

By His Excellency's Command, JEFF CARR, Minister for Mines.

GOD SAVE THE QUEEN !

AT a Meeting of the Executive Council held in the Executive Council Chamber, at Perth, this 21st day of February, 1989 the following Orders in Council were authorised to be issued—

Land Act 1933 ORDER IN COUNCIL

File No. 3002/985.

WHEREAS by section 33 of the Land Act, 1933, it is made lawful for the Governor to direct that any Reserve shall vest in and be held by any person or persons to be named in the order in trust for the like or other public purposes to be specified in such order: And whereas it is deemed expedient that Reserve No. 40166 (Kwinana Lots 234 and 264) should vest in and be held by the Water Authority of Western Australia in trust for the purpose of "Water Supply".

Now, therefore, His Excellency the Governor, by and with the advice and consent of the Executive Council, does hereby direct that the beforementioned Reserve shall vest in and be held by the Water Authority of Western Australia in trust for the purpose aforesaid, subject nevertheless to the powers reserved to him by section 37 of the said Act.

G. PEARCE, Clerk of the Council.

Land Act, 1933 ORDER IN COUNCIL

File No. 1900/984.

WHEREAS by section 33 of the Land Act, 1933, it is made lawful for the Governor to direct that any Reserve shall vest in and be held by any person or persons to be named in the order in trust for the like or other public purposes to be specified in such order: And whereas it is deemed expedient that the Class "A"-reserves listed in the attached Schedule should vest in and be held by the National Parks and National Conservation of Flora and Faura?"

Now, therefore, His Excellency the Governor, by and with the advice and consent of the Executive Council, does hereby direct that the beforementioned Reserve shall vest in and be held by the National Parks and Nature Conservation Authority in trust for the purpose aforesaid, subject nevertheless to the powers reserved to him by section 37 of the said Act.

Schedule

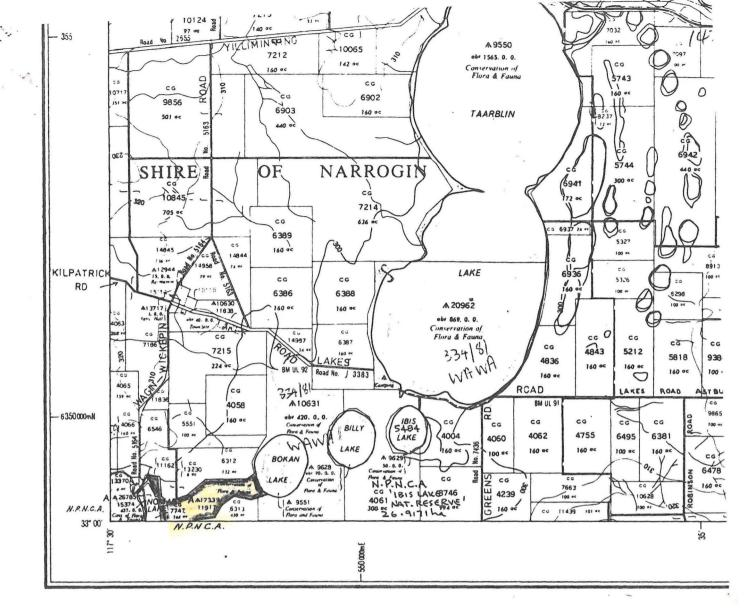
Reserve No.'s 2457, 6798, 6799, 9509, 9230 774 1800 10142, 13797, 15955, 17389, 19068, 19785, 3460, 20978, 20985, 21067, 21284, 21285, 21827, 24500, 3460, 26668, 26669, 26785, 26787, 27223, 27461, 27644, 20085, 29906, 30298, 86942, 39718.

G. PEARCE, Clerk of the Council.

Land Act 1933 ORDERS IN COUNCIL

File No. 1900/05.

WHEREAS by section 34B (1) of the Land Act 1933, it is made lawful for the Governor to revoke an Order in Council issued pursuant to section 33 of that Act. And Whereas by Order in Council dated 16 August 1988 Reserve 9714 was



WILLIAMS DISTRICT SOUTH WEST DIVISION SOUTH WEST MINERAL FIELD

PROJECTION U.T.M C.M. 117° E. ZONE 50

VERTICAL DATUM. STATE DATUM. M.S.L. (ELEVATIONS IN METRES)

HORIZONTAL DATUM: AUSTRALIAN GEODETIC DATUM 1966 (LAT. 25° 56′ 54.5615″ S)

(LONG. 133° 12′ 30.0771″ E)




PLAN: TOOLIBIN SCALE: 1150000

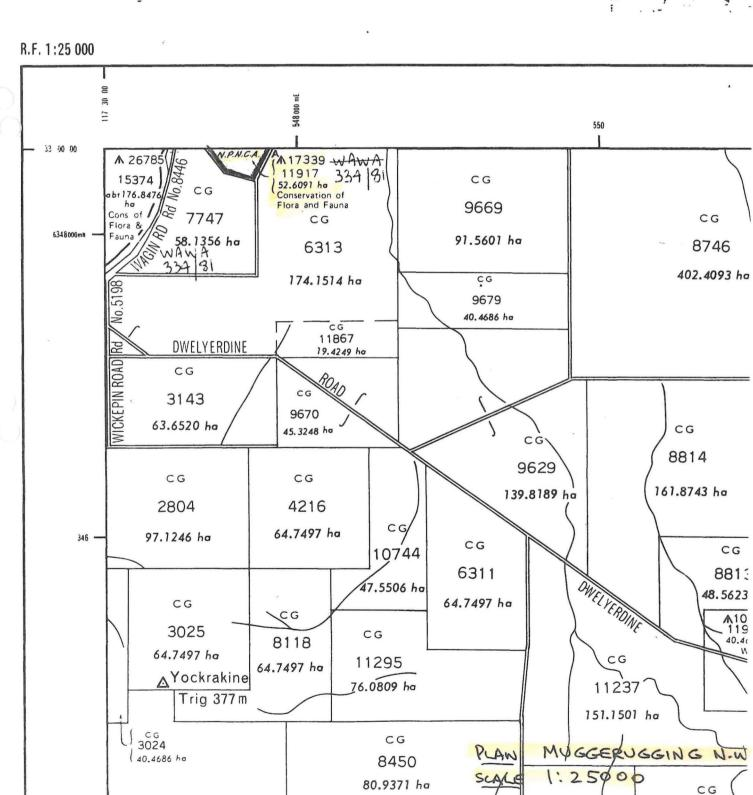
COMPILATION FROM STATE SURVEYS AND AERIAL PHOTOGRAPHY

CARTOGRAPHY BY THE MAPPING BRANCH, DEPARTMENT OF LANDS & SURVEYS, WESTERN AUSTRALIA

Crown Copyright Reserved

Locations
Agricultural Area or Estate Lot
Agricultural or Estate Boundary
Surveyed Boundary
Unsurveyed Boundary
Townsite Boundary
Coldfield Boundary
Land District Boundary
Land Division Boundary
Townsite under Local Goy't. Act
Named, un surveyed and
constructed road





CG