NATURE RESERVE

RESERVE NO: 32339

GOVERNMENT GAZETTE

Date

Page No.

FILE NUMBER:

511/69

PURPOSE:

Conservation of

Flora and Fauna

30.11.73 4426

NAME:

Lake Shaster

CLASS (Land Act):

AREA:

10517.0000 ha

30.11.73

4426

VESTING: W.A.W.A.

30.11.73

4414

LOCATION NO(S): Oldfield 1257 & 1260

CLASSIFICATION: (Wildlife Act Section 12A)

LITHO:

421/80 422/80

LOCAL AUTHORITY:

RAVENSTHORPE AND ESPERANCE SHIRES

Notes:

Game Reserve

30.8.74





DEPARTMENT OF LAND ADMINISTRATION

Perth. Western Australia 6000

32339

Your Ref.

Our Ref.

Г

2691/68 CS:LJC

Telephone Enquiries

323 1278

Executive Director DEPARTMENT OF CONSERVATION AND

LAND MANAGEMENT

Department of Conservation and Land Management 2 6 FEB 1987 COMO. W.A.

OLDFIELD LOCATIONS 1257 1260 AND 1407

I advise for your information that Executive Council has

- approved, of portion of Oldfield Location 721 being part 1. of the land comprised in Certificate of Title Volume 79 Folio 159A by way of exchange for Oldfield Location 1406 subject to the payment to the Crown of the sum of thirty one thousand dollars (\$31,000.00) to equalise the. exchange.
- 2. issued, an Order in Council, revoking the Order in Council dated November 20, 1973 whereby Reserve No. 32339 was vested in The Western Australian Wild Life Authority in trust for the purpose of "Conservation of Flora and Fauna" and approve the cancellation of the relevant Vesting Order accordingly.
- approved, of the amendment of Reserve No. 32339 (Oldfield 3. Locations 1257 and 1260) "Conservation of Flora and Fauna" to include Oldfield Location 1407 and of its area being increased accordingly.
- 4. issued, an Order in Council directing that Reserve No. 32339 (Oldfield Locations 1257, 1260 and 1407) shall vest in and be held by the National Parks and Nature Conservation Authority in trust for the purpose of "Conservation of Flora and Fauna".

Notice to this effect was published in the Government Gazette of February 6 1987 and I enclose a print showing the said amendment and the relevant Vesting Order.

Telephone: 323 1222

a Lands Clerk 195. Don't 8.88

Telex: LANDS AA93784

Telegrams: LANDWEST Perth

Would you please return to this office the superseded Vesting Order dated November 20 1973 for cancellation.

DIDECTOR

LAND OPERATIONS DIVISION

23 February 1987

Enc

Londs (Reserve arrion Sheet)

.

PD

L.196

LAND ACT, 1933 (Section 33)

VESTING ORDER

File No. 2691/68

I, Professor Gordon Reid, Companion of the Order of Australia, Governor of the State of Western Australia, do hereby, in pursuance of the powers enabling me in that behalf, and under and by virtue of the provisions of Section 33 of the Land Act, 1933, direct that Reserve No. 32339 (Oldfield Locations 1257, 1260 and 1407)

shall vest in and be held by the National Parks and Nature Conservation Authority

in trust for the following objects and purposes (that is to say)

"Conservation of Flora and Fauna"

subject nevertheless to the powers reserved to me by Section 37 of the said Act.

Given under my hand, at Perth

this 300

day

OF FEBRUARY

19 87

GOVERNOR PENS

ennystratos

KINTERIA

File No. 456/987.—That Class "A" Reserve No. 39827 (Murray Locations 232, 351, 352, 353, 579, 710, 711, 1012, 1827 and Wellington Locations 1992, 4623, 4624, 4625, 5501, 5502, 5503 and portions of 4621, 4622 and 4993) should vest in and be held by the National Parks and Nature Conservation Authority in trust for the purpose of Recreation and Enjoyment of the Natural Environment and the agreement defined in section 2 of the Alumina Refinery Agreement Act defined in section 2 of the Alumina Refinery Agreement Act 1961.

File No. 499/987.—That Class "A" Reserve No. 39840 (Murray Location 1825) should vest in and be held by the National Parks and Nature Conservation Authority in trust for the purpose of Conservation.

File No. 500/987.—That Class "A" Reserve No. 39841 (Murray Location 1826) should vest in and be held by the National Parks and Nature Conservation Authority in trust for the purpose of Conservation.

File No. 501/987.—That Class "A" Reserve No. 39842 (Murray Location 1824) should vest in and be held by the National Parks and Nature Conservation Authority in trust for the purpose of Conservation.

Now, therefore, His Excellency the Governor, by and with the advice and consent of the Executive Council, does hereby direct that the beforementioned Reserves shall vest in and be held by the aforementioned bodies in trust for the purposes aforesaid, subject nevertheless to the powers re-served to him by section 37 of the said Act.

L. E. SMITH, Clerk of the Council.

and Land Management 2 5 FEB 1937

Land Att 1933 ORDER IN COUNCIL

COMO, W.A.

File No. 2691/68

WHEREAS by section 33 of the Land Act 1933, it is made lawful for the Governor to direct that any Reserve shall vest in and be held by any person or persons to be named in the order in trust for the like or other public purposes to be specified in such order. And whereas it is deemed expedient that Reserve No. 32339 (Oldfield Locations 1257, 1260 and 1407) should vest in and be held by the National Parks and Nature Conservation Authority in trust for the purpose of "Conservation of Flora and Fauna".

Now, therefore, His Excellency the Governor, by and with the advice and consent of the Executive Council, does hereby direct that the beforementioned Reserve shall vest in and be held by the National Parks and Nature Conservation Authority in trust for the purpose aforesaid, subject nevertheless to the powers reserved to him by section 37 of the

L. E. SMITH, Clerk of the Council.

Land Act 1933 ORDER IN COUNCIL

File No. 139/97V3.

WHEREAS by section 33 of the Land Act 1933, it is made lawful for the Governor to direct that any Reserve shall vest in and be held by any person or persons to be named in the Order, in trust for any purpose specified in such Order and with power of leasing; and whereas it is deemed expedient that Reserve No. 10250 (Perth Lots 85 to 93 inclusive, 334 to 341 inclusive, 398, 451, 452, 963, 964 and 965) should vest in and be held by the City of South Perth in trust for the purpose of "Public Recreation".

Now, therefore, His Excellency the Governor, by and with the advice and consent of the Executive Council, does hereby direct that the beforementioned Reserve shall vest in and be held by the City of South Perth in trust for "Public Recreation" with power to the said City of South Perth subject to the approval in writing of the Minister for Lands to each and every lease or assignment of lease being first obtained, to lease the whole or any portion thereof for any term expiring on or before 31 December 2010, subject nevertheless to the powers reserved to me by section 37 of the said Act; provided that no such lease or assignment of lease shall be valid or operative until the approval of the Minister for Lands or an officer authorised in that behalf by the Minister, has been endorsed on the Lease Instrument, or Deed to Assignment, as the case may be.

> L. E. SMITH, Clerk of the Council.

Land Act 1933 ORDERS IN COUNCIL

WHEREAS by section 34B (1) of the Land Act 1933, it is made lawful for the Governor to revoke an Order in Council issued pursuant to section 33 of that Act.

File No. 139/97V3. And whereas by Order in Council dated 13 January 1957 Reserve 10250 was vested in the Municipality of South Perth in trust for the purpose of "Public Recreation" with power, subject to the approval in writing of the Minister for Lands being first obtained, to lease the whole or any portion thereof for any term expiring on or before 31 December 2010.

File No. 2691/68. And whereas by Order in Council dated 20 November 1973 Reserve 32339 was vested in The West-and Land Managem differential Wild Life Authority in trust for the purpose and Land Managem.

Now, therefore, His Excellency the Governor, by and with the advice and consent of the Executive Council, hereby directs that the beforementioned Orders in Council be revoked and the Vesting Orders cancelled accordingly.

L. E. SMITH, Clerk of the Council.

Water Board's Act 1904 Bunbury Water Board Proposed Loan of \$1 010 000 ORDER IN COUNCIL

A 12798.

MHEREAS by the Water Board's Act 1904 a Water Board may, with the approval of the Governor, borrow money; now therefore, the Governor of Western Australia. His Excellency Professor Gordon Reid, A. C., acting by and with the advice and consent of the Executive Council hereby approves under the provisions of section 113 of the Water Boards Act 1904, of the Bunbury Water Board borrowing the sum of one million and ten thousand dollars (\$1 010 000) from the Commonwealth Bank of Australia repayable over fifteen (15) years by seven (7) equal half-yearly instalments of principal and interest and one final payment to be made by a new loan raised to liquidate Loan 58 for the purpose of financing the construction of works referred to as Bunbury financing the construction of works referred to as Bunbury Water Board Loan No. 58.

L. E. SMITH, Clerk of the Council.

Department of The Premier and Cabinet, Perth, 23 January 1987.

IT is hereby notified for public informaton that His Excelelency the Governor has approved the following temporary allocation of portfolios during the absence of the Hon Barry Hodge, MLA for the period 21 February to 15 March 1987 inclusive.

Acting Minister for Conservation and Land Management; Environment-Hon Jeff Carr, MLA.

> D. G. BLIGHT, Director General.



File No. 501/987.

MURRAY.—No. 39842 (Conservation), Location No. 1824 (64.749 4 hectares). (Reserve Diagram 609, Public Plan Hamel NE and Nanga NW 1:25 000 (Kyabram Road).)

File No. 500/987.

MURRAY.—No. 39841 (Conservation), Location No. 1826 (64.749 8 hectares). (Reserve Diagram 611, Public Plan Nanga NW 1:25 000 (Prot Road).)

File No. 499/987.

MURRAY.—No. 39840 (Conservation), Location No. 1825 (80.936 9 hectares). (Reserve Diagram 610, Public Plan Hamel NE and Nanga NW 1:25 000 (Farley Road).)

File No. 456/987.

MURRAY AND WELLINGTON.—No. 39827 (Recreation and Enjoyment of the Natural Environment and the agreement defined in section 2 of the Alumina Refinery Agreement Act 1961), Murray Locations 232, 351, 352, 353, 579, 710, 711, 1012, 1827 and Wellington Locations 1992, 4623, 4624, 4625, 5501, 5502, 5503 and portions of 4621 4622 and 4993 (about 12 301 hectares). (Reserve Plan 272, Public Plan Marradong SW, Nalyerin NW, Nanga NW, SW, NE and SE and Tallanalla NE 1:25 000 (Muddy Landing Road).)

File No. 450/987.

COCKBURN SOUND.—No. 39826 (Conservation and the agreement defined in section 2 of the Alumina Refinery Agreement Act 1961). Location No. 2886 and Portion 1946 (about 15 418 hectares). (Reserve Plan 271, Public Plan Duncan NW, Jarrahdale NE and SE, Kelmscott SE and Yaganing NW and SW 1:25 000 (Thorpe Road).)

File No. 449/987.

COCKBURN SOUND.—No. 39825 (Conservation and the agreement defined in section 2 of the Alumina Refinery Agreement Act 1961), Location Nos. 672, 814 2887 and 2888 (about 3 727 hectares). (Reserve Diagram 613, Public Plan Jarrahdale 1:2 000 25.22 and 25.22, Peel 1:10 000 5.3, 5.4, 5.5 and 6.5 and Jarrahdale NW and SW 1:25 000 (Scarp Road).)

File No. 448/987.

AVON.—No. 39824 (Conservation and the agreement defined in section 2 of the Alumina Refinery Agreement Act 1961), Location No. 28913 (about 5 798 hectares). (Reserve Diagram 612, Public Plan Beraking NW, SW and SE 1:25 000 (Smith Road).)

File No. 455/987.

MURRAY.—No. 39823 (Conservation and the agreement defined in section 2 of the Alumina Refinery Agreement Act 1961), Location Nos. 674, 1597 and 1830 (about 2.582 hectares). (Reserve Diagram 616, Public Plan Nanga NW and SW 1:25 000 (Nanga Road).)

File No. 454/987.

MURRAY AND WELLINGTON.—No. 39822 (Conservation and the agreement defined in section 2 of the Alumina Refinery Agreement Act 1961), Murray Locations 556 to 560 inclusive, 567, 568, 569, 744 to 749 inclusive, 787, 792, 1831 and Wellington Locations 1548 to 1552 inclusive 2623, 2632, 5504, 5505 and portion 4092 (about 2 593 hectares). (Reserve Diagram 617, Public Plan Nalyerin NW and Marradon SW 1:25 000 (Long Gully Road).)

File No. 453/987.

WELLINGTON.—No. 39821 (Conservation and the agreement defined in section 2 of the Alumina Refinery Agreement Act 1961), Location Nos. 2389, 2571, 2572, 2573, 2802, 3376, 5506 and portion 3691 (about 29 331 hectares). (Reserve Plan 273, Public Plan Collie NE, Muja NW, Nalyerin NW, SW, NE and SE and Tallanalla NE and SE 1:25 000 (Asquith Road).)

File No. 452/987.

MURRAY.—No. 39820 (Conservation and the agreement defined in section 2 of the Alumina Refinery Agreement Act 1961), Location No. 1829 (about 3 028 hectares). (Reserve Diagram 615, Public Plan Nanga NW and NE 1:25 000 (Swamp Road).)

File No. 451/987.

MURRAY.—No. 39819 (Conservation and the agreement defined in section 2 of the Alumina Refinery Agreement Act 1961), Location Nos. 262, 654, 1828 and portion 620 (about 1545 hectares). (Reserve Diagram 614, Public Plan Hamel NE, Nanga NW and Pinjarra SE 1:25 000 and Dwellingup SW (Scarp Road).)

N. J. SMYTH, Executive Director.

LAND ACT 1933

Reserves

Department of Land Administration, Perth, 6 February 1987.

HIS Excellency the Governor in Executive Council has been pleased to set apart as Public Reserves the land described below for the purpose therein set forth.

File No. 3371/986.

MURRAY.—No. 39788 (Foreshore Management), Location No. 1821 (formerly portion of Murray Location 1130 and being Lot 201 on Plan 15029) (5.378 6 ha). (Public Plan Mandurah 1:10 000 1.7, 1:2 000 01-33 (Queen Parade).)

File No. 3565/981.

WICKHAM.—No. 39792 (Church Site), Lot No. 354 (4 000 square metres). (Original Plan 16664 Public Plan Wickham Townsite 1:2 000 10.34 (Carse Street).)

N. J. SMYTH, Executive Director.

AMENDMENT OF RESERVES

Department of Land Administration, Perth, 6 February 1987.

HIS Excellency the Governor in Executive Council has been pleased to approve, under section 37 of the Land Act 1933 of the amendment of the following Reserves:—

File No. 3125/96V4.—No. 6203 (Avon, Swan and Canning Districts) "Reservoirs. Aqueducts, Watercourses and Catchment Area" to exclude that portion now comprised in Avon Location 28913 as delineated and shown bordered red on Land Administration Reserve Diagram 612 and of its area being reduced to about 85 259 hectares accordingly. (Plan Beraking NW, SW and SE 1:25 000 (Dale Road).)

File No. 3467/14.—No. 16634 "Catchment Area" to exclude those portions now comprised in Cockburn Sound Location 2886 and portion 1946 as delineated and shown bordered red on Land Administration Reserve Plan 271 and Cockburn Sound Locations 672, 814, 2887 and 2888 as delineated and shown bordered red on Land Administration Reserve Diagram 613 and of its area being reduced by about 7 635 hectares, accordingly. (Plan Duncan NW, Jarrahdale NE, SE, NW and SW, Kemscott SE and Yaganing NW and SW 1:25 000, Jarrahdale 1:2 000 25.22, 25.23, Peel 1:10 000 5.3 5.4, 5.5 and 6.5).

File No. 2203/89 V3.—No. 5913 "Canning Reservoir Watershed" to exclude those portions now comprised in Cockburn Sound Locations 2886 and portion 1946 as delineated and shown bordered red on Land Administration Reserve Plan 271 and Avon Location 28913 as delineated and shown bordered red on Land Administration Reserve Diagram 612 and of its area being reduced to about 50 748 hectares accordingly. (Plan Beraking NW, SW and SE, Duncan NW, Jarrahdale NE and SE, Kelmscott SE and Yaganing NW and SW 1625 000.)

N. J. SMYTH, Executive Director.

AMENDMENT OF RESERVES

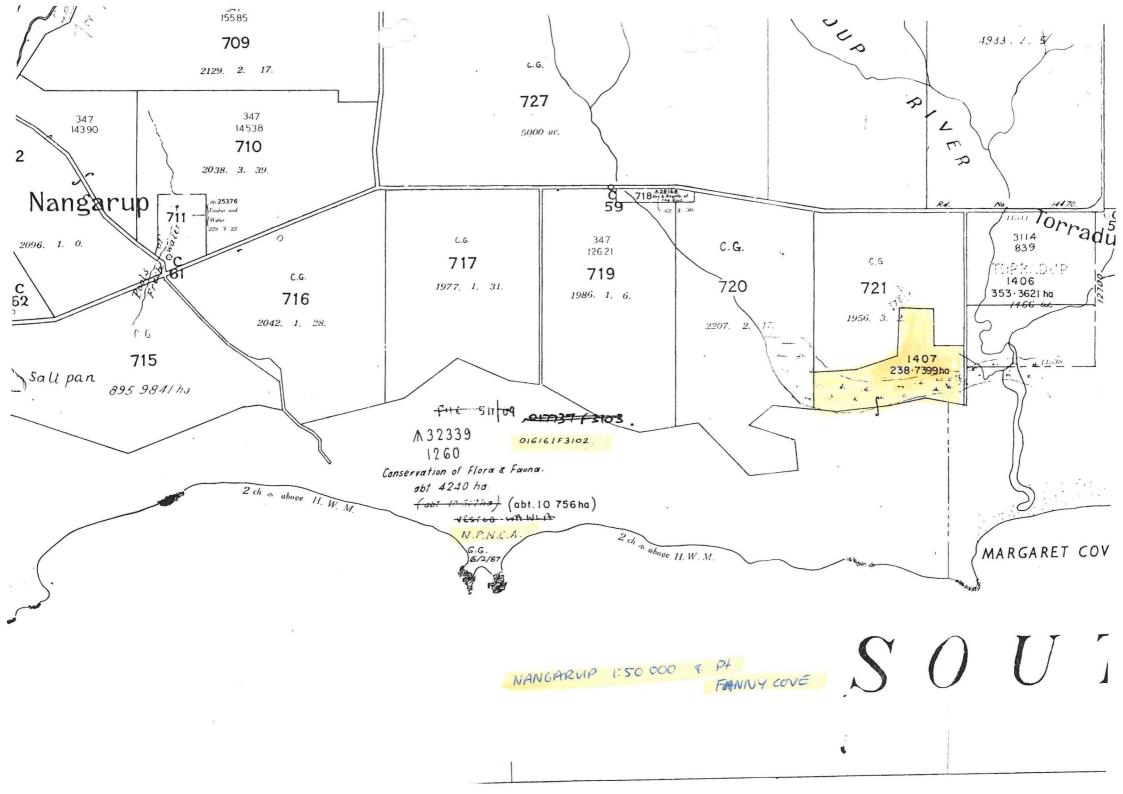
Department of Land Administration, Perth, 6 February 1987.

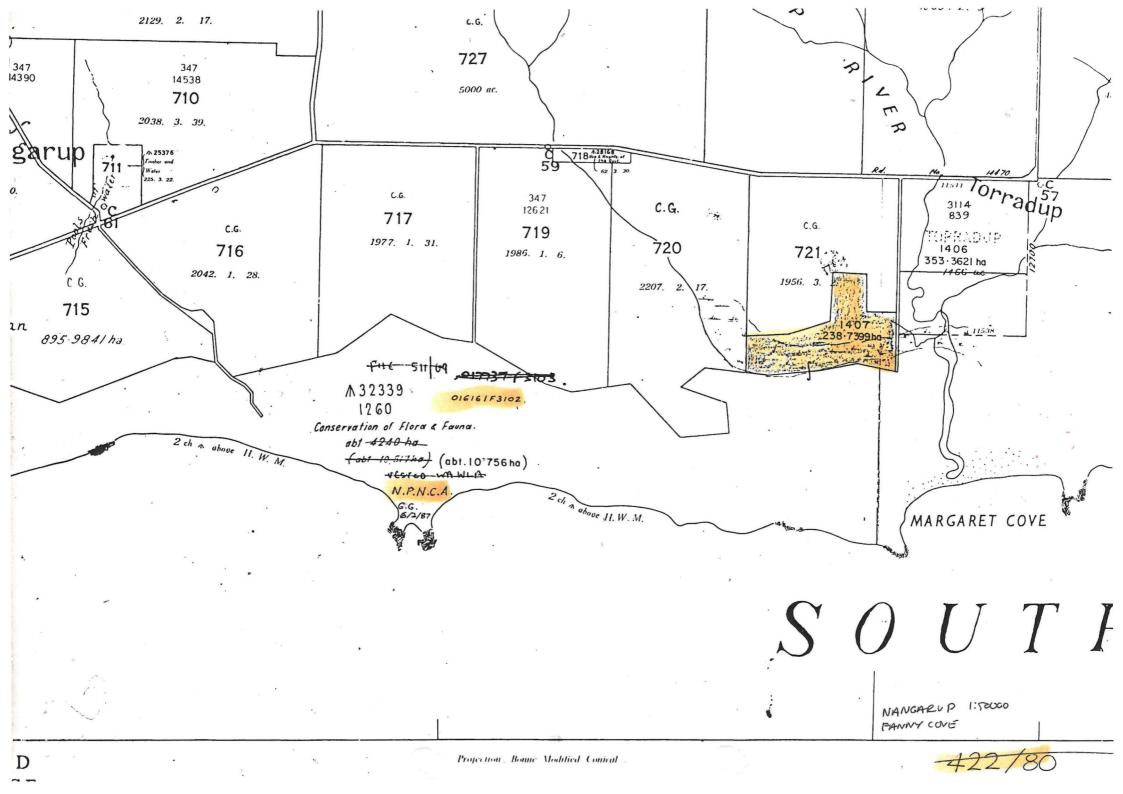
HIS Excellency the Governor in Executive Council has been pleased to approve, under section 37 of the Land Act 1933 of the amendment of the following Reserves:—

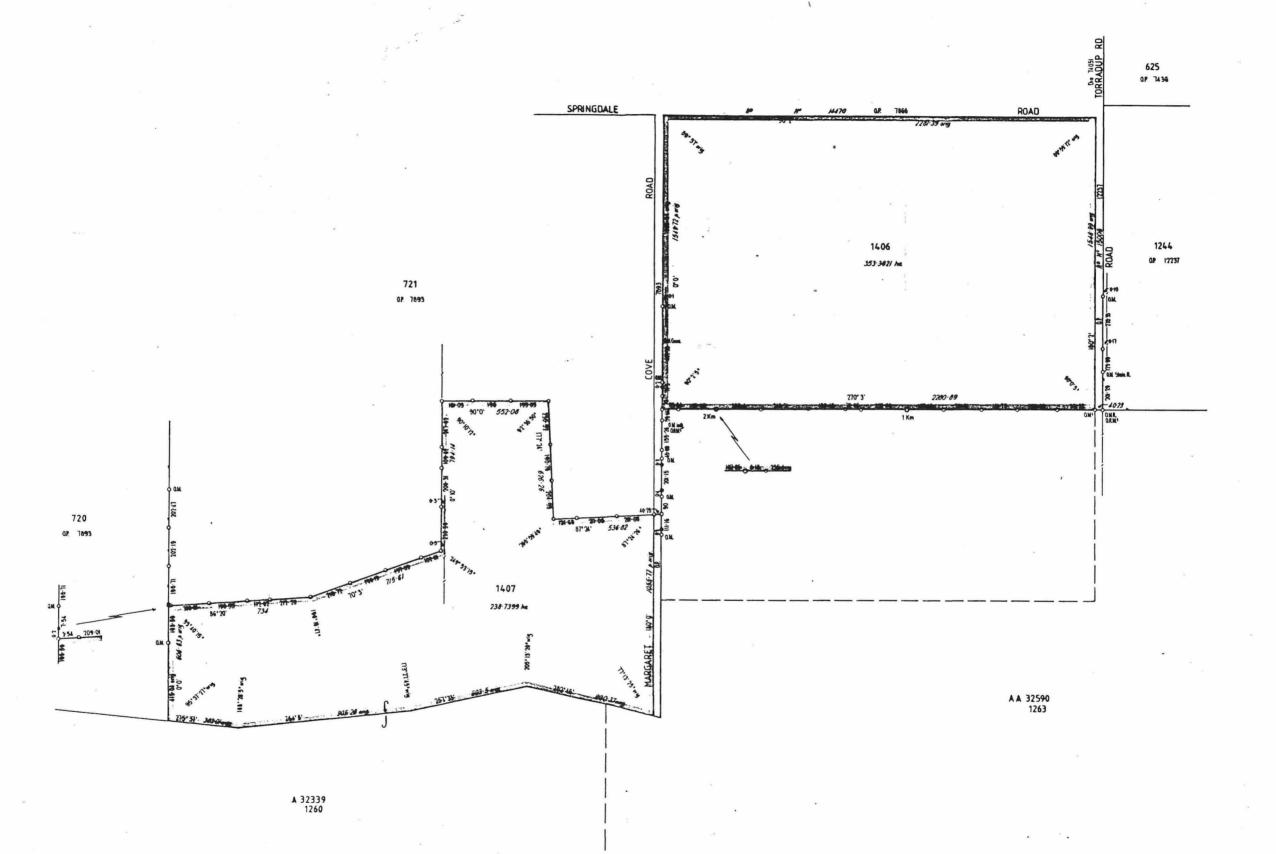
File No. 139/97V3. No. 10250 (Perth Lots 85 to 93 inclusive, 334 to 341 inclusive, 398, 451 an 452) "Recreation" to include Perth Lots 963 and 964 as surveyed and shown bordered red on Lands and Surveys Diagram 86975 and Perth Lot 965 as shown bordered red on Lands and Surveys Diagram 86976 and of its area being increased to 31.315 7 hectares accordingly. (Plan Perth 1:2 000 12.21, 12.22, 13.21 and 13.22 (Labouchere Road).)

File No. 2691/68.—No. 32339 (Oldfield Locations 1257 and 1260) "Conservation of Flora and Fauna" to include Oldfield Location 1407 as surveyed and shown bordered red on Lands and Surveys Original Plan 16124 and of its area being increased to about 10 756 hectares accordingly. (Plan 422/80 (Margaret Cove Road).)

N. J. SMYTH, Executive Director.









LANG DISTRICT OLDFIELD			FILE No. 3381 - 64 V
	LOCS 1407 (PTA 32339) & 1406		SCALE 1: 10000
SURVEYOR'S CERTIFICATE I hereby certify that this survey was performed by me personally fact under my personal supervision, inspection and field checkl, in strict accordance with the Uconsed Surveyors (Guideness of Surveyors) Regulations, 1961.	Assumpth observed at	Cate St. No. D. W. NADOOW 12 Fel 28. Compared with F.B. 2544 745	SURVEY APPROVED
	5 (2 HONCH) Finds Book No. 174 1-9 Committee 172/00	Examinal Walthook over 24 0/84 Original plan present	Procorded on Public Plan Programme On X-y Plan 127/50 ARCH 5.7/480 Cust Cust
Ugarand Surveyor.	Anthropod B & Page 20-6-64	Inspector of Plans and Surveys	DEPT OF CANOS AND SURV