

Local Authority-Shire of Yilgarn. Given under my hand and the Seal of the State on 22 November 1994.

By His Excellency's Command,

GEORGE CASH, Minister for Lands.

415-11-3-3

12.11

6347

GOD SAVE THE QUEEN !

AGRICULTURE

AG401

AGRICULTURE AND RELATED RESOURCES PROTECTION ACT 1976

Agriculture Protection Board, South Perth, 23 November 1994.

-8 DEC 1994

Pursuant to Section 37 of the Agriculture and Related Resources From the time being the Agriculture Protection Board hereby lists the classes of animals that are for the time being the subject of a declaration made under Section 35 of that Act, together with the matter protecting the UNSERVATION OF that Section in relation to each class. AND LAND MANAGEMENT

ANIMALS

Table A

(Managed Native Animals)

Table A: Native pest animals—Category A7. A management programme for each species/Butlines the area and conditions under which controls may be applied. Programmes are for the whole of the State or as indicated for each species.

MAMMALS

Agile Wallaby (Macropus agilis). Municipal districts of the Shires of Wyndham-East Kimberley. West Kimberley, Halls Creek and Broome.

Euro (Macropus robustus).

Long-haired Rat (Rattus villosissimus). Municipal district of the Shire of Wyndham-East Kimberley.

Red Kangaroo (Macropus rufus).

Western Grey Kangaroo (Macropus fuliginosus).

BIRDS

L'ERK, WOODVALE

Australian Raven (Corvus coronoides). Eucla and South-west Divisions, excluding those municipal districts within the Perth Metropolitan Region.

Australian Shelduck or Mountain Duck (Tadorna tadornoides). South-west and Eucla Divisions, excluding those municipal districts within the Perth Metropolitan Region.

Baudin's or Long-billed White-tailed Black-Cockatoo (Calyptorhynchus baudinii). Zones 5, 6 and 10, as constituted under Section 13 of the Act.

Emu (Dromaius novaehollandiae).

Galah (Cacatua roseicapilla)

Little Corella (Kimberley) (Cacatua sanguinea sanguinea). Shires of Wyndham-East Kimberley and Derby-West Kimberley.

Little Corella (Pilbara-Murchison & northern wheatbelt) (Cacatua sanguinea westralensis). Shires of Carnarvon, Greenough, Irwin, Mingenew, Perenjori and Three Springs.

Long-billed corella (northern & central wheatbelt) (Cacatua pastinator butleri). Shires of Irwin, Mingenew, Morawa, Mullewa, Perenjori and Three Springs. 20.17 Mo Colliss - for lither pla. Sec polio 258 5. Collise 6.7-95

LA403

LAND ACT 1933

DECLARATION THAT PART 1A DOES NOT APPLY

I declare under Section 27H of the Land Act 1933 that Part IA of the Act does not apply to the following proposals affecting the land specified.

Proposal	Land	DOLA File
Freehold conversion under Section 117AA of the Land Act	Lyndon Location 153 being held under Crown Lease 218/1988	420/1988
Sale—Section 118A(3)	All that portion of Road No. 998 now comprised in the land the subject of Office of Titles Diagram 84578	1814/992
1. Include part Lot 345 in Reserve 11307.	 Part Narrogin Lot 345 Reserve 11307 ("Parklands") 	2259/908
2. Amend purpose of Reserve 11307 to "Senior Citizens Centre" with vesting in the Town of Narrogin with power to lease for 21 years.		
Sale 118CA of Portion Reserve 35431.	Portion of Cockburn Sound Location 2536 (Winterfold Road/Mopsa Way, Coolbellup).	3127/974
Issue of an annually renewable lease for the purpose of "Extension of Caravan Park"	Kununurra lot 2221	1442/79
Sale under Section 29(2)	Kwinana Lot 347	2279/1993
Reservation for "Depot Site" with vest- ing in SECWA	Ravensthorpe Lot 434 Martin Street Ravensthorpe(Reserve 42516)	2478/992
Reservation for "Depot Site" with vest- ing in the Shire of Ravensthorpe	Ravensthorpe Lots 442-445 inclusive (Reserve 32440) Martin/Dance Streets Ravensthorpe	226/972

GEORGE CASH, Minister for Lands.

LA701

LAND ACT 1933 RESERVATION NOTICES

Made by His Excellency the Governor under section 29.

The Crown Lands described below have been set apart as public reserves.

DOLA File 2417/994.

Reserve No. 43205 comprising Geraldton Lot 3002 with an area of 168 square metres on Land Administration Diagram 91162 for the designated purpose of "Protection of Archaelogical Midden". Public Plan: BE43 (2) 15.19. Kempton Street.

Local Authority-City of Geraldton.

DOLA File 2072/993.

Reserve No. 43219 comprising Yilgarn Location 1579 with an area of 193.930 5 hectares on Land Administration Diagram 91692 for the designated purpose of "Conservation of Flora and Fauna". Public Plan: Corinthia (50). Bullfinch-Narla Road.

Local Authority-Shire of Yilgarn.

Reserve 43219 automatically vested in the National Parks and Nature Conservation Authority pursuant to section 7 of CALM Act 1984.

DOLA File 2612/994.

Reserve No. 43220 comprising Wellstead Lot 42 with an area of 4 032 square metres on Land Administration Diagram 91928 for the designated purpose of "Bushfire Brigade Site".

Public Plan: Wellstead Townsite.

Local Authority-Shire of Albany.

DOLA File 2536/992.

Reserve No. 43223 comprising Canning Location 3836 with an area of 4 185 square metres on Land Admnistration Diagram 91699 for the designated purpose of "Family and Child Health Centre". Public Plan: BG34 (2) 21.02. Tijuana Road.


Local Authority-City of Armadale.

file. -

DEPARTMENT OF CONSERVATION AND LAND MANAGEMENT

HEAD OFFICE

HACKETT DRIVE CRAWLEY WESTERN AUSTRALIA Phone (09) 442 0300 Telex AA94585 Facsimile (09) 386 1578 STATE OPERATIONS HEADQUARTERS 50 HAYMAN ROAD COMO WESTERN AUSTRALIA Phone (09) 334 0333 Facsimile (09) 334 0466



Please address all correspondence to Executive Director, P.O. Box 104, COMO W.A. 6152

Your Ref:

Our Ref: 023786F3102 Enquiries: C Marmion Phone: 3340206

> Shire Clerk Shire of Yilgarn P O Box 86 SOUTHERN CROSS WA 6426

_

٦

Dear Sir

PURCHASE OF PORTION OF YILGARN LOCATION 583

I wish to advise that the Department of Conservation and Land Management has recently purchased a 194 ha portion of Yilgarn Location 583, so that it can be set aside as an "A" class nature reserve.

The area was transferred to the Crown on 19 October 1994, and is now designated as Yilgarn Location 1579 (see attached survey diagram and locality plan). The area will be gazetted as a nature reserve in due course by the Department of Land Administration.

As you will be aware, the area that has been acquired became non-rateable upon transfer to the Crown. Could you please adjust your records accordingly, and in particular make any adjustment that may be necessary to the rates account for Yilgarn Location 583.

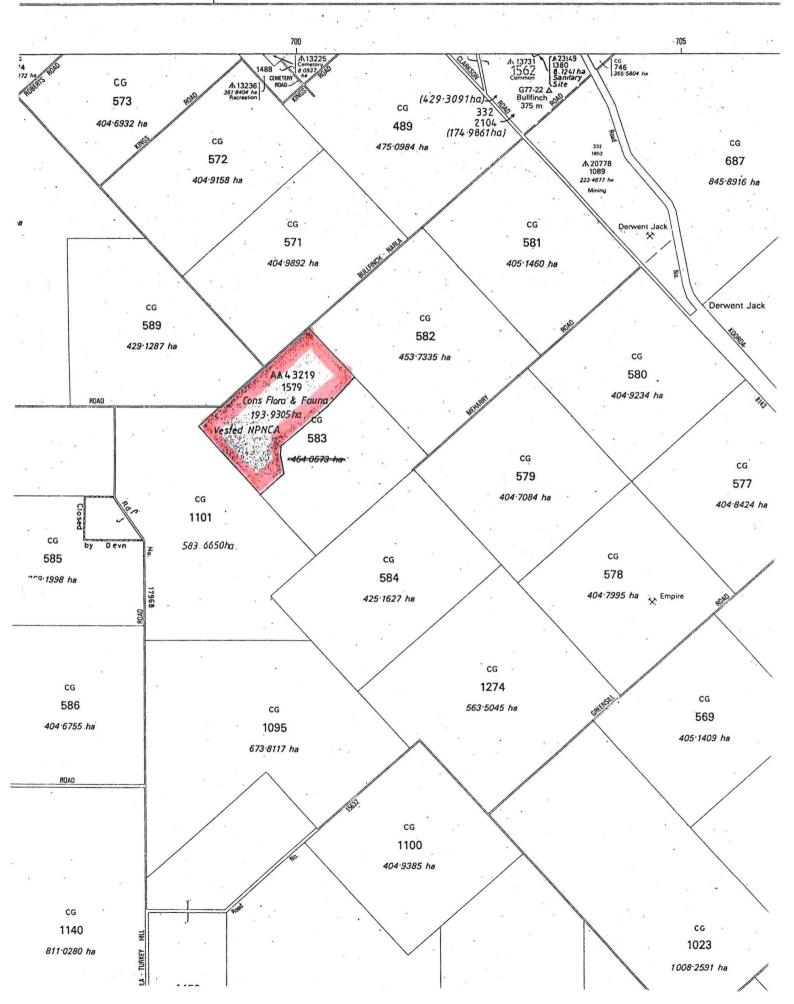
Yours faithfully

for Syd Shea Executive Director

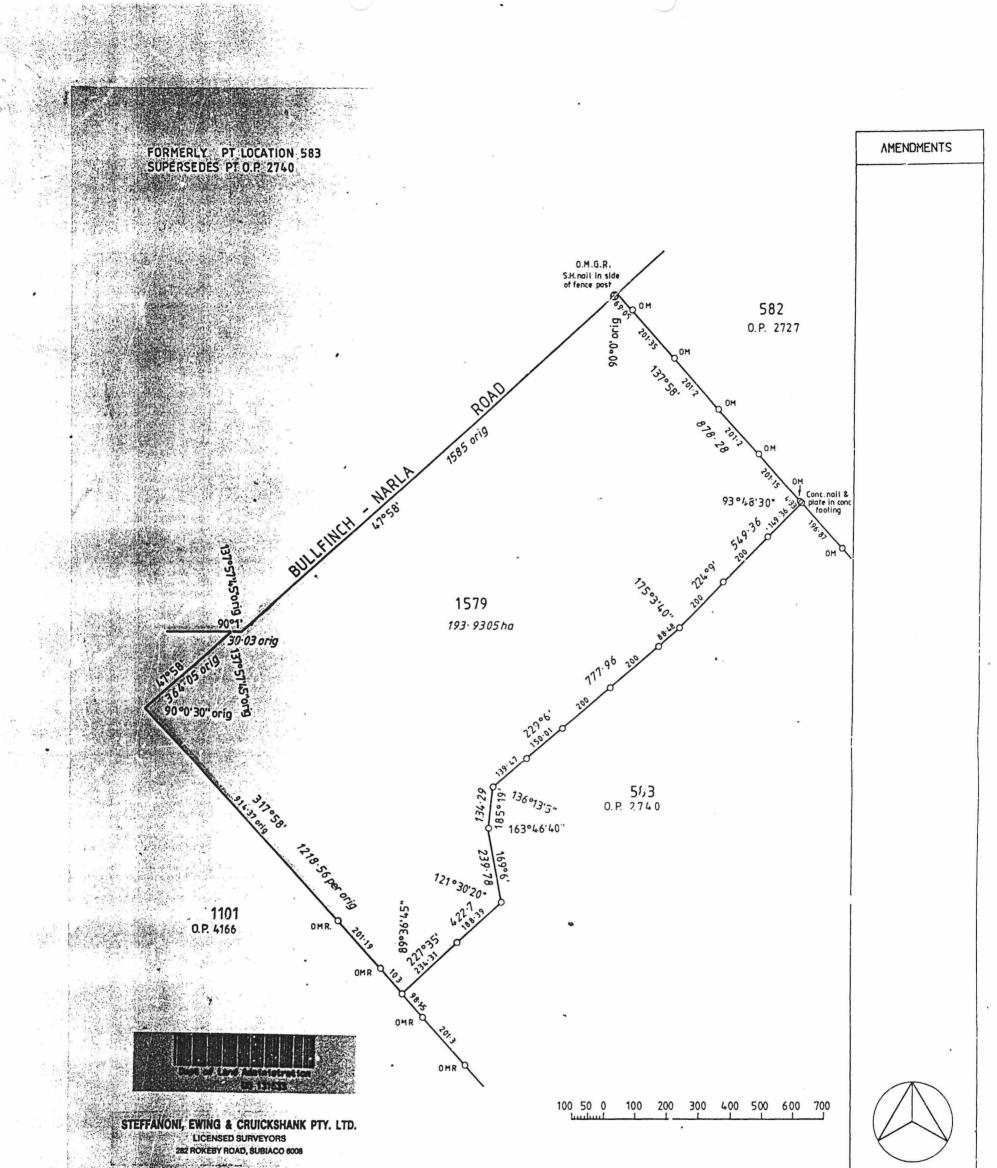
21 November, 1994

Part 23 ORINTHIA (2735-IV) ->1 WESTERN AUSTRALIA

Scale 1: 50000



05'



LAND DISTR	Τ	ON 1579	FILE No. 207	2/993
YILGARN		LOCATION		0-000- etres
SURVEYOR'S CERTIN T. Intrody carfify that this perforsed by as personally of personal supervision. Sind field check 1 in str- dices with the Liter Gendance of Surveyors) M. A. M. Str- the Strategy of Surveyors) M. Strategy of Surveyors) M. Strategy of Surveyors) M. Strategy of Surveyors) M. Strategy of Surveyors)	very ves r under pection scord- rveyors etions. Page 1-5 Public Plan Corinithia 1:50 900 Reference 555-700	Examined A.T. 4.7.94 In order for certification.	DIAGRAM CER Date Recorded on Public PL Registered On Key Plan DEPT. OF LAND	ADMINISTRATION
CP 33041/8/90 - 200	3			