RESERVE ACTION SHEET: CONSERVATION RESERVES

RESERVE No. 24581 **LOCAL GOVERNMENT:** City of Wanneroo

NAME: 'Lake Nowergup Nature Reserve'

PURPOSE: Conservation of Flora and Fauna

VESTING: Conservation and Parks Commission

ACTION: Amendment of Reserve to include Lot 500 on Deposited Plan 418770 in lieu of Lot 11607 on Deposited Plan 217933 and its area being reduced to 129.7932 hectares, accordingly. Excision of 2.4118 hectares.

Total Area: From 132.2050 hectares to 129.7932 hectares.

REASON FOR ACTION: Main Roads WA required land from 'Lake Nowergup Nature Reserve' in order to widen Wanneroo Road.

Date of amendment: 24/11/2020 **Customer advice**: Attached Maps: Attached Proposal Summary: Attached

Native Title: Extinguished

| 1 LAND UNIT LEADER | To note | N. And 13/7/22 |
|--|---|-------------------|
| | Send scan of RAS, customer advice, Reserve Enquiry Detail and maps to: | \$71 |
| | Lisa Wright (Kensington) DIGITAL COPY | ~~~~ |
| | District Manager DIGITAL COPY | |
| | Regional Manager DIGITAL COPY | |
| 2 LAND UNIT | Geoffrey Banks GIS Branch DIGITAL COPY | 0 |
| | Attach Landgate RDR to file | XH |
| | Strikethrough from District Proposals spreadsheets | SĂ |
| | Create Conservation Commission summary | SH |
| | TENIS amended | S71 |
| EXECUTIVE DIRECTOR, 3 PARKS AND VISITOR SERVICES | To note | |

Customer Advices for Reserve Actions 1/01/2021 - 31/01/2021

City of Wanneroo 1/01/2021 - 31/01/2021

| | | | | | | | | | | 1 | |
|-------------|--|---------------|--|--|--------------|-------------|------------------------------------|------------|-------------------------|---|---|
| Reserve No. | Land Description | DPLH File No. | Volume/Folio | Action | Document No. | Registered | Street Name | Area | Public Plans | | |
| 24581 | Lot 11607 on Deposited _ Plan 217933 | 04061-1899 | 3000-698 | Amendment of Reserve to include Lot 500 on Deposited Plan 418770 in lieu of Lot 11607 on Deposited Plan 217933 and its area being reduced to 129.7932 hectares, accordingly. | 0563384 | 24/11/2020 | Wanneroo Road, Nowergup | 129.7932 H | BG35 (10) 1.4 & 2.4 | | Commented [MH13]: Class A Reserve vested with CPC. |
| 24581 | Lot 11607 on Deposited Plan 217933 | 04061-1899 | 3000-698 | Manage Order No Unnumbered being the Order in Council Gazetted on 4 October 1963 | 0563382 | 24/11/2020 | Wanneroo Road, Nowergup | 132.205 Ha | BG35 (10) 1.4 & 2.4 | | |
| 27575 | Lot 10313 on Deposited Plan 219820 Lot 700 on Deposited Plan 405358 Lot 586 on Deposited Plan 69319 Lot 587 on Deposited Plan 69319 | 02103-1963 | 3136-393 3166-424 3162-188 3162-189 | Amendment of Reserve to include Lots 8002, 8003, 8004 and 8005 on Deposited Plan 419091 in lieu of Lots 10313 on Deposited Plan 219820 and Lot 700 on Deposited Plan 405358 and also to exclude Lots 586 and 587 on Deposited Plan 69319 and its area being reduced to 564.9940 hectares, accordingly. | 0563378 | _24/11/2020 | Mitchell Freeway, | 973.5838 H | • | | Commented [MH14]: Class A Neerabup National Park, vested with CPC. |
| 27575 | Lot 705 on Deposited Plan 405359 | 02103-1963 | 3166-427 | Amendment of Reserve to include Lot 8000 on Deposited Plan 412042 in lieu of Lot 705 on Deposited Plan 405359 and its area being decreased to 973.5741 hectares accordingly. | 0563370 | 24/11/2020 | Mitchell Freeway, Neerabup | 973.4828 H | a | | |
| 27575 | Lot 8000 on Deposited Plan 412042 | 02103-1963 | 3172-463 | Amendment of Reserve to include Lot 8001 on Deposited Plan 419090 in lieu of Lot 8000 on Deposited Plan 412042 and its area being reduced to 973.2820 hectares, accordingly. | 0563374 | 24/11/2020 | Mitchell Freeway, Neerabup | 973.197 Ha | | | |
| 34601 | Lot 9609 on Plan 10758 | 02312-1974 | 3155-356 | Reserve Cancellation | 0516947 | 07/10/2020 | Sovereign Park | 0 sqm | | | Commented [MH15]: Reserve vested with DPLH for |
| 48274 | Lot 568 on Deposited Plan 67750 | 50278-2005 | 3161-679 | Reserve Cancellation "Road Purposes" | 0563362 | 24/11/2020 | 3350 Mitchell Freeway, Nowergup | 16.2993 Ha | BG35 (02) 05.16 & 05.17 | | 'Government Requirements.' |
| 48274 | Lot 568 on Deposited Plan 67750 | 50278-2005 | 3161-679 | Revocation of Management Order No. J391140 | 0563361 | 24/11/2020 | 3350 Mitchell Freeway, Nowergup | 16.2993 Ha | BG35 (02) 05.16 & 05.17 | | |

Customer Advices - Created 01/02/2021

Reserve Details Report -24581

| Reserve | 24581 | Legal Area (ha) | 129.7932 | |
|-----------------------------------|---------|-----------------|----------------------------------|--|
| Name | N/A | Status | CURRENT | |
| Туре | N/A | Current Purpose | CONSERVATION OF FLORA AND FAUNA. | |
| File Number | 4061/99 | | | |
| Notes | N/A | | | |
| Additional Reserve Information | RESERVE | | 18770 & LOT 13990 ON DIA65558 | |

| Class | Responsible Agency | Date of Last Change |
|-------|---|---------------------|
| A | DEPARTMENT OF BIODIVERSITY, CONSERVATION AND ATTRACTIONS (SCLM) | 24/12/2020 |

| Management Order | Document Number | |
|--|-----------------|--|
| VEST CONSERVATION AND PARKS COMMISSION | O563387 | |

| Land Use |
|---------------------|
| FAUNA |
| PROTECTION OF FLORA |
| CONSERVATION |
| CONSERVATION |

| Local Government Authority | |
|----------------------------|--|
| CITY OF WANNEROO | |

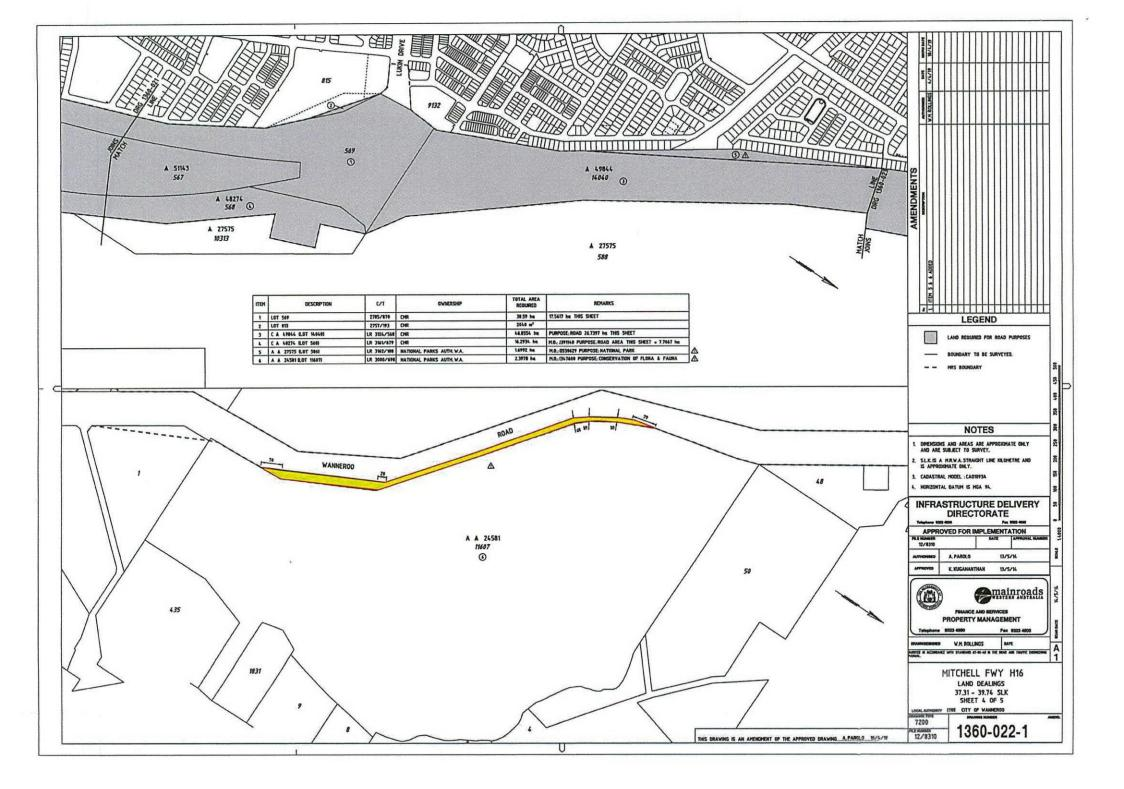
| CLT Number | Parcel Identifier | Street Address, Suburb | File Number | PIN | Area (m²) |
|---------------|--|--|------------------|----------|-----------|
| LR3122/64 | Lot 13990 On Diagram 65558 | No Street Address Information Available | 02533-1999-01RO. | 1226505 | 31740.33 |
| LR3172/473 | Lot 500 On Deposited Plan 418770 | 2500 Wanneroo Road, NOWERGUP 6032 | 04061-1899-01RO | 12425849 | 1267227 |

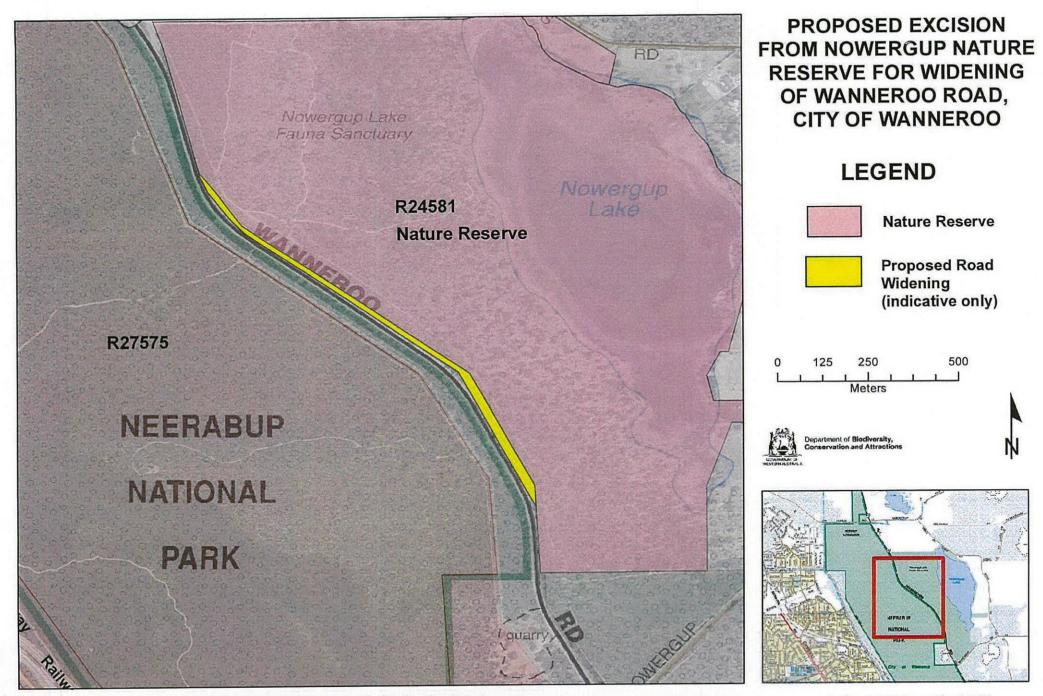
| Previous Certificates of Title | Status |
|--------------------------------|-----------|
| LR3045/38 | Cancelled |

| Document Number/Gazette Page | Date | Туре | Text |
|---------------------------------|------------|-----------------|----------|
| O563382 | 24/11/2020 | Vesting Revoked | REVOKED |
| O563384 | 24/11/2020 | Current Area | 129.7932 |

| Document Number/Gazette Page | Date | Туре | Text |
|---------------------------------|------------|-------------------------------|--|
| O563387 | 24/11/2020 | Current Vesting | VEST CONSERVATION AND PARKS COMMISSION |
| 1347600 | 08/01/2003 | Historical Area | 132.2050 HA |
| 1347600 | 08/01/2003 | Survey Number | DP217933 & DIA 65558 |
| N/A | 08/01/2003 | Location | SWAN LOC 11607, 13990 |
| 881 | 29/01/1993 | Current Purpose | CONSERVATION OF FLORA AND FAUNA. |
| 881 | 29/01/1993 | Historical Area | 129.1345 |
| 2768 | 13/09/1968 | Historical Area | 287.2.25.4 BY RD.3 |
| 2960 | 04/10/1963 | Historical Vesting | VEST NATIONAL PARKS BOARD OF W A W P L 21YRS |
| 2968 | 04/10/1963 | Boards | [No text] |
| 2602 | 02/11/1956 | Class | A |
| 2608 | 02/11/1956 | Original Gazettal and page | ORIGINAL GAZETTE |
| N/A | 02/11/1956 | Correspondence File Number | 4061/99 |
| N/A | 02/11/1956 | Historical Purposes | SANCTUARY FOR FAUNA |
| N/A | 02/11/1956 | Historical Vesting | VEST NATIONAL PARKS AUTHORITY OF W A ACT 19 - 1976 |
| N/A | 02/11/1956 | Original Area | 288.0.0 |
| N/A | 02/11/1956 | Previous Lot/Locations | SWAN LOC 6038 |
| N/A | 02/11/1956 | Public Plan | 28/80 A4, SWAN (10) 1.4 & 2.4 |
| N/A | 02/11/1956 | Street Name | [No text] |
| N/A | N/A | Metric Conversion | 116.4114,P111 |

date: May 16, 2022, 1:43:49 PM





The Dept. of Biodiversity, Conservation and Attractions does not guarantee that this map is without flaw of any kind and disclaims all liability for any errors, loss or other consequence which may arise from relying on any information depicted.

ed Produced by Parks and Wildlife Services

Produced at 8:17am, on May 8, 2019

| | | ister's office e Only) |
|-----------------|-----|---------------------------|
| Date/Time Sent: | | 16/20 |
| By Whom: | (| Tone O'Neil |
| Via: Email | MST | Courier Hand |
| | 1 | |

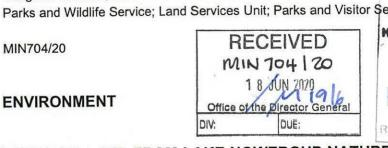
Department of Biodiversity, **Conservation and Attractions**

Vaughan Williams; Land Administration Officer; 9219 8773 Author: Office of Origin: Your Reference:

Our Reference:

MIN704/20

MINISTER FOR ENVIRONMENT



| | MLC |
|---|------------------|
| UN 2020 | |
| e general de la companya de la compa | |
| | UN 2020 /1103 |

JR 19/6

PROPOSED EXCISION OF LAND FROM LAKE NOWERGUP NATURE RESERVE FOR THE WIDENING OF WANNEROO ROAD, CITY OF WANNEROO 1. Exec. Dir. PVS

ISSUE

Proposed excision of land from Lake Nowergup Nature Reserve for the widening of Wanneroo Road, Nowergup.

BACKGROUND

Lake Nowergup Nature Reserve (class A Reserve No 24581) is located within the City of Wanneroo. The nature reserve was gazetted on 2 November 1956 and has an area of 132.205 hectares.

In April 2019, Main Roads WA (MRWA) requested the Department of Biodiversity, Conservation and Attractions (DBCA) to initiate the assessment and referral processes to excise parcels of land from both Neerabup National Park for the purpose of extending the Mitchell Freeway and the widening of Hester Avenue in Neerabup, and from Lake Nowergup Nature Reserve for the widening of Wanneroo Road.

DBCA sought and received your approval for the excision from Neerabup National Park in March 2020 (MIN389/20; Attachment 1). Your approval was not sought for the excision from Lake Nowergup Nature Reserve at that time as DBCA was commencing discussions with MRWA on a suitable mitigation package.

The area proposed to be excised from Lake Nowergup Nature Reserve is about 2.3978 hectares and is shown on MRWA's diagram at Attachment 2 (highlighted vellow) and DBCA's map at Attachment 3.

MRWA is working with DBCA's Swan Coastal District to develop a suitable mitigation package that will deal with expected effects on the conservation estate. This includes a proposal to construct a fauna underpass and re-vegetating all areas that are not essential to the safe function of Wanneroo Road.

MRWA has provided DBCA with an Environmental and Heritage Values report for the proposed land to be excised. DBCA's Swan Coastal District provided comment on MRWA's report and has no major concerns with the excision (Attachment 4).

The City of Wanneroo was consulted and has no objection to the proposal. Note, comment was requested on both the excision from Lake Nowergup Nature Reserve as well as Neerabup National Park (Mitchell Freeway), however only Mitchell Freeway was stated in the subject line of the City's response (Attachment 5). The Department of Mines, Industry Regulation and Safety was also consulted and had no objection to the proposal (Attachment 6).

The Conservation and Parks Commission provided its support to the proposal in May 2020 (Attachment 7).

CURRENT STATUS

Your consent to excise land for a road under s45(4) of the *Land Administration Act 1997* (LA Act) is requested. If you consent to this action, responsibility for finalising the proposed excision of land from the nature reserve will be completed by the Department of Planning, Lands and Heritage in accordance with s45(4) of the LA Act.

RECOMMENDATION

That you:

1. note this information; and

NOTED

 approve the excision of about 2.3978 hectares of land from Lake Nowergup Nature Reserve (class A Reserve No. 24581) for the widening of Wanneroo Road under s45(4) of the LA Act.

Mark Webb DIRECTOR GENERAL

8 June 2020

MINISTER FOR ENVIRONMENT

APPROVED D NOT APPROVED

Att

Date: 110/20